

A Willing Contribution
to
Flora Hellenica
Field records 2016



by Rita & Eckhard Willing
Compiled March 2017

Published by BGBM Press
Botanic Garden and Botanical Museum Berlin-Dahlem
Freie Universität Berlin

© 2018 Eckhard & Rita Willing

ISBN 978-3-946292-22-7

doi: <https://doi.org/10.3372/wfr2016>

Published online on 16 February 2018 by the Botanic Garden and Botanical Museum Berlin,
Freie Universität Berlin – www.bgbm.org

The Botanic Garden and Botanical Museum Berlin as publisher reserves the right not to be responsible for the topicality, correctness, completeness or quality of the information provided.

The information provided is based on material identified by the authors. The entire collections are preserved in the Herbarium of the Botanic Garden and Botanical Museum Berlin, where the determinations can be reassessed.

Citation:

Willing R. & Willing E. 2018: A Willing contribution to Flora hellenica. Field records 2016. – Berlin: Botanic Garden and Botanical Museum Berlin. doi: <https://doi.org/10.3372/wfr2016>

Address of the authors:

Rita and Eckhard Willing
Augustenhof 14
D-06842 Dessau-Roßlau
Germany
eisenwill@gmx.net
www.willing-botanik.de

Cover image: *Crambe hispanica*, Greece, S of Igoumenitsa, 18.04.2016, photograph by E. Willing.

1. Einführung

Schon seit mehreren Jahren haben wir uns vorgenommen, noch einmal in den zentralen Teil des Süd-Pindus zu fahren. Die hohen Gebirgslagen sind ja von skandinavischen Botanikern gut untersucht. Die Tallagen und die Hänge bis 1500 m Höhe zeigen aber zum Teil deutliche Bearbeitungslücken. Wir selbst haben den nördlichen Teil des Süd-Pindus von Kastanea aus, den östlichen Teil von Trikala und Karditsa aus, den südöstlichen Teil im Rahmen einer Tour von Karditsa nach Karpenisi, und den südlichen Teil von Krendi aus besucht, aber bei weitem nicht abschließend bearbeitet. Der zentrale Teil war in den vergangenen Jahren nur schlecht durch akzeptable Straßen erschlossen.

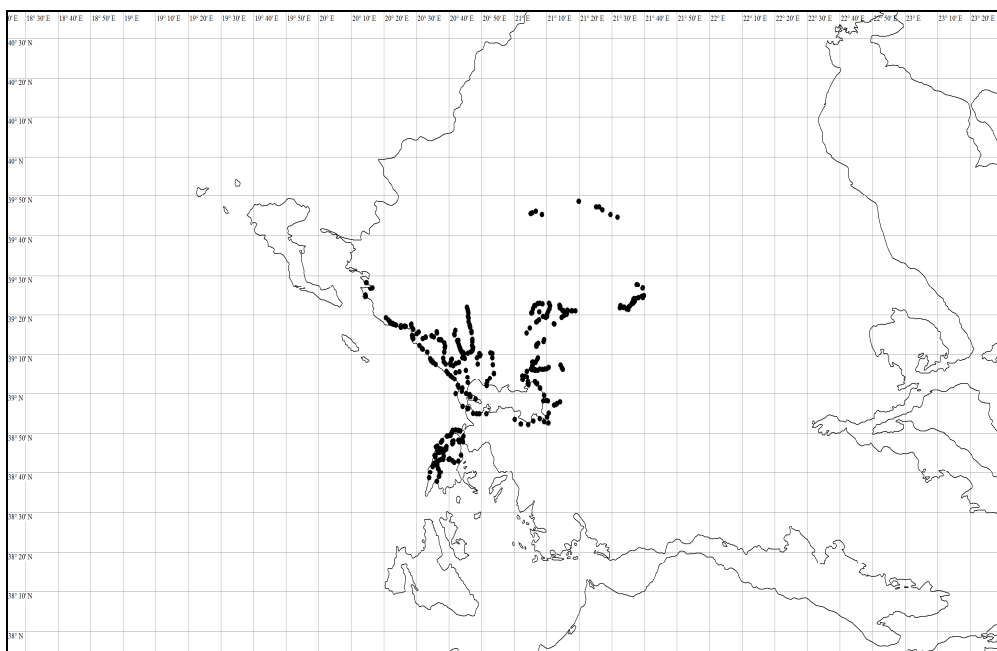
Im Jahr 2016 nun wollten wir uns von der Ionischen Küste aus die Hänge hinauf bis in die höheren Lagen vorarbeiten. Die ist uns nur unzureichend gelungen. Denn bei der Reisevorbereitung und im Gelände stellten wir fest, dass wir das Gebiet von Preveza, Arta und Lefkas zwar gut auf Orchideen untersucht, aber ansonsten nur im Herbst kartiert haben. Also haben wir etwas umgeplant und die küstennahen Regionen von Preveza und Arta und die Insel Lefkas ausführlicher besammelt, so dass für die höheren Lagen in Arta und Karditsa nur wenige Tage übrig blieben. Diese Planung erwies sich (zumindest) für uns als sehr erfolgreich, da die Blühbedingungen ausgesprochen gut waren. Die zentralen Gebiete des Süd-Pindus hoffen wir in den nächsten Jahren noch besuchen zu können.

Wir begannen die Reise am 18. April 2016 in Igoumenitsa, hielten uns bis zum 10. Mai 2016 in Preveza, Arta und Etolia-Akarnania nördlich und rings um den Golf von Amvrakia auf, waren vom 11.-17. Mai 2016 auf Lefkas und fuhren dann in ausgewählte Gebiete des Süd-Pindus in Arta, Trikala und Karditsa. Während der Rückreise von Pyli nach Igoumenitsa haben wir nur die Pflanzen gesammelt, die wir auch fotografiert haben.

Wie im vergangenen Jahr haben wir noch konsequenter Pflanzen fotografiert. Leider waren wir auch in diesem Jahr nicht immer konsequent genug, so dass für einige interessante Pflanzen keine Fotos vorliegen. Für alle fotografierten Arten gibt es vom Fundort Herbarbelege. Ausgewählte Bilder sind auf der Homepage www.willing-botanik.de einzusehen. Das gesamte Bildmaterial wird vielleicht/hoffentlich später in das Virtuelle Herbar Jacq eingefügt werden. Bei Bedarf, vor allem für wissenschaftliche Zwecke, sind wir natürlich bereit Originalbilder im jpg-Format oder komprimiert für Dokumente abzugeben.

Insgesamt haben wir 9.950 Pflanzen an 351 Fundstellen gesammelt und 785 eindeutig zuzuordnende Arten notiert.

Unsere Reiseroute und die bearbeiteten Fundstellen zeigt Fig.1:



Auch diese Sammelreise einschließlich der Aufarbeitung der gesammelten Pflanzen wurde ohne Unterstützung von uns selbst finanziert.

Im Jahresbericht 2014 schrieben wir: "Nicht gerade motivierend ist es dagegen, wenn in einer ausgesprochen hilfreichen Publikation des Botanischen Garten und Botanischen Museum Berlin-Dahlem nicht nur die Autoren des Herbarium Willing unzulänglich zitiert werden, sondern auch Botaniker unsere Belege als ihren eigenen Beitrag ausweisen. Im Privatleben nennt man das „sich mit fremden Federn schmücken“, in einer wissenschaftlichen Publikation ansonsten hoher Qualität müsste man ein solches Vorgehen deutlich anders nennen." Nach einem Jahr müssen wir feststellen, dass sich die Autoren des Textes in Vascular Plants of Greece, Kapitel Acknowledgements pg. 13 weder entschuldigt noch den Text korrigiert haben. Es stellt sich die Frage, ob dies mit guter wissenschaftlicher Praxis vereinbar ist. Leider haben sich Autoren und Herausgeber bis heute nicht geäußert. Das Supplement zu den Vascular Plants of Greece enthält immerhin eine sehr freundliche Erwähnung unseres Beitrages zur Flora Hellenica.

2. Fundorte

GR, Thesprotia, S Igoumenitsa Laubgebüsch, Krautfluren The 419 DJ 36.59.03.63 39°28'16"N / 20°14'3"E	18.04.2016 15 m	The 419	265.535 - 265.644
GR, Thesprotia, Platania Strand The 420 DJ 36.76.68.95 39°26'56"N / 20°16'33"E	18.04.2016 1 m	The 420	265.645 - 265.677
GR, Thesprotia, Platania Ruderalfluren, Kieshaufen The 421 DJ 36.76.63.19 39°26'41"N / 20°16'12"E	18.04.2016 5 m	The 421	265.678 - 265.699
GR, Thesprotia, Platania Felsanriss, Straßenrand, Krautfluren The 422 DJ 36.66.82.19 39°26'37"N / 20°15'56"E	18.04.2016 20 m	The 422	265.700 - 265.714
GR, Thesprotia, Syvota Felsanriss, Krautfluren The 423 DJ 36.43.62.22 39°24'57"N / 20°14'25"E	18.04.2016 55 m	The 423	265.715 - 265.753
GR, Thesprotia, Syvota Krautfluren, Ölbaumhain The 424 DJ 36.42.66.61 39°24'38"N / 20°14'27"E	18.04.2016 20 m	The 424	265.754 - 265.784

GR, Thesprotia, Ammoudia Sandige Krautfluren am Acheron Pre 162 DJ 54.53.39.80 39°14'36"N / 20°28'58"E	19.04.2016 2 m	Pre 162	265.785 - 265.839
GR, Thesprotia, Ammoudia Krautfluren am Acheron Pre 163 DJ 54.52.48.97 39°14'02"N / 20°29'03"E	19.04.2016 5 m	Pre 163	265.840 - 265.853



GR, Preveza, Ammoudia Sandstrand Pre 164 DJ 54.53.11.62 39°14'10"N / 20°28'49"E	19.04.2016 2 m	Pre 164	265. 854- 265.867
---	-------------------	---------	-------------------



GR, Preveza, N Ammoudia Sandige Krautfluren Pre 165 DJ 54.53.29.15 39°14'37"N / 20°28'51"E	19.04.2016 10 m	Pre 165	265.868 - 265.879
--	--------------------	---------	-------------------

GR, Preveza, N Ammoudia Felsanriss, Hartlaubgebüsch Pre 166 DJ 54.54.03.52 39°14'49"N / 20°28'44"E	19.04.2016 25 m	Pre 166	265.880 - 265.921
GR, Preveza, N Ammoudia Krautfluren, frühjahrsnass, Laubgebüsch, 175 m Pre 167 DJ 54.57.51.31 39°16'20"N / 20°29'04"E	19.04.2016	Pre 167	265.922 - 265.943
GR, Preveza, N Ammoudia Felswand, Hartlaubgebüsch, Krautfluren, 195 m Pre 168 DJ 54.57.17.71 39°16'39"N / 20°28'49"E	19.04.2016	Pre 168	265.944 - 265.964
GR, Preveza, O Parga Hartlaubgebüsch, Krautfluren Pre 169 DJ 54.49.76.52 39°17'41"N / 20°28'31"E	19.04.2016 151 m	Pre 169	265.965 - 265.991
GR, Preveza, O Parga Ruderalfluren, Schutthaufen, Q.coccifera-Geb., 176 m Pre 170 DJ 54.49.52.73 39°17'28"N / 20°28'23"E	19.04.2016	Pre 170	265.992 - 266.005
GR, Preveza, O Parga Ruderalfluren, Krautfluren am Ort Pre 171 DJ 54.28.25.63 39°17'05"N / 20°26'47"E	19.04.2016 195 m	Pre 171	266.006 - 266.023
GR, Preveza, OSO Parga Küstennahe Krautfluren, Ölbaumhain, 5 m Pre 172 DJ 54.18.73.23 39°16'58"N / 20°26'24"E	19.04.2016	Pre 172	266.024 - 266.029
GR, Preveza, O Parga Felsanriss, Straßenrand, Krautfluren, 60 m Pre 173 DJ 54.18.75.48 39°17'07"N / 20°26'25"E	19.04.2016	Pre 173	266.030 - 266.039



GR, Preveza, O Parga Ölbaumhain, Krautfluren Pre 174 DJ 54.08.00.57 39°17'16"N / 20°25'14"E	20.04.2016 70 m	Pre 174	266.040 - 266.079
---	--------------------	---------	-------------------

GR, Preveza, Parga Ölbaumhain, Krautfluren Pre 175 DJ 44.79.81.67 39°17'24"N / 20°23'45"E	20.04.2016 70 m	Pre 175	266.080 - 266.130
GR, Preveza, NW Parga Brunnen, nasser Straßengraben Pre 176 DJ 44.79.14.06 39°17'34"N / 20°23'11"E	20.04.2016 130 m	Pre 176	266.131 - 266.156
GR, Preveza, Anthousa Felskante, Hartlaubgebüsch Pre 177 DJ 44.69.49.43 39°17'49"N / 20°22'44"E	20.04.2016 182 m	Pre 177	266.157 - 266.175
GR, Preveza, NW Anthousa Q.coccifera-Gebüsch, Cistus-Phrygana, 260 m Pre 178 DJ 45.50.27.57 39°18'16"N / 20°21'54"E	20.04.2016 260 m	Pre 178	266.176 - 266.229
GR, Preveza, NW Anthousa Platanengrund Pre 179 DJ 45.50.16.82 39°18'11"N / 20°21'51"E	20.04.2016 274 m	Pre 179	266.230 - 266.243
GR, Preveza, Anthousa Krautfluren Pre 180 DJ 45.50.41.40 39°17'54"N / 20°22'02"E	20.04.2016 365 m	Pre 180	266.244 - 266.255
GR, Preveza, W Agia Fast bewuchslos Kalkhänge Pre 181 DJ 45.41.64.42 39°18'37"N / 20°21'28"E	20.04.2016 340 m	Pre 181	266.256 - 266.285
GR, Preveza, W Agia Felswand, Kalk, Straßengraben Pre 182 DJ 45.32.54.46 39°19'11"N / 20°20'42"E	20.04.2016 335 m	Pre 182	266.286 - 266.301



GR, Preveza, ONO Ammoudia Felswand, Straßenrand, Laubgebüsch, 7 m Pre 183 DJ 54.75.88.55 39°15'14"N / 20°30'09"E	21.04.2016	Pre 183	266.302 - 266.340
--	------------	---------	-------------------

GR, Preveza, OSO Ammoudia 21.04.2016 Straßenrand, Krautfluren, Kiefernwald, 20 m Pre 184 DJ 54.92.77.35 39°13'59"N / 20°32'00"E	Pre 184	266.341 - 266.364
GR, Preveza, NO Loutsa 21.04.2016 Ackerrand, Straßenrand, Wassergraben, 15 m Pre 185 DJ 64.13.04.27 39°14'22"N / 20°32'54"E	Pre 185	266.365 - 266.404
GR, Preveza, Kastri 21.04.2016 Krautfluren, Platanen im Ort 20 m Pre 186 DJ 64.34.60.27 39°14'42"N / 20°34'42"E	Pre 186	266.405 - 266.421
GR, Preveza, NW Kanallaki 21.04.2016 Straßenrand, Krautfluren, Sumpfwiese, 5 m Pre 187 DJ 64.43.55.52 39°14'25"N / 20°35'21"E	Pre 187	266.422 - 266.440
GR, Preveza, NO Kanallaki 21.04.2016 Felswand, Krautfluren 65 m Pre 188 DJ 64.62.73.95 39°13'47"N / 20°36'54"E	Pre 188	266.441 - 266.475
GR, Preveza, NO Kanallaki 21.04.2016 Straßengraben, Krautfluren 45 m Pre 189 DJ 64.65.03.33 39°15'24"N / 20°36'22"E	Pre 189	266.476 - 266.516
GR, Preveza, NO Kanallaki 21.04.2016 Kiefernwald, Krautfluren 45 m Pre 190 DJ 64.55.99.09 39°15'45"N / 20°36'17"E	Pre 190	266.517 - 266.553
GR, Preveza, NW Loutsa 22.04.2016 Kiefernwald, Krautfluren 120 m Pre 191 DJ 53.89.25.25 39°12'14"N / 20°30'58"E	Pre 191	266.554 - 266.630
GR, Preveza, SO Loutsa 22.04.2016 Kiefernwald, Hartlaubgebüsch 30 m Pre 192 DJ 53.98.41.01 39°11'29"N / 20°31'47"E	Pre 192	266.631 - 266.655
GR, Preveza, W Loutsa 22.04.2016 Sandstrand, strandnahe Krautfluren 2 m Pre 193 DJ 53.97.68.52 39°11'19"N / 20°31'58"E	Pre 193	266.656 - 266.673
GR, Preveza, SO Loutsa 22.04.2016 Kiesige Krautfluren 120 m Pre 194 DJ 63.16.64.78 39°10'36"N / 20°33'22"E	Pre 194	266.674 - 266.715



GR, Preveza, S Vrachos	22.04.2016	Pre 195	266.716 - 266.733
Sandstrand	2 m		
Pre 195 DJ 63.23.93.47	39°08'55"N / 20°34'16"E		



GR, Preveza, SO Vrachos	22.04.2016	Pre 196	266.734 - 266.760
Kiefernwald, frühjahrsnasse Krautfluren, 50 m			
Pre 196 DJ 63.32.35.27	39°08'29"N / 20°34'52"E		
GR, Preveza, N Riza	22.04.2016	Pre 197	266.761 - 266.779
Ölbaumhain	44 m		
Pre 197 DJ 63.50.38.31	39°07'32"N / 20°35'56"E		
GR, Preveza, N Riza	22.04.2016	Pre 198	266.780 - 266.799
Platanen, Krautfluren	10 m		
Pre 198 DJ 63.41.36.95	39°08'00"N / 20°35'17"E		
GR, Preveza, W Riza	22.04.2016	Pre 199	266.800 - 266.812
Kiesstrand, strandnahe Krautfluren	2 m		
Pre 199 DJ 63.31.99.22	39°08'08"N / 20°34'57"E		



GR, Preveza, Ammoudia	23.04.2016	Pre 200	266.813 - 266.820
Sumpfwiesen im Ort	2 m		
Pre 200 DJ 54.53.47.46	39°14'30"N / 20°29'01"E		



GR, Preveza, SO Kanallaki	23.04.2016	Pre 201	266.821 - 266.839
Felswand, Krautfluren	105 m		
Pre 201 DJ 64.72.42.63	39°13'43"N / 20°37'22"E		
GR, Preveza, SO Kanallaki	23.04.2016	Pre 202	266.840 - 266.865
Felswand, Krautfluren	150 m		
Pre 202 DJ 64.72.31.86	39°13'41"N / 20°37'40"E		
GR, Preveza, SO Kanallaki	23.04.2016	Pre 203	266.866 - 266.879
Ölbaumhain	335 m		
Pre 203 DJ 64.90.18.92	39°12'58"N / 20°38'35"E		

GR, Preveza, SO Skepasti Alter Steinbruch, Laubgebüsch, Felshang, 290 m Pre 204 DJ 63.99.62.09 39°12'08"N / 20°38'52"E	23.04.2016	Pre 204	266.880 - 266.950
GR, Preveza, SO Skepasti Phlomis-Rubus-Gebüsch Pre 205 DJ 63.98.45.36 39°11'44"N / 20°38'45"E	23.04.2016 205 m	Pre 205	266.951 - 266.977
GR, Preveza, SO Skepasti Hangwiesen, Platanen, Q.coccifera-Geb., 170 m Pre 206 DJ 63.96.15.94 39°10'39"N / 20°38'36"E	23.04.2016	Pre 206	266.978 - 267.006
GR, Preveza, N Myrsini Hartlaubgebüsch, Laubgebüsch Pre 207 DJ 63.83.76.24 39°09'05"N / 20°38'17"E	23.04.2016 145 m	Pre 207	267.007 - 267.034



GR, Preveza, O Myrsini Frühjahrsnasse Hangwiese, Hartlaubgebüsch, 65 m Pre 208 DJ 63.82.90.25 39°08'13"N / 20°38'25"E	23.04.2016	Pre 208	267.035 - 267.055
GR, Preveza, SO Myrsini Phlomis-Fluren, Ruderalfluren Pre 209 DJ 63.90.79.26 39°07'38"N / 20°38'59"E	23.04.2016 70 m	Pre 209	267.056 - 267.071
GR, Preveza, NW Preveza, Sumpfwiese, Sandstrand Pre 210 DJ 72.24.83.88 39°04'05"N / 20°41'11"E	24.04.2016 2 m	Pre 210	267.072 - 267.125



GR, Preveza, NW Preveza, Cistus-Phrygana, Krautfluren Pre 211 DJ 72.24.66.71 39°04'12"N / 20°41'02"E	24.04.2016 2 m	Pre 211	267.126 - 267.153
GR, Preveza, SO Kastrosikia Ackerrand, Krautfluren, sumpfig Pre 212 DJ 72.15.96.01 39°04'44"N / 20°40'30"E	24.04.2016 5 m	Pre 212	267.154 - 267.173
GR, Preveza, SO Kastrosikia Sandstrand, Krautfluren Pre 213 DJ 72.06.85.31 39°05'14"N / 20°39'46"E	24.04.2016 2 m	Pre 213	267.174 - 267.190



GR, Preveza, SO Kastrosikia Laubgebüsch, Krautfluren Pre 214 DJ 72.07.16.10 39°05'49"N / 20°39'15"E	24.04.2016 11 m	Pre 214	267.191 - 267.219
GR, Preveza, Archangelo Sandhang Pre 215 DJ 72.46.19.64 39°05'28"N / 20°42'04"E	24.04.2016 20 m	Pre 215	267.220 - 267.228

GR, Preveza, SW Zalongo Ginster, Platanen, Laubgebüsch 192 m Pre 216 DJ 73.10.86.96 39°07'28"N / 20°40'29"E	24.04.2016 Pre 216	267.229 - 267.257
GR, Preveza, N Nea Sinopi Sumpfwiese, Krautfluren, Straßenrand, 10 m Pre 217 DJ 72.57.84.31 39°05'44"N / 20°43'14"E	24.04.2016 Pre 217	267.258 - 267.304
GR, Preveza, O Nea Sinopi Laubgebüsch, Krautfluren, Straßenrand, 5 m Pre 218 DJ 72.88.70.21 39°06'03"N / 20°45'13"E	24.04.2016 Pre 218	267.305 - 267.325
GR, Preveza, Kanalli Straßenböschung, Laubgebüsch 20 m Pre 219 DJ 72.33.78.11 39°03'46"N / 20°41'46"E	25.04.2016 Pre 219	267.326 - 267.353
GR, Preveza, N Preveza, Sandstrand, Krautfluren, Straßenrand, 2 m Pre 220 DJ 72.50.17.52 39°02'06"N / 20°42'46"E	25.04.2016 Pre 220	267.354 - 267.413
GR, Preveza, N Preveza, Eukalyptus-Wald, feuchte Krautfluren, 10 m Pre 221 DJ 71.59.47.93 39°01'34"N / 20°43'00"E	25.04.2016 Pre 221	267.414 - 267.447
GR, Preveza, Nikopolis Nasse Krautfluren in Stadion 15 m Pre 222 DJ 71.79.14.71 39°01'24"N / 20°44'10"E	25.04.2016 Pre 222	267.448 - 267.466



GR, Preveza, Nikopolis Laub-Nadel-Gebüsch, Krautfluren 20 m Pre 223 DJ 72.92.50.71 39°02'49"N / 20°45'50"E	25.04.2016 Pre 223	267.467 - 267.499
GR, Preveza, NO Nikopolis Ölbaumhain, Sumpfwiese, Krautfluren, 20 m Pre 224 DJ 72.94.46.60 39°04'13"N / 20°45'45"E	25.04.2016 Pre 224	267.500 - 267.523

GR, Preveza, SW Nikopolis Krautfluren Pre 225 DJ 71.67.89.66 39°00'37"N / 20°43'57"E	25.04.2016 10 m	Pre 225	267.524 - 267.531
GR, Preveza, N Preveza, Ackerrand, Sumpfwiese Pre 226 DJ 71.86.88.13 39°00'00"N / 20°45'19"E	25.04.2016 45 m	Pre 226	267.532 - 267.546
GR, Preveza, NO Preveza, Krautfluren am Ufer Pre 227 DJ 81.06.11.39 38°59'40"N / 20°46'14"E	25.04.2016 1 m	Pre 227	267.547 - 267.560
GR, Preveza, NO Preveza, Sandige Krautfluren am Ufer Pre 228 DJ 81.06.33.25 38°59'45"N / 20°46'22"E	25.04.2016 1 m	Pre 228	267.561 - 267.571
GR, Preveza, NO Preveza, Acker, Ölbaumhain Pre 229 DJ 81.05.65.30 38°59'17"N / 20°46'35"E	25.04.2016 44 m	Pre 229	267.572 - 267.587



GR, Preveza, NO Preveza, Eichenwald am Ufer Pre 230 DJ 81.24.93.67 38°58'41"N / 20°48'11"E	25.04.2016 5 m	Pre 230	267.588 - 267.592
GR, Preveza, SW Kassopi Felsige Phlomisfluren, Öl bäume Pre 231 DJ 73.11.73.76 39°07'51"N / 20°40'24"E	26.04.2016 270 m	Pre 231	267.593 - 267.650



GR, Preveza, Kassopi Kiefernwald Pre 232 DJ 73.22.28.76	26.04.2016 515 m 39°08'40"N / 20°40'44"E	Pre 232	267.651 - 267.693
GR, Preveza, Kassopi Kiefernwald Pre 233 DJ 73.23.21.81	26.04.2016 560 m 39°08'48"N / 20°40'45"E	Pre 233	267.694 - 267.697
GR, Preveza, Zalongo Felsfluren Pre 234 DJ 73.23.52.00	26.04.2016 580 m 39°08'51"N / 20°40'54"E	Pre 234	267.698 - 267.717
GR, Preveza, WSW Louros Straßenrand, Kies, Lehm Pre 235 DJ 73.30.12.25	26.04.2016 80 m 39°07'15"N / 20°41'20"E	Pre 235	267.718 - 267.751
GR, Preveza, W Louros Phlomis-Flur, stark beweidet Pre 236 DJ 73.41.33.01	26.04.2016 70 m 39°07'50"N / 20°42'10"E	Pre 236	267.752 - 267.757
GR, Preveza, W Louros Phlomis-Flur, stark beweidet, Straßenrand, 45 m Pre 237 DJ 73.51.66.64	26.04.2016 45 m 39°08'01"N / 20°43'06"E	Pre 237	267.758 - 267.791
GR, Preveza, Oropos Krautfluren, Wassergraben im Ort Pre 238 DJ 73.73.17.48	26.04.2016 45 m 39°09'10"N / 20°44'07"E	Pre 238	267.792 - 267.801
GR, Preveza, SW Louros Krautfluren zw. Ölbäumen Pre 239 DJ 73.83.25.15	26.04.2016 12 m 39°09'03"N / 20°44'52"E	Pre 239	267.802 - 267.813
GR, Preveza, SW Louros Ölbaumhain Pre 240 DJ 73.75.36.26	26.04.2016 18 m 39°10'11"N / 20°44'36"E	Pre 240	267.814 - 267.844

GR, Preveza, W Louros Phlomis-Flur Pre 241 DJ 73.76.52.84 39°10'29"N / 20°44'25"E	26.04.2016 65 m	Pre 241	267.845 - 267.859
GR, Preveza, S Preveza, Küstensumpfwiese, Krautfluren, Straßenrand, 5 m Eto 945 DJ 70.99.68.98 38°56'15"N / 20°45'56"E	27.04.2016	Eto 945	267.969 - 268.013
GR, Preveza, S Preveza, Sandstrand, Krautfluren Eto 946 DJ 70.99.38.36 38°56'14"N / 20°45'41"E	27.04.2016 2 m	Eto 946	268.014 - 268.033
GR, Preveza, SSO Preveza, Straßenbaukies, Krautfluren Eto 947 DJ 80.17.86.94 38°55'03"N / 20°47'28"E	27.04.2016 10 m	Eto 947	268.034 - 268.062
GR, Preveza, SSO Preveza, Straßenbaukies, Krautfluren Eto 948 DJ 80.37.44.14 38°54'56"N / 20°48'31"E	27.04.2016 8 m	Eto 948	268.063 - 268.079
GR, Preveza, WSW Vonitsa Straßenbaukies, Krautfluren Eto 949 DJ 80.47.64.25 38°54'57"N / 20°49'21"E	27.04.2016 25 m	Eto 949	268.080 - 268.099



GR, Preveza, WSW Vonitsa Ölbaumhain, Felsanriss, Krautfluren 10 m Eto 950 DJ 80.77.75.61 38°54'59"N / 20°51'31"E	27.04.2016	Eto 950	268.100 - 268.123
GR, Preveza, N Mytikas Krautfluren an Steilküste, ruderalig 10 m Pre 242 DJ 71.46.18.61 39°00'01"N / 20°42'06"E	27.04.2016	Pre 242	267.860 - 267.931



GR, Preveza, SW Preveza, Sandige Krautfluren Pre 243 DJ 71.70.28.47	27.04.2016 5 m 38°56'47"N / 20°44'14"E	Pre 243	267.932 - 267.968
---	--	---------	-------------------



GR, Preveza, NNW Louros Laubwald, Straßenrand Pre 250 DJ 73.66.77.33	28.04.2016 85 m 39°10'46"N / 20°43'50"E	Pre 250	268.124- 268.187
GR, Preveza, NNW Louros Phlomis-Fluren, Krautfluren Pre 251 DJ 73.67.45.05	28.04.2016 90 m 39°11'12"N / 20°43'36"E	Pre 251	268.188 - 268.219
GR, Preveza, NNW Louros Steiniger Straßengraben, Ölbäume Pre 252 DJ 73.68.05,59	28.04.2016 95 m 39°11'46"N / 20°43'21"E	Pre 252	268.220 - 268.240
GR, Preveza, NNW Louros Nasse Hangwiese, Laubgebüsch, Ölbaumhain, Pre 253 DJ 73.59.68.71	28.04.2016 110 m 39°12'26"N / 20°43'05"E	Pre 253	268.241 - 268.254

GR, Preveza, SSO Vrysoula 28.04.2016 Laubgebüsch, Krautfluren, Straßenrand, 145 m Pre 254 DJ 74.51.22.21 39°13'11"N / 20°42'46"E	Pre 254	268.255 - 268.290
GR, Preveza, SSO Vrysoula 28.04.2016 Laubwald, Wassergraben, Ölbäume 205 m Pre 255 DJ 74.51.38.49 39°13'33"N / 20°42'51"E	Pre 255	268.291 - 268.319
GR, Preveza, Vrysoula 28.04.2016 Straßengraben, Laubgebüsch, Ölbäume, 140 m Pre 256 DJ 74.41.98.27 39°13'33"N / 20°42'34"E	Pre 256	268.320 - 268.335
GR, Preveza, S Vrysoula 28.04.2016 Ölbaumhain, felsiges Laubgebüsch 215 m Pre 257 DJ 74.34.73.65 39°14'53"N / 20°41'45"E	Pre 257	268.336 - 268.352
GR, Preveza, S Vrysoula 28.04.2016 Kiesige Straßenböschung, Krautfluren, 280 m Pre 258 DJ 74.34.68.62 39°15'08"N / 20°41'41"E	Pre 258	268.353 - 268.374
GR, Preveza, Vrysoula 28.04.2016 Q.coccifera-Gebüsch, nasse Rinne 445 m Pre 259 DJ 74.46.05.54 39°16'04"N / 20°41'57"E	Pre 259	268.375 - 268.407
GR, Preveza, O Louros 29.04.2016 Krautfluren, Ruderalfluren, Straßenrand, 10 m Pre 260 DJ 83.06.86.63 39°10'41"N / 20°46'44"E	Pre 260	268.408 - 268.461
GR, Preveza, ONO Louros 29.04.2016 Felshang, Laubgebüsch, Phlomis 10 m Pre 261 DJ 83.16.38.74 39°10'50"N / 20°47'03"E	Pre 261	268.462 - 268.499



GR, Preveza, S Thesprotiko 29.04.2016 Felshang, Laubgebüsch 12 m Pre 262 DJ 83.17.72.09 39°11'04"N / 20°47'17"E	Pre 262	268.500 - 268.522
---	---------	-------------------

GR, Preveza, S Thesprotiko Felshang, Laubgebüsch Pre 263 DJ 83.18.81.00 39°11'31"N / 20°47'21"E	29.04.2016 15 m	Pre 263	268.523 - 268.556
GR, Preveza, S Thesprotiko Felshang, Laubgebüsch, Straßenkies, 15 m Pre 264 DJ 83.18.95.55 39°11'45"N / 20°47'27"E	29.04.2016 15 m	Pre 264	268.557 - 268.572
GR, Preveza, S Thesprotiko Sandgrube, Sandhügel Pre 265 DJ 83.19.45.36 39°12'18"N / 20°47'05"E	29.04.2016 20 m	Pre 265	268.573 - 268.583
GR, Preveza, SO Stefani Felsanriss, Straßenrand Pre 266 DJ 83.45.78.20 39°10'16"N / 20°49'23"E	29.04.2016 10 m	Pre 266	268.584 - 268.601
GR, Preveza, SO Stefani Uferflora Pre 267 DJ 83.55.11.36 39°09'56"N / 20°49'40"E	29.04.2016 1 m	Pre 267	268.602 - 268.623



GR, Preveza, Petra Sumpfwiesen Pre 268 DJ 83.44.98.71 39°09'44"N / 20°49'33"E	29.04.2016 1 m	Pre 268	268.624 - 268.640
GR, Preveza, S Petra Krautiger Ackerrand Pre 269 DJ 83.33.68.03 39°09'12"N / 20°48'37"E	29.04.2016 1 m	Pre 269	268.641 - 268.656
GR, Preveza, Strongyli Krautfluren, Tamarix, Rubus, Schilf Pre 270 DJ 83.30.99.48 39°07'40"N / 20°48'51"E	29.04.2016 1 m	Pre 270	268.657 - 268.665
GR, Preveza, S Thesprotiko Felsige Phlomis-Flur Pre 271 DJ 84.11.53.90 39°13'14"N / 20°47'12"E	30.04.2016 25 m	Pre 271	268.666 - 268.736

GR, Preveza, S Thesprotiko 30.04.2016 Krautfluren, Kiesfläche, Platanen 40 m Pre 272 DJ 84.12.64.31 39°13'50"N / 20°47'14"E	Pre 272	268.737 - 268.767
GR, Preveza, Thesprotiko 30.04.2016 Mauerflora im Ort, Krautfluren 50 m Pre 273 DJ 84.15.14.93 39°15'28"N / 20°46'55"E	Pre 273	268.768 - 268.786
GR, Preveza, N Thesprotiko 30.04.2016 Q.coccifera-Gebüsch, Straßenrand 52 m Pre 274 DJ 84.16.20.41 39°15'47"N / 20°46'57"E	Pre 274	268.787 - 268.803
GR, Preveza, N Thesprotiko 30.04.2016 Felsige Krautfluren, Phlomis, Paliurus 105 m Pre 275 DJ 84.07.69.26 39°16'50"N / 20°46'31"E	Pre 275	268.804 - 268.826
GR, Preveza, N Thesprotiko 30.04.2016 Laubgebüsch 140 m Pre 276 DJ 84.08.47.87 39°17'17"N / 20°46'21"E	Pre 276	268.827 - 268.835
GR, Preveza, Platania 1.05.2016 Mauerflora, Laubgebüsch, Straßenrand, 185 m Pre 277 DJ 75.90.94.67 39°18'12"N / 20°46'03"E	Pre 277	268.836 - 268.899
GR, Preveza, SO Nikolitsa 1.05.2016 Felsiger Cistus-Hang, Platanen 260 m Pre 278 DJ 75.92.91.16 39°19'07"N / 20°46'01"E	Pre 278	268.900 - 268.924



GR, Preveza, S Assos Felsige Phlomis-Flur, Straßenrand, Krautfluren, 320 m Pre 279 DJ 75.92.79.61 39°19'31"N / 20°45'54"E	1.05.2016	Pre 279	268.925 - 268.951
GR, Preveza, S Assos Felsige Phlomis-Flur, Straßenrand, Krautfluren, 375 m Pre 280 DJ 75.94.85.26 39°20'25"N / 20°45'57"E	1.05.2016	Pre 280	268.952 - 268.967
GR, Preveza, Assos Phlomis-Flur, Laubgebüsch, Quercus, 445 m Pre 281 DJ 75.95.75.50 39°20'55"N / 20°45'53"E	1.05.2016	Pre 281	268.968 - 269.035
GR, Preveza, N Assos Q.coccifera-Geb., Krautfluren, Straßenrand, 430 m Pre 282 DJ 75.96.54.15 39°21'26"N / 20°45'44"E	1.05.2016	Pre 282	269.036 - 269.076



GR, Preveza, N Assos Spartium-Hang, Ölbaumhain Pre 283 DJ 75.97.22.50 39°21'50"N / 20°45'33"E	1.05.2016 495 m	Pre 283	269.077 - 269.091
GR, Arta, W Arta, Krautfluren, ruderalig, Wassergraben Art 187 DJ 93.03.48.46 39°09'14"N / 20°53'21"E	2.05.2016 5 m	Art 187	269.183 – 269.203
GR, Arta, SW Arta, Krautfluren, Ruderalfluren Art 188 DJ 93.00.65.16 39°07'27"N / 20°53'29"E	2.05.2016 5 m	Art 188	269.204 – 269.217
GR, Arta, N Koronisia Wassergraben, Straßenrand, Krautfluren, 5 m Art 189 DJ 92.16.05.73 39°05'16"N / 20°53'48"E	2.05.2016	Art 189	269.218 – 269.258
GR, Arta, N Koronisia Ackerrand, Kiesfläche Art 190 DJ 82.94.31.07 39°03'59"N / 20°52'35"E	2.05.2016 5 m	Art 190	269.259 – 269.269
GR, Arta, N Koronisia Salzwiesen Art 191 DJ 82.82.28.60 39°03'15"N / 20°51'51"E	2.05.2016 1 m	Art 191	269.270 – 269.289



GR, Arta, NW Koronisia Ufernahe Krautfluren Art 192 DJ 82.71.84.82	2.05.2016 1 m 39°02'30"N / 20°51'36"E	Art 192	269.290 – 269.315
GR, Arta, NW Koronisia Hartlaubgebüsch, Phlomis-Flur Art 193 DJ 82.70.94.28	2.05.2016 2 m 39°02'00"N / 20°51'37"E	Art 193	269.316 – 269.342
GR, Preveza, Louros Krautige Böschung im Ort Pre 284 DJ 73.96.50.64	2.05.2016 6 m 39°10'24"N / 20°45'48"E	Pre 284	269.092 - 269.105
GR, Preveza, NW Arta, Laubgebüsch, Straßenrand Pre 285 DJ 83.96.51.41	2.05.2016 8 m 39°10'27"N / 20°52'44"E	Pre 285	269.106 - 269.150
GR, Preveza, W Arta, Straßengraben, frühjahrsnasse Krautflur, 5 m Pre 286 DJ 93.05.48.23	2.05.2016 5 m 39°10'18"N / 20°53'21"E	Pre 286	269.151 - 269.182
GR, Etolia-Akarnania, Menidi Krautfluren im Hafen, Ufergebüsch 1 m Eto 896 EJ 12.01.22.50	3.05.2016 1 m 39°02'33"N / 21°07'06"E	Eto 896	269.343 - 269.383
GR, Etolia-Akarnania, NW Menidi Laubgebüsch, Krautfluren an Küste 1 m Eto 897 EJ 02.91.77.01	3.05.2016 1 m 39°02'40"N / 21°06'43"E	Eto 897	269.384 - 269.396
GR, Etolia-Akarnania, N Menidi Laubgebüsch, Kiesfläche Eto 898 EJ 02.92.24.97	3.05.2016 35 m 39°03'04"N / 21°06'26"E	Eto 898	269.397 - 269.417
GR, Etolia-Akarnania, Komboti Felsanriss, Ölbäume, Q.coccifera-Geb., 65 m Eto 899 EJ 02.78.45.07	03.05.2016 65 m 39°06'22"N / 21°05'08"E	Eto 899	269.418 - 269.492
GR, Etolia-Akarnania, Komboti Felsanriss, Ölbäume, Q.coccifera-Geb., 80 m Eto 900 EJ 02.78.93.72	3.05.2016 80 m 39°06'14"N / 21°05'32"E	Eto 900	269.493 - 269.528



GR, Etolia-Akarnania, SO Komboti 3.05.2016 Kies-Sandfläche, Baugrundstück 85 m Eto 901 EJ 02.88.64.97 39°06'19"N / 21°06'01"E	Eto 901	269.529 - 269.558
GR, Etolia-Akarnania, O Komboti 3.05.2016 Felsanriss, Cistus-Hang 125 m Eto 902 EJ 0298.32.77 39°06'11"N / 21°06'30"E	Eto 902	269.559 - 269.579
GR, Etolia-Akarnania, O Komboti 3.05.2016 Ölbaumhain 190 m Eto 903 EJ 02.97.29.57 39°06'03"N / 21°06'25"E	Eto 903	269.580 - 269.599



GR, Etolia-Akarnania, W Floriada 4.05.2016 Felsanriss, Cistus-Hang 340 m Eto 904 EJ 12.07.39.93 39°06'01"N / 21°07'13"E	Eto 904	269.600 - 269.637
GR, Etolia-Akarnania, W Floriada 4.05.2016 Felsanriss, Cistus, Platania 470 m Eto 905 EJ 12.18.46.02 39°06'24"N / 21°07'54"E	Eto 905	269.638 - 269.666

GR, Etolia-Akarnania, W Floriada 4.05.2016 Felsfluren, Cistus 530 m Eto 906 EJ 12.28.64.07 39°06'19"N / 21°08'44"E	Eto 906	269.667 - 269.690
GR, Etolia-Akarnania, W Floriada 4.05.2016 Krautfluren im Ort 560 m Eto 907 EJ 12.38.65.84 39°06'21"N / 21°09'30"E	Eto 907	269.691 - 269.710
GR, Etolia-Akarnania, W Floriada 4.05.2016 Laubwald, Straßengraben 525 m Eto 908 EJ 12.48.47.66 39°06'28"N / 21°10'02"E	Eto 908	269.711 - 269.756
GR, Etolia-Akarnania, Floriada 4.05.2016 Laubgebüsch, Straßenrand, Hangwiese, 565 m Eto 909 EJ 12.59.34.80 39°06'49"N / 21°10'40"E	Eto 909	269.757 - 269.784
GR, Etolia-Akarnania, O Floriada 4.05.2016 Sa-Hänge, Juniperus, Cistus, Platanus, 640 m Eto 910 EJ 23.00.54.82 39°07'21"N / 21°14'17"E	Eto 910	269.785 - 269.814
GR, Etolia-Akarnania, NW Patriopoulo, 04.05.2016 Sa-Hänge, Juniperus, Cistus, Platanus, 640 m Eto 911 EJ 22.19.20.49 39°06'38"N / 21°14'44"E	Eto 911	269.815 - 269.847
GR, Etolia-Akarnania, NW Patriopoulo, 4.05.2016 Sa-Hänge, Juniperus, Cistus, Platanus, 635 m Eto 912 EJ 22.18.54.82 39°06'17"N / 21°14'58"E	Eto 912	269.848 - 269.878
GR, Arta, N Komboti 5.05.2016 Ölbaumhain, Magerrasen 215 m Art 260 EJ 03.80.00.06 39°07'11"N / 21°05'33"E	Art 260	269.879 - 269.960
GR, Arta, N Komboti 5.05.2016 Trockenrasen, Ölbaumhain 290 m Art 261 EJ 03.80.24.47 39°07'24"N / 21°05'43"E	Art 261	269.961 - 269.997
GR, Arta, W Fotino 5.05.2016 Hartlaubgebüsch, Straßengraben, Spartium, 435 m Art 262 EJ 03.81.08.16 39°08'09"N / 21°05'33"E	Art 262	269.998 - 270.020
GR, Arta, W Fotino 5.05.2016 Krautiger Hang, Cistus, Spartium, Cotinus, 460 m Art 263 EJ 03.81.38.50 39°08'07"N / 21°05'47"E	Art 263	270.021 - 270.041
GR, Arta, Fotino 5.05.2016 Ortsflora, Kiefern 495 m Art 264 EJ 03.91.16.09 39°08'03"N / 21°06'19"E	Art 264	270.042 - 270.053
GR, Arta, Fotino 5.05.2016 Krautfluren im Ort, Mauerflora 520 m Art 265 EJ 03.91.46.64 39°08'02"N / 21°06'34"E	Art 265	270.054 - 270.075
GR, Arta, O Fotino 5.05.2016 Phlomis-Flur, Hartlaubgebüsch, Ölbaumhain, 510 m Art 266 EJ 03.91.59.66 39°08'12"N / 21°06'38"E	Art 266	270.076 - 270.086

GR, Arta, O Fotino 05.05.2016 Ölbaumhain, Krautfluren 515 m Art 267 EJ 13.03.21.84 39°08'50"N / 21°07'08"E	Art 267	270.087 - 270.141
GR, Arta, O Fotino 5.05.2016 Laubgebüsch, nasser Straßengraben 552 m Art 268 EJ 13.03.57.79 39°09'11"N / 21°07'20"E	Art 268	270.142 - 270.164
GR, Etolia-Akarnania, S Menidi 6.05.2016 Krautfluren, Laubgebüsch, Straßenrand, 32 m Eto 922 EJ 11.19.53.10 39°01'24"N / 21°07'59"E	Eto 922	270.165 - 270.225
GR, Etolia-Akarnania, S Menidi 6.05.2016 Kiefern, Ölbäume, Laubgebüsch 15 m Eto 923 EJ 11.36.30.84 38°59'36"N / 21°09'16"E	Eto 923	270.226 - 270.249
GR, Etolia-Akarnania, Anixiatiko 6.05.2016 Sumpfwiese, Tamarix 5 m Eto 924 EJ 11.43.25.26 38°58'15"N / 21°09'51"E	Eto 924	270.250 - 270.276
GR, Etolia-Akarnania, W Anixiatiko 6.05.2016 Küstensumpfwiese, Sandstrand 1 m Eto 925 EJ 11.33.04.13 38°58'11"N / 21°09'00"E	Eto 925	270.277 - 270.308
GR, Etolia-Akarnania, O Anixiatiko 6.05.2016 Laubgebüsch, Straßenbaukies 98 m Eto 926 EJ 11.53.05.10 38°58'13"N / 21°10'24"E	Eto 926	270.309 - 270.344
GR, Etolia-Akarnania, Loutro 6.05.2016 Schattiger Laubwaldhang, Platanen 35 m Eto 927 EJ 11.71.74.31 38°57'05"N / 21°12'17"E	Eto 927	270.345 - 270.364
GR, Etolia-Akarnania, O Loutro 6.05.2016 Laubgebüsch, Straßenrand 110 m Eto 928 EJ 11.81.57.93 38°57'15"N / 21°12'52"E	Eto 928	270.365 - 270.377
GR, Etolia-Akarnania, O Loutro 6.05.2016 Felsanriss, Laubgebüsch, Krautfluren, 138 m Eto 929 EJ 11.92.02.92 38°57'31"N / 21°13'13"E	Eto 929	270.378 - 270.389
GR, Etolia-Akarnania, O Loutro 6.05.2016 Laubgebüsch, Platanen, nasser Straßengraben, 2 m Eto 930 EJ 21.02.49.24 38°57'54"N / 21°14'08"E	Eto 930	270.390 - 270.425
GR, Arta, Petas 7.05.2016 Ölbaumhain, Straßengraben, Felsanriss, 138 m Art 194 EJ 03.35.55.10 39°10'07"N / 21°02'26"E	Art 194	270.426 - 270.527
GR, Arta, NW Diasello 7.05.2016 Krautiges Laubgebüsch 560 m Art 195 EJ 13.08.35.94 39°11'45"N / 21°07'13"E	Art 195	270.528 - 270.580
GR, Arta, NW Diasello 7.05.2016 Steinige Krautfluren, Laubgebüsch 560 m Art 196 EJ 13.17.96.99 39°11'18"N / 21°08'20"E	Art 196	270.581 - 270.616

GR, Arta, W Diasello Laubgebüsch, Straßenrand, Kieshaufen, 590 m Art 197 EJ 13.27.30.21 39°10'56"N / 21°08'33"E	7.05.2016 Art 197	270.617 - 270.628
GR, Arta, WNW Diasello Hartlaubgebüsch, Ackerrand 615 m Art 198 EJ 13.36.26.38 39°10'45"N / 21°09'11"E	7.05.2016 Art 198	270.629 - 270.647
GR, Arta, NW Klidi Laubgebüsch, Straßenrand 635 m Art 199 EJ 13.45.22.41 39°09'57"N / 21°09'53"E	7.05.2016 Art 199	270.648 - 270.654
GR, Arta, NW Klidi Hartlaubgebüsch, kiesige Hänge 620 m Art 200 EJ 13.44.86.34 39°09'39"N / 21°10'18"E	7.05.2016 Art 200	270.655 - 270.664
GR, Arta, NW Klidi Hartlaubgebüsch, kiesige Hänge 590 m Art 201 EJ 13.54.56.81 39°09'36"N / 21°10'50"E	7.05.2016 Art 201	270.665 - 270.687
GR, Arta, SO Klidi Hartlaubgebüsch, Felsanriss 605 m Art 202 EJ 13.73.95.81 39°09'02"N / 21°12'29"E	07.05.2016 Art 202	270.688 - 270.695
GR, Arta, SO Arta, Straßenbauflächen, Ruderalfluren 25 m Art 203 EJ 02.57.75.06 39°05'50"N / 21°03'57"E	8.05.2016 Art 203	270.696 - 270.712
GR, Arta, SO Arta, Orangenbaumhain, Straßenrand, Krautfluren, 1 m Art 204 EJ 02.54.69.60 39°04'23"N / 21°03'55"E	8.05.2016 Art 204	270.713 - 270.750
GR, Arta, SO Arta, Ölbaumhain, Laubgebüsch, Sumpfwiese, 1 m Art 205 EJ 02.62.14.80 39°03'02"N / 21°04'17"E	08.05.2016 Art 205	270.751 - 270.780
GR, Arta, Alykes Küstensumpfwiese 1 m Art 206 EJ 02.61.34.94 39°02'31"N / 21°04'26"E	8.05.2016 Art 206	270.781 - 270.799





GR, Arta, NW Alykes Küstensumpfwiese, Krautfluren Art 207 EJ 02.60.49.49 39°02'16"N / 21°04'28"E	8.05.2016 1 m	Art 207	270.800 - 270.835
GR, Arta, NW Alykes Ölbaumhain Art 208 EJ 02.33.94.34 39°03'36"N / 21°02'43"E	8.05.2016 2 m	Art 208	270.836 - 270.865
GR, Arta, Kommeno Ölbaumhain, Krautfluren Art 209 EJ 02.33.64.57 39°03'37"N / 21°02'32"E	8.05.2016 2 m	Art 209	270.866 - 270.889
GR, Arta, Peranthi Laubgebüsch, Orangenbäume, Ölbäume, 2 m Art 210 EJ 02.45.71.44 39°04'31"N / 21°03'17"E	8.05.2016 2 m	Art 210	270.890 - 270.917
GR, Arta, Peranthi Laubgebüsch, Orangenbäume, Ölbäume, 15 m Art 211 EJ 02.45.62.96 39°04'35"N / 21°03'15"E	8.05.2016 15 m	Art 211	270.918 - 270.939
GR, Arta, SW Peranthi Sumpfwiese, Ölbaumhain Art 212 EJ 02.35.63.39 39°04'39"N / 21°02'31"E	8.05.2016 2 m	Art 212	270.940 - 270.954
GR, Etolia-Akarnania, N Amfilochia Krautfluren, Straßenrand, Paliurus 20 m Eto 931 EJ 10.57.37.81 38°55'05"N / 21°10'39"E	9.05.2016 20 m	Eto 931	270.955 - 270.992
GR, Etolia-Akarnania, Amfilochia Felsige Phlomis-Flur 40 m Eto 932 EJ 10.45.68.69 38°54'06"N / 21°10'09"E	9.05.2016 40 m	Eto 932	270.993 - 271.026
GR, Etolia-Akarnania, NO Amfilochia Krautfluren unter Felswand 3 m Eto 933 EJ 10.53.22.23 38°52'40"N / 21°10'32"E	9.05.2016 3 m	Eto 933	271.027 - 271.040

GR, Etolia-Akarnania, NO Amfilochia, 9.05.2016 Felswand, Krautfluren am Ufer 5 m Eto 934 EJ 10.33.38.63 38°52'59"N / 21°09'14"E	Eto 934	271.041 - 271.061
GR, Etolia-Akarnania, NO Amfilochia, 9.05.2016 Felswand, Krautfluren am Ufer 10 m Eto 935 EJ 10.15.31.90 38°53'41"N / 21°07'52"E	Eto 935	271.062 - 271.085
GR, Etolia-Akarnania, SO Sparto 9.05.2016 Felskante, Phlomis-Flur 104 m Eto 936 EJ 00.84.50.66 38°53'07"N / 21°05'55"E	Eto 936	271.086 - 271.119
GR, Etolia-Akarnania, Loutraki 9.05.2016 Krautfluren am Ufer 1 m Eto 937 EJ 00.62.23.56 38°52'12"N / 21°04'19"E	Eto 937	271.120 - 271.157
GR, Etolia-Akarnania, SO Drymos, 9.05.2016 Schattige Felskante, Laubgebüsch 20 m Eto 938 EJ 00.32.06.08 38°52'22"N / 21°02'04"E	Eto 938	271.158 - 271.192
GR, Etolia-Akarnania, NW Drymos, 09.05.2016 Straßenbaukies 15 m Eto 939 EJ 00.04.39.22 38°53'35"N / 21°00'13"E	Eto 939	271.193 - 271.210
GR, Lefkas, W Lefkas, 10.05.2016 Krautfluren, Ölbäume 170 m Lef 099 DH 79.17.74.54 38°49'31"N / 20°40'28"E	Lef 099	271.211 - 271.286
GR, Lefkas, W Lefkas 10.05.2016 Krautfluren 195 m Lef 100 DH 79.17.23.75 38°49'28"N / 20°40'08"E	Lef 100	271.287 - 271.322
GR, Lefkas, SW Tsoukalades 10.05.2016 Felsige Krautfluren 25 m Lef 101 DH 69.85.11.02 38°48'15"N / 20°37'57"E	Lef 101	271.323 - 271.355



Kiesstrand bei Ag. Nikitas, nahezu pflanzenfrei

GR, Lefkas, NO Ag. Nikitas Felshang, Kiefern Lef 102 DH 69.74.63.24 38°47'50"N / 20°37'38"E	10.05.2016 20 m	Lef 102	271.356 - 271.372
GR, Lefkas, NO Ag. Nikitas Felshang, Spartium, Anthyllis hermanniae, 70 m Lef 103 DH 69.52.94.34 38°46'43"N / 20°36'28"E	10.05.2016	Lef 103	271.373 - 271.401
GR, Lefkas, Paralia Kathisma Sandstrand Lef 104 DH 69.52.32.41 38°46'40"N / 20°36'03"E	10.05.2016 1 m	Lef 104	271.402 - 271.420
GR, Lefkas, SSW Ag. Nikitas Felshang Lef 105 DH 69.52.63.10 38°46'43"N / 20°36'14"E	10.05.2016 20 m	Lef 105	271.421 - 271.432
GR, Lefkas, SSW Ag. Nikitas Felskante, Ölbäume Lef 106 DH 69.61.17.19 38°46'27"N / 20°36'35"E	10.05.2016 150 m	Lef 106	271.433 - 271.446
GR, Lefkas, S Ag. Nikitas Felshang, Spartium, Wacholder, Eukalyptus, 245 m Lef 107 DH 69.50.92.58 38°45'38"N / 20°36'29"E	10.05.2016	Lef 107	271.447 - 271.469
GR, Etolia-Akarnania, Lefkas, Kiesstrand Eto 940 DH 79.69.14.69 38°50'38"N / 20°43'31"E	11.05.2016 1 m	Eto 940	271.612 - 271.643
GR, Etolia-Akarnania, SW Peratia Krautige Straßenböschung Eto 941 DH 79.77.51.22 38°49'21"N / 20°44'28"E	11.05.2016 5 m	Eto 941	271.644 - 271.676
GR, Etolia-Akarnania, SW Peratia Straßenrand, Ackerrand, Krautfluren Eto 942 DH 79.65.96.76 38°48'34"N / 20°44'05"E	11.05.2016 5 m	Eto 942	271.677 - 271.692
GR, Etolia-Akarnania, N Plagia Straßenrand, Krautfluren Eto 943 DH 79.75.11.23 38°48'16"N / 20°44'11"E	11.05.2016 5 m	Eto 943	271.693 - 271.704
GR, Etolia-Akarnania, Plagia Mauerflora, Krautfluren im Ort Eto 944 DH 79.74.34.14 38°47'54"N / 20°44'19"E	11.05.2016 20 m	Eto 944	271.705 - 271.730
GR, Lefkas, Lefkas, Acker Straßenrand Lef 108 DH 79.28.35.65 38°50'07"N / 20°40'53"E	11.05.2016 1 m	Lef 108	271.470 - 271.515
GR, Lefkas, Lefkas, Sandstrand Lef 109 DH 79.28.49.17 38°50'20"N / 20°40'55"E	11.05.2016 1 m	Lef 109	271.516 - 271.543



GR, Lefkas, Lefkas, Salzwiese, Kiesdünen Lef 110 DH 79.29.78.24	11.05.2016 1 m 38°50'40"N / 20°41'08"E	Lef 110	271.544 - 271.570
GR, Lefkas, Lefkas, Sandstrand, Krautfluren Lef 111 DJ 70.40.00.33	11.05.2016 1 m 38°50'55"N / 20°42'02"E	Lef 111	271.571 - 271.604
GR, Lefkas, Lefkas, Sandstrand, Krautfluren Lef 112 DH 79.59.27.56	11.05.2016 1 m 38°50'46"N / 20°42'53"E	Lef 112	271.605 - 271.611
GR, Lefkas, Tsoukalades Ölbaumhain Lef 113 DH 79.07.21.22	11.05.2016 225 m 38°49'20"N / 20°39'25"E	Lef 113	271.731 - 271.735
GR, Lefkas, S Lefkas, Krautige Felsböschung Lef 114 DH 79.34.19.42	12.05.2016 175 m 38°48'09"N / 20°41'26"E	Lef 114	271.736 - 271.794
GR, Lefkas, S Lefkas, Krautige Felsböschung Lef 115 DH 79.24.66.61	12.05.2016 235 m 38°47'59"N / 20°41'06"E	Lef 115	271.795 - 271.818
GR, Lefkas, SSW Lefkas, Krautige Felskante, Ölbaumhain Lef 116 DH 79.24.91.26	12.05.2016 295 m 38°47'45"N / 20°41'17"E	Lef 116	271.819 - 271.846
GR, Lefkas, SSW Lefkas, Ölbaumhain, Krautfluren, Straßenrand Lef 117 DH 79.23.66.12	12.05.2016 340 m 38°47'27"N / 20°41'04"E	Lef 117	271.847 - 271.874



GR, Lefkas, Lazarata Ölbaumhain Lef 118 DH 69.92.93.37	12.05.2016 415 m 38°46'46"N / 20°39'14"E	Lef 118	271.875 - 271.954
GR, Lefkas, SW Pigadisani Mauerflora Lef 119 DH 69.91.81.12	12.05.2016 470 m 38°46'06"N / 20°39'09"E	Lef 119	271.955 - 271.976
GR, Lefkas, W Pigadisani Spartium-Juniperus-Hang Lef 120 DH 69.90.48.08	12.05.2016 575 m 38°45'58"N / 20°38'52"E	Lef 120	271.977 - 271.998
GR, Lefkas, W Pigadisani Spartium-Juniperus-Hang Lef 121 DH 69.91.44.07	12.05.2016 602 m 38°46'17"N / 20°38'52"E	Lef 121	271.999 - 272.013
GR, Lefkas, S Lefkas, Ölbaumhain, Krautfluren Lef 122 DH 79.55.21.59	13.05.2016 5 m 38°48'18"N / 20°42'54"E	Lef 122	272.014 - 272.048
GR, Lefkas, S Lefkas, Kiesstrand, Krautfluren Lef 123 DH 79.54.64.89	13.05.2016 1 m 38°47'56"N / 20°43'11"E	Lef 123	272.049 - 272.075



GR, Lefkas, S Lefkas, Kiesstrand, Krautfluren Lef 124 DH 79.64.28.98	13.05.2016 1 m 38°48'08"N / 20°43'37"E	Lef 124	272.076 - 272.090
GR, Lefkas, S Lygia Hartlaubgebüsch, kiesiger Weg Lef 125 DH 78.68.43.20	13.05.2016 55 m 38°44'35"N / 20°43'43"E	Lef 125	272.091 - 272.145
GR, Lefkas, W Perigiali Schutthaufen, Straßenrand, Mauer, 50 m Lef 126 DH 78.55.25.55	13.05.2016 50 m 38°43'05"N / 20°42'55"E	Lef 126	272.146 - 272.177
GR, Lefkas, W Nidri Ölbaumhain Lef 127 DH 78.34.39.82	13.05.2016 15 m 38°42'45"N / 20°41'38"E	Lef 127	272.178 - 272.209
GR, Lefkas, WNW Nidri Krautfluren, Juniperus, Pistacia Lef 128 DH 78.25.66.09	13.05.2016 260 m 38°43'10"N / 20°41'05"E	Lef 128	272.210 - 272.251
GR, Lefkas, NNW Nidri Felshang, Spartium, Cercis, Phlomis, 405 m Lef 129 DH 78.16.36.92	13.05.2016 405 m 38°43'40"N / 20°40'16"E	Lef 129	272.252 - 272.272
GR, Lefkas, SO Karya Kreutiger Felshang, Ölbäume, Juniperus, 500 m Lef 130 DH 78.06.84.80	13.05.2016 500 m 38°43'32"N / 20°39'54"E	Lef 130	272.273 - 272.290
GR, Lefkas, W Drymonas Steinbruch, Krautfluren Lef 131 DH 69.71.22.07	14.05.2016 470 m 38°46'10"N / 20°37'21"E	Lef 131	272.291 - 272.317
GR, Lefkas, SW Drymonas Mauerflora, Laubgebüsch, Straßengraben, 510 m Lef 132 DH 69.71.52.73	14.05.2016 510 m 38°46'09"N / 20°37'36"E	Lef 132	272.318 - 272.336
GR, Lefkas, SW Drymonas Felsige Krautfluren Lef 133 DH 69.70.39.21	14.05.2016 560 m 38°45'50"N / 20°37'25"E	Lef 133	272.337 - 272.350

GR, Lefkas, SO Exanthia Felsfluren Lef 134 DH 68.69.35.54 38°45'14"N / 20°37'06"E	14.05.2016 575 m	Lef 134	272.351 - 272.411
GR, Lefkas, W Karya Phlomis-Flur, Weinfelder, Lens-Acker, 785 m Lef 135 DH 68.79.98.19 38°45'26"N / 20°37'50"E	14.05.2016	Lef 135	272.412 - 272.448



GR, Lefkas, SW Karya Felshang, Q.coccifera-Gebüsch, Phlomis-Flur, 850 m Lef 136 DH 68.89.55.72 38°45'14"N / 20°38'18"E	14.05.2016	Lef 136	272.449 - 272.465
GR, Lefkas, Karya Felsfluren Lef 137 DH 68.87.79.32 38°44'22"N / 20°38'24"E	14.05.2016 915 m	Lef 137	272.466 - 272.477
GR, Lefkas, W Enklouvi Felsige Krautfluren, Ackerrand Lef 138 DH 68.86.55.09 38°43'33"N / 20°38'15"E	14.05.2016 875 m	Lef 138	272.478 - 272.495



GR, Lefkas, NO Hortata Felshänge, Acker Lef 139 DH 68.76.64.25 38°43'34"N / 20°37'39"E	14.05.2016 840 m	Lef 139	272.496 - 272.518
GR, Lefkas, NO Hortata Felshänge, Acker Lef 140 DH 68.66.71.93 38°43'23"N / 20°37'04"E	14.05.2016 840 m	Lef 140	272.519 - 272.533
GR, Lefkas, NO Hortata Felsfluren, Hartlaubgebüsch Lef 141 DH 68.65.02.19 38°42'56"N / 20°36'32"E	14.05.2016 765 m	Lef 141	272.534 - 272.548
GR, Lefkas, N Hortata Spartium-Phlomis-Hänge Lef 142 DH 68.58.02.74 38°44'31"N / 20°35'35"E	15.05.2016 508 m	Lef 142	272.549 - 272.583



GR, Lefkas, Hortata Spartium-Phlomis-Hänge, Q.coccifera-Geb., 511 m Lef 143 DH 68.57.05.16 38°44'09"N / 20°35'50"E	15.05.2016	Lef 143	272.584 - 272.601
GR, Lefkas, S Hortata Spartium-Juniperus-Krautfluren, Weinfelder, 570 m Lef 144 DH 68.54.28.61 38°42'40"N / 20°36'01"E	15.05.2016	Lef 144	272.602 - 272.655
GR, Lefkas, O Komilio Laubgebüsch, kiesige Krautfluren 490 m Lef 145 DH 68.44.77.96 38°42'38"N / 20°35'41"E	15.05.2016	Lef 145	272.656 - 272.710
GR, Lefkas, NO Komilio Felsige Hänge, Juniperus, Spartium 480 m Lef 146 DH 68.44.23.23 38°42'24"N / 20°35'18"E	15.05.2016	Lef 146	272.711 - 272.745

GR, Lefkas, Komilio Felsiges Hartlaubgebüsch, alter Acker, 445 m Lef 147 DH 68.32.89.27 38°41'40"N / 20°35'02"E	15.05.2016	Lef 147	272.746 - 272.769
GR, Lefkas, S Dragano Kieshaufen in Steinbruch Lef 148 DH 68.20.73.20 38°40'13"N / 20°34'17"E	15.05.2016 335 m	Lef 148	272.770 - 272.790
GR, Lefkas, S Athani Felsige Krautfluren, Juniperus, Kiefern, 615 m Lef 149 DH 67.27.25.38 38°38'45"N / 20°33'57"E	15.05.2016	Lef 149	272.791 - 272.828
GR, Lefkas, S Hortata Krautiger, buschreicher Hang Lef 150 DH 68.54.84.07 38°42'29"N / 20°36'24"E	16.05.2016 645 m	Lef 150	272.829 - 272.900
GR, Lefkas, S Hortata Buschreicher Hang, Straßengraben, 565 m Lef 151 DH 68.53.37.27 38°42'06"N / 20°36'25"E	16.05.2016	Lef 151	272.901 - 272.944
GR, Lefkas, S Hortata Q.coccifera-Gebüsch, Spartium Lef 152 DH 68.62.31.85 38°41'11"N / 20°36'48"E	16.05.2016 472 m	Lef 152	272.945 - 272.990
GR, Lefkas, S Manasi Pinus-Juniperus-Wald, nasse Rinne, 385 m Lef 153 DH 68.61.19.99 38°41'09"N / 20°36'40"E	16.05.2016	Lef 153	272.991 - 273.010
GR, Lefkas, SO Nikolis Krautreiche Hänge, Ölbäume Lef 154 DH 68.61.44.62 38°40'50"N / 20°36'51"E	16.05.2016 325 m	Lef 154	273.011 - 273.020
GR, Lefkas, SO Nikolis Hartlaubgebüsch Lef 155 DH 68.70.32.97 38°40'13"N / 20°37'30"E	16.05.2016 152 m	Lef 155	273.021 - 273.039
GR, Lefkas, SO Ag. Petro Hartlaubgebüsch, Ölbaumhain Lef 156 DH 67.69.98.74 38°39'59"N / 20°37'13"E	16.05.2016 71 m	Lef 156	273.040 - 273.088
GR, Lefkas, N Vasiliki Ölbaumhain Lef 157 DH 67.68.60.17 38°39'02"N / 20°36'58"E	16.05.2016 35 m	Lef 157	273.089 - 273.092
GR, Lefkas, Vasiliki Kiesufer Lef 158 DH 67.55.67.46 38°37'47"N / 20°36'18"E	16.05.2016 1 m	Lef 158	273.093 - 273.113



GR, Arta, NO Arta, Q.coccifera-Gebüsch, Hartlaubgebüsch, Sa, 540 m Art 213 EJ 03.99.81.58 39°12'06"N / 21°06'56"E	17.05.2016	Art 213	273.114 - 273.180
GR, Arta, NO Arta, Ackerrand, Ölbaumhain, Krautfluren, 507 m Art 214 EJ 13.09.09.13 39°12'31"N / 21°06'57"E	17.05.2016	Art 214	273.181 - 273.215
GR, Arta, SW Ano Kalendini Sa-Hänge, Hartlaubgebüsch, Krautfluren, 460 m Art 215 EJ 14.00.53.87 39°12'45"N / 21°07'21"E	17.05.2016	Art 215	273.216 - 273.240
GR, Arta, SW Ano Kalendini Alter Acker, Ölbaumhain, Krautfluren, 470 m Art 216 EJ 14.00.65.28 39°12'52"N / 21°07'23"E	17.05.2016	Art 216	273.241 - 273.253
GR, Arta, SW Ano Kalendini Sa-Hänge, Platanen, Cotinus 265 m Art 217 EJ 14.31.03.06 39°13'17"N / 21°09'02"E	17.05.2016	Art 217	273.254 - 273.260
GR, Arta, SW Ano Kalendini Platanen, nasser Straßengraben 197 m Art 218 EJ 14.32.32.00 39°13'44"N / 21°09'15"E	17.05.2016	Art 218	273.261 - 273.289
GR, Arta, NO Arta, Platanen, nasse Krautfluren 220 m Art 219 EJ 04.55.52.98 39°15'24"N / 21°03'53"E	17.05.2016	Art 219	273.290 - 273.350
GR, Arta, NO Arta, Laubwald, Krautfluren 177 m Art 220 EJ 04.67.95.24 39°16'38"N / 21°04'49"E	17.05.2016	Art 220	273.351 - 273.374
GR, Arta, W Vourgareli Tannenwald, Phlomis 1014 m Art 221 EJ 15.59.40.52 39°22'49"N / 21°10'46"E	18.05.2016	Art 221	273.375 - 273.392



GR, Arta, W Vourgareli Tannenwald Art 222 EJ 15.28.57.42	18.05.2016 955 m 39°22'40"N / 21°08'44"E	Art 222	273.393 - 273.412
GR, Arta, W Vourgareli Feuchte Wiese, Tannen Art 223 EJ 15.19.31.32	18.05.2016 815 m 39°22'53"N / 21°07'53"E	Art 223	273.413 - 273.427
GR, Arta, O Vourgareli Laubgebüsch Art 224 EJ 15.08.49.24	18.05.2016 665 m 39°22'47"N / 21°07'15"E	Art 224	273.428 - 273.443
GR, Arta, O Kypseli Felswand, Hartlaubgebüsch, Wassergraben, 555 m Art 225 EJ 05.98.40.53	18.05.2016 555 m 39°22'18"N / 21°06'35"E	Art 225	273.444 - 273.474
GR, Arta, W Kypseli Felswand, Hartlaubgebüsch, Wassergraben, 486 m Art 226 EJ 05.88.90.77	18.05.2016 486 m 39°22'19"N / 21°06'15"E	Art 226	273.475 - 273.492
GR, Arta, N Anemorrachi Platanen am Fluss, Krautfluren unter Felsanriss, 320 m Art 227 EJ 05.86.36.47	18.05.2016 320 m 39°21'34"N / 21°05'48"E	Art 227	273.493 - 273.515
GR, Arta, N Anemorrachi Felsanriss, Straßenrand, Laubgebüsch, 325 m Art 228 EJ 05.74.68.42	18.05.2016 325 m 39°20'34"N / 21°05'19"E	Art 228	273.516 - 273.585
GR, Arta, N Anemorrachi Straßengraben unter Felswand, Krautfluren, 290 m Art 229 EJ 05.74.97.96	18.05.2016 290 m 39°20'32"N / 21°05'34"E	Art 229	273.586 - 273.625



GR, Arta, N Anemorrachi Felsanriss, Krautfluren, Hartlaubgebüsch, 304 m Art 230 EJ 05.74.65.70 39°20'23"N / 21°05'19"E	18.05.2016	Art 230	273.626 - 273.638
GR, Arta, S Athamani Eichenwald Art 231 EJ 25.08.01.02 39°22'20"N / 21°13'56"E	19.05.2016 838 m	Art 231	273.639 - 273.679
GR, Arta, SO Athamani Eichenwald, Tannen Art 232 EJ 25.06.19.09 39°21'43"N / 21°14'00"E	19.05.2016 823 m	Art 232	273.680 - 273.694
GR, Arta, SO Athamani Tannenwald, Eichen Art 233 EJ 25.07.45.31 39°22'00"N / 21°14'13"E	19.05.2016 977 m	Art 233	273.695 - 273.713
GR, Arta, SO Athamani Hanganriss, Tannen Art 234 EJ 25.15.37.75 39°21'03"N / 21°14'52"E	19.05.2016 997 m	Art 234	273.714 - 273.732



GR, Arta, SO Athamani Tannenwald, Kieshaufen Art 235 EJ 25.15.77.03	19.05.2016 1004 m 39°21'03"N / 21°15'06"E	Art 235	273.733 - 273.755
GR, Arta, W Mesounda Hangwiesen, Tannen, Kastanien Art 236 EJ 25.35.59..41	19.05.2016 1038 m 39°21'08"N / 21°16'23"E	Art 236	273.756 - 273.772
GR, Arta, W Mesounda Tannenwald Art 237 EJ 25.55.26.86	19.05.2016 829 m 39°21'00"N / 21°17'36"E	Art 237	273.773 - 273.825
GR, Arta, W Mesounda Krautiger Hang unter Tannenwald, Krautfluren, 809 m Art 238 EJ 25.55.46.95	19.05.2016 809 m 39°21'00"N / 21°17'45"E	Art 238	273.826 - 273.857
GR, Arta, W Mesounda Tannenwald, Kieshaufen Art 239 EJ 25.55.66.62	19.05.2016 780 m 39°20'59"N / 21°17'52"E	Art 239	273.858 - 273.879
GR, Arta, W Mesounda Kastanienwald, Tannen Art 240 EJ 25.75.05.06	19.05.2016 815 m 39°20'56"N / 21°18'48"E	Art 240	273.880 - 273.899
GR, Arta, Vourgareli Mauerflora im Ort Art 241 EJ 15.57.89.55	19.05.2016 756 m 39°22'14"N / 21°11'02"E	Art 241	273.900 - 273.904
GR, Arta, SW Vourgareli Kieshaufen Art 242 EJ 15.56.54.98	20.05.2016 544 m 39°21'27"N / 21°10'51"E	Art 242	273.905 - 273.927
GR, Arta, SW Vourgareli Ausgedehnte Wiesen in Laubwald, 413 m Art 243 EJ 15.55.03.21	20.05.2016 413 m 39°20'49"N / 21°10'27"E	Art 243	273.928 - 273.975

GR, Arta, SW Vourgareli Platanenaue am Fluss Art 244 EJ 15.43.59.88 39°20'0"N / 21°10'09"E	20.05.2016 340 m	Art 244	273.976 - 273.995
GR, Arta, SW Vourgareli Laubgebüsch, nasser Straßengraben, 340 m Art 245 EJ 15.43.57.20 39°19'57"N / 21°10'05"E	20.05.2016	Art 245	273.996 - 274.022
GR, Arta, SW Vourgareli Ackerrand, Laubgebüsch Art 246 EJ 15.43.50.70 39°19'34"N / 21°10'09"E	20.05.2016 345 m	Art 246	274.023 - 274.051
GR, Arta, SW Vourgareli Mischwald, Juniperus Art 247 EJ 15.32.95.92 39°19'19"N / 21°09'44"E	20.05.2016 433 m	Art 247	274.052 - 274.080
GR, Arta, SW Vourgareli Mischwald, Juniperus Art 248 EJ 15.22.79.55 39°19'33"N / 21°08'52"E	20.05.2016 448 m	Art 248	274.081 - 274.099



GR, Arta, SW Vourgareli Felsanriss, Hartlaubgebüsch, Krautfluren, 332 m Art 249 EJ 15.15.11.05 39°18'46"N / 21°07'39"E	20.05.2016	Art 249	274.100 - 274.121
GR, Arta, SW Vourgareli Felsanriss, Hartlaubgebüsch, Krautfluren, 253 m Art 250 EJ 15.00.16.89 39°18'19"N / 21°07'05"E	20.05.2016	Art 250	274.122 - 274.133
GR, Arta, SW Vourgareli Laubwald, Platanen Art 251 EJ 05.90.82.79 39°18'07"N / 21°06'52"E	20.05.2016 205 m	Art 251	274.134 - 274.175

GR, Arta, SW Tetrakomo Kiefernwald, krautreiche Hänge Art 252 EJ 25.34.37.72 39°20'29"N / 21°16'16"E	21.05.2016 823 m	Art 252	274.176 - 274.233
GR, Arta, SW Tetrakomo Nasser Straßengraben, Platanen, Tannen, 801 m Art 253 EJ 25.34.23.60 39°20'16"N / 21°16'11"E	21.05.2016	Art 253	274.234 - 274.257
GR, Arta, SW Tetrakomo Hartlaubgebüsch, Straßenrand Art 254 EJ 25.33.18.53 39°20'01"N / 21°16'07"E	21.05.2016 728 m	Art 254	274.258 - 274.278
GR, Arta, SW Tetrakomo Grushänge, frisch angerissen, Spartium, 570 m Art 255 EJ 25.23.35.36 39°19'52"N / 21°15'33"E	21.05.2016	Art 255	274.279 - 274.314



GR, Arta, SW Tetrakomo Buschreiche Hänge, Kieshaufen Art 256 EJ 25.13.83.61 39°19'44"N / 21°15'13"E	21.05.2016 588 m	Art 256	274.315 - 274.332
GR, Arta, NO Ano Kalandini Felshang, Q.coccifera-Gebüsch, Platanen, 596 m Art 257 EJ 25.12.05.05 39°19'19"N / 21°14'37"E	21.05.2016	Art 257	274.333 - 274.337
GR, Arta, N Ano Kalandini Felshang, Q.coccifera-Gebüsch, Krautfluren, 426 m Art 258 EJ 14.79.84.57 39°17'40"N / 21°12'25"E	21.05.2016	Art 258	274.338 - 274.389
GR, Arta, N Ano Kalandini Felsanriss, Hartlaubgebüsch, Krautfluren, 405 m Art 259 EJ 14.79.55.23 39°17'42"N / 21°12'11"E	21.05.2016	Art 259	274.390 - 274.444


GR, Trikala, Pyli Wassergraben, Ruderalfluren im Ort, Tri 447, EJ 56.48.02.04, 39°27'43"N / 21°37'39"E	22.5.2016 216 m	Tri 447	274.445 - 274.484
GR, Trikala, Pyli Acker, Ruderalfluren, Holzkohleplatz Tri 448, EJ 56.48.41.61, 39°27'39"N / 21°37'59"E	22.5.2016 204 m	Tri 448	274.485 - 274.517



GR, Trikala, O Pyli Laubgebüsch Tri 449, EJ 56.67.60.71, 39°27'02"N / 21°39'31"E	22.5.2016 205 m	Tri 449	274.518 - 274.549
GR, Karditsa,, N Mouzaki Ruderalfluren Krautfluren im Straßenbau, Kar 274, EJ 56.66.53.53, 39°26'40"N / 21°39'26"E	22.5.2016 240 m	Kar 274	274.550-274.564
GR, Karditsa, S Mouzaki Steilhang, Q.coccifera-Gebüsch, Juniperus, Kar 275, EJ 56.72.17.84, 39°24'44"N / 21°39'51"E	22.5.2016 252 m	Kar 275	274.565 - 274.595
GR, Karditsa,,SW Mouzaki Eichen-Platanen-Wacholder-Wald Kar 276, EJ 56.62.24.86, 39°24'35"N / 21°39'13"E	22.5.2016 386 m	Kar 276	274.596 – 274.620
GR, Karditsa, SW Mouzaki Wechselfeuchte Hangwiese, nasser Graben, Kar 277, EJ 56.61.78.34, 39°24'15"N / 21°39'32"E	22.5.2016 237 m	Kar 277	274.621 - 274.641
GR, Karditsa, SW Mouzaki Ausgedehnte, z.T. nasse Wiesen Kar 278, EJ 56.41.88.19, 39°24'17"N / 21°38'12"E	22.5.2016 272 m	Kar 278	274.642 – 274.708



GR, Karditsa, SW Mouzaki Eichenwald Kar 279 EJ 56.31.64.51	23.05.2016 325 m 39°24'01"N / 21°37'23"E	Kar 279	274.709 - 274.760
GR, Karditsa, SW Mouzaki Laubgebüsch unter Hangwiesen Kar 280 EJ 56.21.83.49	23.05.2016 467 m 39°24'01"N / 21°36'49"E	Kar 280	274.761 - 274.796



GR, Karditsa, SW Mouzaki Laubgebüsch Kar 281 EJ 56.21.62.55	23.05.2016 466 m 39°23'57"N / 21°36'42"E	Kar 281	274.797 - 274.813
GR, Karditsa, SW Mouzaki Wiesen zwischen Hartlaubgebüsch Kar 282 EJ 56.21.60.57	23.05.2016 530 m 39°23'51"N / 21°36'41"E	Kar 282	274.814 - 274.819

GR, Karditsa, SW Mouzaki Farnfluren, Platanen Kar 283 EJ 56.30.21.37 39°23'21"N / 21°37'05"E	23.05.2016 708 m	Kar 283	274.820 - 274.830
GR, Karditsa, SW Mouzaki Krautreiche Felshänge, Platanen, Wacholder, 780 m Kar 284 EJ 56.20.91.67 39°23'21"N / 21°36'54"E	23.05.2016	Kar 284	274.831 - 274.841
GR, Karditsa, NO Platania Krautreiche Felshänge, Platanen, Wacholder, 802 m Kar 285 EJ 56.20.30.71 39°23'16"N / 21°36'50"E	23.05.2016	Kar 285	274.842 - 274.849
GR, Karditsa, N Platania Krautreiche Felshänge, Platanen, Wacholder, 940 m Kar 286 EJ 55.29.42.37 39°22'52"N / 21°36'31"E	23.05.2016	Kar 286	274.850 - 274.900
GR, Karditsa, Pllatania Krautreiche Felshänge, nasser Graben , 940 m Kar 287 EJ 55.29.03.63 39°22'54"N / 21°36'15"E	23.05.2016	Kar 287	274.901 - 274.946
GR, Karditsa, SW Platania Krautiger Felsanriss, Laubgebüsch 952 m Kar 288 EJ 55.18.89.40 39°22'41"N / 21°36'07"E	23.05.2016	Kar 288	274.947 - 274.988
GR, Karditsa, SW Platania Felsanriss, Tannenwald Kar 289 EJ 55.18.10.26 39°22'13"N / 21°35'36"E	24.05.2016 1097 m	Kar 289	274.989 - 275.017
GR, Karditsa, SW Platania Kraut- und Farnreiche Hänge, Tannenwald, 1130 m Kar 290 EJ 55.07.55.80 39°21'56"N / 21°35'15"E	24.05.2016	Kar 290	275.018 - 275.036
GR, Karditsa, SW Platania Felsige Hänge, Tannenwald Kar 291 EJ 55.06.34.50 39°21'20"N / 21°35'03"E	24.05.2016 1218 m	Kar 291	275.037 - 275.059
GR, Karditsa, O Argitheia Felsige Bergwiesen, Bach Kar 292 EJ 45.96.56.86 39°21'28"N / 21°34'31"E	24.05.2016 1430 m	Kar 292	275.060 - 275.091
GR, Karditsa, O Argitheia Felsige Hänge, Tannenwald Kar 293 EJ 45.96.88.83 39°21'34"N / 21°34'45"E	24.05.2016 1502 m	Kar 293	275.092 - 275.118
GR, Karditsa, O Argitheia Felsige Hänge, Tannenwald Kar 294 EJ 45.87.53.26 39°21'52"N / 21°33'47"E	24.05.2016 1455 m	Kar 294	275.119 - 275.147
GR, Karditsa, NO Argitheia Felsanriss, Tannenwald, Straßenrand, 1433 m Kar 295 EJ 45.87.01.96 39°21'45"N / 21°33'29"E	24.05.2016	Kar 295	275.148 - 275.158
GR, Karditsa, NO Argitheia Felsanriss, Tannenwald, Straßenrand, 1384 m Kar 296 EJ 45.68.91.54 39°22'17"N / 21°32'42"E	24.05.2016	Kar 296	275.159 - 275.187

GR, Karditsa, NO Argitheia Bergwiesen, Quelle, Tannen Kar 297 EJ 45.77.15.05 39°21'58"N / 21°32'48"E	24.05.2016 1220 m	Kar 297	275.188 - 275.214
--	----------------------	---------	-------------------



GR, Karditsa, NO Argitheia Felshang, Tannen, Eichen, Straßenrand, 1112 m Kar 298 EJ 45.67.61.43 39°21'44"N / 21°32'29"E	24.05.2016 365 m	Kar 298	275.215 - 275.241
GR, Trikala, W Kalambaka Eichenwald Tri 450 EJ 49.59.35.86 39°44'41"N / 21°31'47"E	25.05.2016 365 m	Tri 450	275.242 - 275.273
GR, Trikala, SO Orthovouni Felsanriss, Spartium junceum Tri 451 EK 40.20.26.38 39°45'17"N / 21°29'35"E	25.05.2016 624 m	Tri 451	275.274 - 275.285
GR, Trikala, NW Orthovouni Felsanriss, Q.coccifera-Geb., Hartlaubgeb., 771 m Tri 452 EK 30.82.68.89 39°46'30"N / 21°27'06"E	25.05.2016 771 m	Tri 452	275.286 - 275.300
GR, Trikala, OSO Trigonas Felsanriss, Q.coccifera-Geb., Hartlaubgeb., 786 m Tri 453 EK 30.74.21.43 39°47'11"N / 21°26'06"E	25.05.2016 786 m	Tri 453	275.301 - 275.313
GR, Trikala, O Trigonas Felshang, Hartlaubgebüsch Tri 454 EK 30.64.02.36 39°47'15"N / 21°25'15"E	25.05.2016 798 m	Tri 454	275.314 - 275.326
GR, Trikala, WNW Koridallios Eichenwald Tri 455 EK 20.86.38.63 39°48'39"N / 21°19'52"E	25.05.2016 755 m	Tri 455	275.327 - 275.334
GR, Ioannina, WSW Metsovo Felsanriss, Q.coccifera-Geb., Hartlaubgeb., 1052 m Ioa 1052 EK 10.20.25.86 39°45'17"N / 21°08'36"E	25.05.2016 1052 m	Ioa 1052	275.335 - 275.346

GR, Ioannina, W Votonosi Laubwald, nasser Graben Ioa 1053 EK 00.92.51.00	25.05.2016 717 m 39°46'07"N / 21°06'39"E	Ioa 1053	275.347 - 275.366
GR, Ioannina, WSW Votonosi Krautfluren, Straßenrand Ioa 1054 EK 00.71.93.29	25.05.2016 655 m 39°45'44"N / 21°05'33"E	Ioa 1054	275.367 - 275.371
GR, Ioannina, NO Analipsi Q.coccifera-Gebüsch Ioa 1055 EK 00.71.20.29	25.05.2016 639 m 39°45'32"N / 21°05'05"E	Ioa 1055	275.372 - 275.382

3. Arten

Abies cephalonica

273.685, Art 232, SO Athamani; 275.217, Kar 298, NO Argithea

Acacia saligna

265.950, Pre 168, N Ammoudia

Acanthus spinosus

272.161, Lef 126, W Perigiali

Acer monspessulanum

273.442, Art 224, O Vourgareli

Achillea holosericea

275.170, Kar 296, NO Argithea; 275.170, Kar 296, NO Argithea

Achillea millefolium

274.842, Kar 285, NO Platania; 274.929, Kar 287, Pllatania; 275.369, Ioa 1054, WSW Votonosi

Acinos alpinus subsp. alpinus

275.176, Kar 296, NO Argithea

Acinos alpinus subsp. hungaricus

275.295, Tri 452, NW Orthovouni

Acinos alpinus subsp. meridionalis

274.977, Kar 288, SW Platania; 275.074, Kar 292, O Argithea

Acinos suaveolens

272.466, Lef 137, Karya; 275.038, Kar 291, SW Platania

Adiantum capillus-veneris

266.155, Pre 176, NW Parga; 274.601, Kar 276, SW Mouzaki

Adonis annua subsp. cupaniana

266.761, Pre 197, N Riza

Aegilops biuncialis

271.365, Lef 102, NO Ag. Nikitas; 273.047, Lef 156, SO Ag. Petro; 274.650, Kar 278, SW Mouzaki

Aegilops comosa

274.624, Kar 277, SW Mouzaki

Aegilops comosa subsp. heldreichii

268.271, Pre 254, SSO Vrysoula; 272.119, Lef 125, S Lygia; 274.815, Kar 282, SW Mouzaki; 275.408, Pre 254, SSO Vrysoula

Aegilops geniculata

obs., Pre 254, SSO Vrysoula; 268.208, Pre 251, NNW Louros; 270.157, Art 268, O Fotino; 270.165, Eto 922, S Menidi; 270.562, Art 195, NW Diasello; 270.984, Eto 931, N Amfilochia; 271.257, Lef 099, W Lefkas; 271.344, Lef 101, SW Tsoukalades; 272.490, Lef 138, W Enklouvi; 273.145, Art 213, NO Arta; 274.629, Kar 277, SW Mouzaki; 275.161, Kar 296, NO Argithea; 275.296, Tri 452, NW Orthovouni; 275.398, Lef 149, S Athani

Aegilops neglecta

obs., Pre 254, SSO Vrysoula; 265.965, Pre 169, O Parga; 266.222, Pre 178, NW Anthousa; 266.527, Pre 190, NO Kanallaki; 267.081, Pre 210, NW Preveza; 267.340, Pre 219, Kanalli; 268.203, Pre 251, NNW Louros; 268.826, Pre 275, N Thesprotiko; 268.942, Pre 279, S Assos; 269.031, Pre 281, Assos; 269.099, Pre 284, Louros; 269.333, Art 193, NW Koronisia; 269.431, Eto 899, Komboti; 269.672, Eto 906, W Floriada; 269.903, Art 260, N Komboti; 269.911, Art 260, N Komboti; 270.427, Art 194, Petas; 270.646, Art 198, WNW Diasello; 270.924, Art 211, Peranthi; 271.338, Lef 101, SW Tsoukalades; 271.361, Lef 102, NO Ag. Nikitas; 271.655, Eto 941, SW Peratia; 271.824, Lef 116, SSW Lefkas; 271.896, Lef 118, Lazarata; 272.014, Lef 122, S Lefkas; 272.220, Lef 128, WNW Nidri; 272.737, Lef 146, NO Komilio; 272.930, Lef 151, S Hortata; 273.058, Lef 156, SO Ag. Petro; 273.224, Art 215, SW Ano Kalendini; 273.334, Art 219, NO Arta; 273.516, Art 228, N Anemorrachi; 273.962, Art 243, SW Vourgareli; 274.034, Art 246, SW Vourgareli; 274.163, Art 251, SW Vourgareli; 274.165, Art 251, SW Vourgareli; 274.215, Art 252, SW Tetrakomo; 274.655, Kar 278, SW Mouzaki; 274.870, Kar 286, N Platania; 275.259, Tri 450, W Kalambaka

Aegilops triuncialis

266.077, Pre 174, O Parga; 268.207, Pre 251, NNW Louros; 268.259, Pre 254, SSO Vrysoula; 268.946, Pre 279, S Assos; 269.387, Eto 897, NW Menidi; 269.476, Eto 899, Komboti; 270.442, Art 194, Petas; 271.164, Eto 938, SO Drymos; 271.268, Lef 99, N Lefkas; 271.680, Eto 942, SW Peratia; 271.792, Lef 114, S Lefkas; 272.140, Lef 125, S

Lygia; 272.200, Lef 127, W Nidri; 272.297, Lef 131, W Drymonas; 272.559, Lef 142, N Hortata; 272.759, Lef 147, Komilio; 272.950, Lef 152, S Hortata; 273.173, Art 213, NO Arta; 273.262, Art 218, SW Ano Kalendini; 273.574, Art 228, N Anemorrachi; 273.922, Art 242, SW Vourgareli; 273.997, Art 245, SW Vourgareli; 274.126, Art 250, SW Vourgareli; 274.368, Art 258, N Ano Kalandini; 274.394, Art 259, N Ano Kalandini; 274.397, Art 259, N Ano Kalandini; 274.471, Tri 447, Pyli; 274.519, Tri 449, O Pyli; 274.677, Kar 278, SW Mouzaki; 274.756, Kar 279, SW Mouzaki

Aeluropus littoralis

271.547, Lef 110, Lefkas

Aetheorhiza bulbosa

265.797, Pre 162, Ammoudia; 266.044, Pre 174, O Parga; 266.654, Pre 192, SO Loutsa; 266.720, Pre 195, S Vrachos; 269.282, Art 191, N Koronisia; 269.976, Art 261, N Komboti; 270.243, Eto 923, S Menidi; 271.410, Lef 104, Paralia Kathisma; 271.609, Lef 112, Lefkas

Aethionema saxatile* subsp. *graecum

266.258, Pre 181, W Agia; 268.954, Pre 280, S Assos; 275.336, Ioa 1052, WSW Metsovo

Agrimonia eupatoria

274.137, Art 251, SW Vourgareli; 274.721, Kar 279, SW Mouzaki; 275.268, Tri 450, W Kalambaka

Agrostemma githago

267.575, Pre 229, NO Preveza; 268.527, Pre 263, S Thesprotiko; 269.011, Pre 281, Assos; 274.028, Art 246, SW Vourgareli

Agrostis capillaris

273.721, Art 234, SO Athamani

Agrostis stolonifera

267.129, Pre 211, NW Preveza

Aira elegantissima

265.987, Pre 169, O Parga; 267.505, Pre 224, NO Nikopolis; 269.609, Eto 904, W Floriada; 269.956, Art 260, N Komboti; 271.951, Lef 118, Lazarata; 272.114, Lef 125, S Lygia; 272.212, Lef 128, WNW Nidri; 272.770, Lef 148, S Dragano; 273.611, Art 229, N Anemorrachi; 274.096, Art 248, SW Vourgareli; 274.659, Kar 278, SW Mouzaki; 274.722, Kar 279, SW Mouzaki; 275.390, Art 220, NO Arta

Ajuga chamaepitys

obs., Pre 207, N Myrsini; 265.886, Pre 166, N Ammoudia; 266.992, Pre 206, SO Skepasti; 268.991, Pre 281, Assos; 269.677, Eto 906, W Floriada; 270.418, Eto 930, O Loutro; 270.639, Art 198, WNW Diasello; 271.209, Eto 939, NW Drymos; 273.122, Art

213, NO Arta; 273.232, Art 215, SW Ano Kalendini; 273.723, Art 234, SO Athamani;
274.294, Art 255, SW Tetrakomo; 274.438, Art 259, N Ano Kalandini

Ajuga genevensis

269.077, Pre 283, N Assos; 273.601, Art 229, N Anemorrachi

Ajuga reptans

265.838, Pre 162, Ammoudia; 269.735, Eto 908, W Floriada; 269.858, Eto 912, NW
Patriopoulo; 273.864, Art 239, W Mesounda

Alisma lanceolatum

266.817, Pre 200, Ammoudia

Alkanna pindicola

266.033, Pre 173, O Parga; 266.164, Pre 177, Anthousa; 271.237, Lef 99, N Lefkas;
271.967, Lef 119, SW Pigadisani; 272.002, Lef 121, W Pigadisani; 272.532, Lef 140, NO
Hortata; 272.588, Lef 143, Hortata; 272.751, Lef 147, Komilio; 272.910, Lef 151, S
Hortata; 274.580, Kar 275, S Mouzaki; 275.168, Kar 296, NO Argitheia; 275.310, Tri
453, OSO Trigonas; 275.345, Ioa 1052, WSW Metsovo

Alkanna tinctoria

265.790, Pre 162, Ammoudia; 267.348, Pre 219, Kanalli; 275.417, Pre 219, Kanalli

Alliaria petiolata

275.350, Ioa 1053, W Votonosi

Allium

272.615, Lef 144, S Hortata

Allium ampeloprasum

268.473, Pre 261, ONO Louros; 271.087, Eto 936, SO Sparto; 271.316, Lef 100, W
Lefkas; 274.616, Kar 276, SW Mouzaki

Allium roseum

obs., Pre 256, Vrysoula; obs., Pre 174, O Parga; 265.666, The 420, Plataria; 266.029,
Pre 172, OSO Parga; 266.100, Pre 175, Parga; 266.503, Pre 189, NO Kanallaki;
266.800, Pre 199, W Riza; 267.128, Pre 211, NW Preveza; 267.279, Pre 217, N Nea
Sinopi; 267.339, Pre 219, Kanalli; 267.838, Pre 240, SW Louros; 268.232, Pre 252,
NNW Louros; 268.292, Pre 255, SSO Vrysoula; 268.495, Pre 261, ONO Louros;
269.082, Pre 283, N Assos

Allium subhirsutum

265.851, Pre 163, Ammoudia; 265.887, Pre 166, N Ammoudia; 265.947, Pre 168, N
Ammoudia; 266.137, Pre 176, NW Parga; 266.329, Pre 183, ONO Ammoudia;
266.583, Pre 191, NW Loutsas; 267.048, Pre 208, O Myrsini; 268.073, Eto 948, SSO
Preveza; 268.101, Eto 950, WSW Vonitsa; 270.793, Art 206, Alykes; 271.181, Eto 938,
SO Drymos; 271.282, Lef 99, N Lefkas; 271.357, Lef 102, NO Ag. Nikitas; 271.782, Lef

114, S Lefkas; 271.880, Lef 118, Lazarata; 271.950, Lef 118, Lazarata; 272.128, Lef 125, S Lygia; 272.179, Lef 127, W Nidri; 272.285, Lef 130, SO Karya; 272.348, Lef 133, SW Drymonas; 272.597, Lef 143, Hortata; 272.659, Lef 145, O Komilio; 272.915, Lef 151, S Hortata; 273.069, Lef 156, SO Ag. Petro

Allium trifoliatum

266.695, Pre 194, SO Loutsa; 269.339, Art 193, NW Koronisia; 272.525, Lef 140, NO Hortata

Alopecurus myosuroides

266.157, Pre 177, Anthousa; 266.356, Pre 184, OSO Ammoudia; 266.399, Pre 185, NO Loutsa; 267.455, Pre 222, Nikopolis; 267.577, Pre 229, NO Preveza; 267.578, Pre 229, NO Preveza; 267.729, Pre 235, WSW Iouros; 267.963, Pre 243, SW Preveza; 268.058, Eto 947, SSO Preveza; 268.237, Pre 252, NNW Louros; 268.517, Pre 262, S Thesprotiko; 268.664, Pre 270, Strongyli; 268.720, Pre 271, S Thesprotiko; 268.741, Pre 272, S Thesprotiko; 268.923, Pre 278, SO Nikolitsa; 269.180, Pre 286, W Arta; 269.203, Art 187, W Arta; 269.254, Art 189, N Koronisia; 269.558, Eto 901, SO Komboti; 269.752, Eto 908, W Floriada; 270.412, Eto 930, O Loutro; 270.699, Art 203, SO Arta; 270.761, Art 205, SO Arta; 270.846, Art 208, NW Alykes; 271.157, Eto 937, Loutraki; 273.109, Lef 158, Vasiliki; 273.408, Art 222, W Vourgareli; 273.704, Art 233, SO Athamani; 273.925, Art 242, SW Vourgareli; 274.058, Art 247, SW Vourgareli; 274.515, Tri 448, Pyli; 274.520, Tri 449, O Pyli; 274.930, Kar 287, Platania

Alopecurus pratensis

267.777, Pre 237, W Louros

Alopecurus rendlei

265.697, The 421, Platania; 265.826, Pre 162, Ammoudia; 266.059, Pre 174, O Parga; 266.291, Pre 182, W Agia; 266.391, Pre 185, NO Loutsa; 267.125, Pre 210, NW Preveza; 267.419, Pre 221, N Preveza; 267.458, Pre 222, Nikopolis; 267.730, Pre 235, WSW Iouros; 267.776, Pre 237, W Louros; 267.975, Eto 945, S Preveza; 268.548, Pre 263, S Thesprotiko; 268.631, Pre 268, Petra; 268.733, Pre 271, S Thesprotiko; 269.167, Pre 286, W Arta; 269.225, Art 189, N Koronisia; 269.743, Eto 908, W Floriada; 270.310, Eto 926, O Anixiatiko; 270.798, Art 206, Alykes; 275.397, Pre 263, S Thesprotiko

Althaea hirsuta

274.844, Kar 285, NO Platania

Alyssum alyssoides

269.793, Eto 910, O Floriada; 269.829, Eto 911, NW Patriopoulo; 270.004, Art 262, W Fotino; 270.140, Art 267, O Fotino; 270.659, Art 200, NW Klidi; 273.148, Art 213, NO Arta; 273.363, Art 220, NO Arta; 273.426, Art 223, W Vourgareli; 273.653, Art 231, S Athamani; 273.899, Art 240, W Mesounda; 274.078, Art 247, SW Vourgareli; 274.263, Art 254, SW Tetrakomo; 274.296, Art 255, SW Tetrakomo; 274.312, Art 255, SW Tetrakomo; 274.372, Art 258, N Ano Kalandini; 274.406, Art 259, N Ano Kalandini; 274.775, Kar 280, SW Mouzaki; 275.087, Kar 292, O Argithea; 275.132, Kar 294, O Argithea; 275.163, Kar 296, NO Argithea

Alyssum minus

267.716, Pre 234, Zalongo; 268.366, Pre 258, S Vrysoula; 269.664, Eto 905, W Floriada; 270.920, Art 211, Peranthi; 274.848, Kar 285, NO Platania

Alyssum montanum subsp. repens

274.853, Kar 286, N Platania; 275.335, Ioa 1052, WSW Metsovo

Alyssum strigosum

269.324, Art 193, NW Koronisia; 274.039, Art 246, SW Vourgareli

Anacamptis coriophora

266.292, Pre 182, W Agia; 267.040, Pre 208, O Myrsini

Anacamptis laxiflora

obs., Pre 255, SSO Vrysoula; obs., Pre 167, N Ammoudia; 265.668, The 420, Platania; 265.799, Pre 162, Ammoudia; 266.418, Pre 186, Kastri; 266.971, Pre 205, SO Skepasti; 267.509, Pre 224, NO Nikopolis; 268.033, Eto 946, S Preveza; 268.282, Pre 254, SSO Vrysoula; 268.384, Pre 259, Vrysoula; 269.764, Eto 909, Floriada; 274.250, Art 253, SW Tetrakomo

Anacamptis morio

265.978, Pre 169, O Parga; 269.759, Eto 909, Floriada; 273.427, Art 223, W Vourgareli; 273.525, Art 228, N Anemorrachi; 273.763, Art 236, W Mesounda; 273.805, Art 237, W Mesounda; 273.936, Art 243, SW Vourgareli; 274.068, Art 247, SW Vourgareli; 274.241, Art 253, SW Tetrakomo

Anacamptis palustris

266.813, Pre 200, Ammoudia

Anacamptis pyramidalis

265.881, Pre 166, N Ammoudia; 266.335, Pre 183, ONO Ammoudia; 266.525, Pre 190, NO Kanallaki; 267.041, Pre 208, O Myrsini; 268.298, Pre 255, SSO Vrysoula; 273.207, Art 214, NO Arta; 273.966, Art 243, SW Vourgareli; 274.640, Kar 277, SW Mouzaki; 274.786, Kar 280, SW Mouzaki; 275.215, Kar 298, NO Argitheia

Anagallis arvensis

obs., Pre 276, N Thesprotiko; obs., Eto 948, SSO Preveza; obs., Pre 243, SW Preveza; obs., Pre 237, W Louros; obs., Pre 223, Nikopolis; obs., Pre 191, NW Loutsa; obs., Pre 187, NW Kanallaki; obs., Pre 169, O Parga; obs., Pre 162, Ammoudia; obs., The 423, Syvota; 265.561, The 419, S Igoumenitsa; 265.879, Pre 165, N Ammoudia; 266.095, Pre 175, Parga; 266.224, Pre 178, NW Anthousa; 266.510, Pre 189, NO Kanallaki; 266.632, Pre 192, SO Loutsa; 266.797, Pre 198, N Riza; 266.913, Pre 204, SO Skepasti; 267.170, Pre 212, SO Kastrosikia; 267.417, Pre 221, N Preveza; 267.550, Pre 227, NO Preveza; 267.909, Pre 242, N Mytikas; 267.986, Eto 945, S Preveza; 268.330, Pre 256, Vrysoula; 268.591, Pre 266, SO Stefani; 268.778, Pre 273, Thesprotiko; 269.257, Art 189, N Koronisia; 269.436, Eto 899, Komboti; 269.626, Eto 904, W Floriada; 269.946, Art 260, N Komboti; 270.127, Art 267, O Fotino; 270.448, Art 194, Petas; 270.596, Art

196, NW Diasello; 270.728, Art 204, SO Arta; 270.843, Art 208, NW Alykes; 270.913, Art 210, Peranthi; 270.998, Eto 932, Amfilochia; 271.068, Eto 935, NO Amfilochia; 271.148, Eto 937, Loutraki; 271.309, Lef 100, W Lefkas; 271.446, Lef 106, SSW Ag. Nikitas; 271.589, Lef 111, Lefkas; 271.730, Eto 944, Plagia; 271.864, Lef 117, SSW Lefkas; 272.122, Lef 125, S Lygia; 272.313, Lef 131, W Drymonas; 272.652, Lef 144, S Hortata; 272.940, Lef 151, S Hortata; 273.088, Lef 156, SO Ag. Petro; 273.191, Art 214, NO Arta; 273.327, Art 219, NO Arta; 273.623, Art 229, N Anemorrachi; 274.032, Art 246, SW Vourgareli; 274.377, Art 258, N Ano Kalandini; 274.771, Kar 280, SW Mouzaki; 274.938, Kar 287, Platania; 275.405, Lef 125, S Lygia

Anchusa azurea

271.204, Eto 939, NW Drymos; 272.567, Lef 142, N Hortata; 274.761, Kar 280, SW Mouzaki

Anchusa officinalis

266.263, Pre 181, W Agia; 266.936, Pre 204, SO Skepasti; 267.326, Pre 219, Kanalli; 274.000, Art 245, SW Vourgareli; 275.207, Kar 297, NO Argithea

Anchusa undulata* subsp. *hybrida

265.833, Pre 162, Ammoudia; 267.016, Pre 207, N Myrsini; 267.132, Pre 211, NW Preveza; 267.866, Pre 242, N Mytikas; 268.576, Pre 265, S Thesprotiko; 268.685, Pre 271, S Thesprotiko; 269.851, Eto 912, NW Patriopoulo; 270.818, Art 207, NW Alykes; 271.556, Lef 110, Lefkas; 272.319, Lef 132, SW Drymonas; 272.352, Lef 134, SO Exanthia; 272.471, Lef 137, Karya; 272.758, Lef 147, Komilio; 273.045, Lef 156, SO Ag. Petro; 274.183, Art 252, SW Tetrakomo; 275.131, Kar 294, O Argithea

Anchusa undulata* subsp. *undulata

265.646, The 420, Plataria

Anchusella cretica

265.617, The 419, S Igoumenitsa; 265.937, Pre 167, N Ammoudia; 265.966, Pre 169, O Parga; 266.201, Pre 178, NW Anthousa; 266.348, Pre 184, OSO Ammoudia; 266.546, Pre 190, NO Kanallaki; 266.882, Pre 204, SO Skepasti; 267.688, Pre 232, Kassopi; 267.834, Pre 240, SW Louros; 267.959, Pre 243, SW Preveza; 268.147, Pre 250, NNW Louros; 268.796, Pre 274, N Thesprotiko; 268.863, Pre 277, Platania; 269.037, Pre 282, N Assos; 269.454, Eto 899, Komboti; 269.760, Eto 909, Floriada; 269.863, Eto 912, NW Patriopoulo; 270.121, Art 267, O Fotino; 270.393, Eto 930, O Loutro; 270.597, Art 196, NW Diasello; 273.154, Art 213, NO Arta; 273.560, Art 228, N Anemorrachi; 274.108, Art 249, SW Vourgareli; 274.286, Art 255, SW Tetrakomo; 274.404, Art 259, N Ano Kalandini; 274.865, Kar 286, N Platania

Andrachne telephioides

271.607, Lef 112, Lefkas

Andropogon distachyos

266.047, Pre 174, O Parga; 266.172, Pre 177, Anthousa; 266.541, Pre 190, NO Kanallaki; 270.336, Eto 926, O Anixiatiko; 273.034, Lef 155, SO Nikolis; 275.399, Lef 126, W Perigiali

Anemone pavonina

266.234, Pre 179, NW Anthousa; 266.952, Pre 205, SO Skepasti; 268.344, Pre 257, S Vrysoula

Anethum graveolens

270.065, Art 265, Fotino

Anogramma leptophylla

266.010, Pre 171, O Parga; 268.893, Pre 277, Platania; 269.997, Art 261, N Komboti

Anthemis

265.628, The 419, S Igoumenitsa

Anthemis altissima

275.318, Tri 454, O Trigonas

Anthemis arvensis subsp. arvensis

266.056, Pre 174, O Parga; 266.643, Pre 192, SO Loutsa; 266.686, Pre 194, SO Loutsa; 266.803, Pre 199, W Riza; 267.112, Pre 210, NW Preveza; 267.226, Pre 215, Archangelo; 267.289, Pre 217, N Nea Sinopi; 267.639, Pre 231, SW Kassopi; 267.919, Pre 242, N Mytikas; 267.988, Eto 945, S Preveza; 268.044, Eto 947, SSO Preveza; 268.441, Pre 260, O Louros; 268.654, Pre 269, S Petra; 268.698, Pre 271, S Thesprotiko; 269.138, Pre 285, NW Arta; 269.172, Pre 286, W Arta; 269.486, Eto 899, Komboti; 269.616, Eto 904, W Floriada; 270.809, Art 207, NW Alykes; 271.008, Eto 932, Amfilochia; 271.071, Eto 935, NO Amfilochia; 271.116, Eto 936, SO Sparto; 271.926, Lef 118, Lazarata; 272.263, Lef 129, NNW Nidri; 272.439, Lef 135, W Karya; 272.470, Lef 137, Karya; 273.175, Art 213, NO Arta; 273.285, Art 218, SW Ano Kalendini; 273.294, Art 219, NO Arta; 273.980, Art 244, SW Vourgareli; 274.125, Art 250, SW Vourgareli; 274.379, Art 258, N Ano Kalandini; 274.693, Kar 278, SW Mouzaki; 274.961, Kar 288, SW Platania

Anthemis arvensis subsp. incrassata

265.877, Pre 165, N Ammoudia; 266.507, Pre 189, NO Kanallaki; 267.045, Pre 208, O Myrsini; 267.223, Pre 215, Archangelo; 267.330, Pre 219, Kanalli; 267.782, Pre 237, W Louros; 268.138, Pre 250, NNW Louros; 268.285, Pre 254, SSO Vrysoula; 269.926, Art 260, N Komboti; 270.019, Art 262, W Fotino; 271.159, Eto 938, SO Drymos; 271.676, Eto 941, SW Peratia; 271.828, Lef 116, SSW Lefkas; 271.927, Lef 118, Lazarata; 272.617, Lef 144, S Hortata; 272.880, Lef 150, S Hortata; 273.498, Art 227, N Anemorrachi; 274.485, Tri 448, Pyli; 274.658, Kar 278, SW Mouzaki

Anthemis auriculata

266.242, Pre 179, NW Anthousa; 266.439, Pre 187, NW Kanallaki; 267.438, Pre 221, N Preveza; 267.638, Pre 231, SW Kassopi; 267.770, Pre 237, W Louros; 268.154, Pre 250, NNW Louros; 268.293, Pre 255, SSO Vrysoula; 268.818, Pre 275, N Thesprotiko; 268.837, Pre 277, Platania; 269.156, Pre 286, W Arta; 269.525, Eto 900, Komboti; 269.804, Eto 910, O Floriada; 270.137, Art 267, O Fotino; 271.798, Lef 115, S Lefkas; 272.097, Lef 125, S Lygia; 272.408, Lef 134, SO Exanthia

Anthemis chia

265.545, The 419, S Igoumenitsa; 265.680, The 421, Platania; 265.776, The 424, Syvota; 266.002, Pre 170, O Parga; 266.162, Pre 177, Anthousa; 266.571, Pre 191, NW Loutsa; 266.692, Pre 194, SO Loutsa; 266.892, Pre 204, SO Skepasti; 268.701, Pre 271, S Thesprotiko; 269.050, Pre 282, N Assos; 270.383, Eto 929, O Loutro; 270.449, Art 194, Petas; 270.821, Art 207, NW Alykes; 271.301, Lef 100, W Lefkas; 271.388, Lef 103, NO Ag. Nikitas; 272.974, Lef 152, S Hortata; 275.440, Lef 148, S Dragano

Anthemis cretica subsp. carpatica

275.079, Kar 292, O Argitheia

Anthemis pindicola

275.040, Kar 291, SW Platania

Anthemis tomentosa

266.801, Pre 199, W Riza; 271.531, Lef 109, Lefkas; 271.614, Eto 940, Lefkas; 272.057, Lef 123, S Lefkas; 272.677, Lef 145, O Komilio

Anthemis triumfettii

268.539, Pre 263, S Thesprotiko

Anthoxanthum aristatum

268.809, Pre 275, N Thesprotiko; 270.304, Eto 925, W Anixiatiko; 270.705, Art 203, SO Arta

Anthoxanthum odoratum

obs., Pre 240, SW Louros; 265.714, The 422, Platania; 265.744, The 423, Syvota; 265.974, Pre 169, O Parga; 266.051, Pre 174, O Parga; 266.444, Pre 188, NO Kanallaki; 266.850, Pre 202, SO Kanallaki; 267.255, Pre 216, SW Zalongo; 267.763, Pre 237, W Louros; 268.121, Eto 950, WSW Vonitsa; 268.191, Pre 251, NNW Louros; 268.340, Pre 257, S Vrysoula; 268.993, Pre 281, Assos; 269.643, Eto 905, W Floriada; 270.038, Art 263, W Fotino; 271.118, Eto 936, SO Sparto; 272.768, Lef 147, Komilio; 273.367, Art 220, NO Arta; 273.769, Art 236, W Mesounda; 273.813, Art 237, W Mesounda; 274.202, Art 252, SW Tetrakomo

Anthyllis hermanniae

266.520, Pre 190, NO Kanallaki; 266.741, Pre 196, SO Vrachos; 269.505, Eto 900, Komboti; 269.621, Eto 904, W Floriada; 270.379, Eto 929, O Loutro; 270.526, Art 194, Petas; 271.386, Lef 103, NO Ag. Nikitas; 271.566, Lef 110, Lefkas; 271.995, Lef 120, W Pigadisani; 272.553, Lef 142, N Hortata; 273.628, Art 230, N Anemorrachi

Anthyllis vulneraria subsp. bulgarica

269.087, Pre 283, N Assos; 273.323, Art 219, NO Arta; 273.744, Art 235, SO Athamani; 275.292, Tri 452, NW Orthovouni

Anthyllis vulneraria subsp. pindicola

266.101, Pre 175, Parga; 268.398, Pre 259, Vrysoula; 273.164, Art 213, NO Arta;
273.434, Art 224, O Vourgareli; 273.876, Art 239, W Mesounda; 274.012, Art 245, SW
Vourgareli; 274.958, Kar 288, SW Platania; 275.092, Kar 293, O Argithea

Anthyllis vulneraria subsp. rubriflora

266.268, Pre 181, W Agia; 266.982, Pre 206, SO Skepasti; 269.083, Pre 283, N Assos;
269.560, Eto 902, O Komboti; 269.965, Art 261, N Komboti; 270.566, Art 195, NW
Diasello; 270.687, Art 201, NW Klidi; 271.220, Lef 99, N Lefkas; 271.385, Lef 103, NO
Ag. Nikitas; 271.465, Lef 107, S Ag. Nikitas; 271.915, Lef 118, Lazarata; 271.984, Lef
120, W Pigadisani; 272.301, Lef 131, W Drymonas; 272.353, Lef 134, SO Exanthia;
272.720, Lef 146, NO Komilio; 273.543, Art 228, N Anemorrachi; 274.257, Art 253, SW
Tetrakomo; 274.415, Art 259, N Ano Kalandini

Aphanes arvensis

265.594, The 419, S Igoumenitsa; 269.800, Eto 910, O Floriada; 270.826, Art 207, NW
Alykes

Aphanes minutiflora

270.377, Eto 928, O Loutro

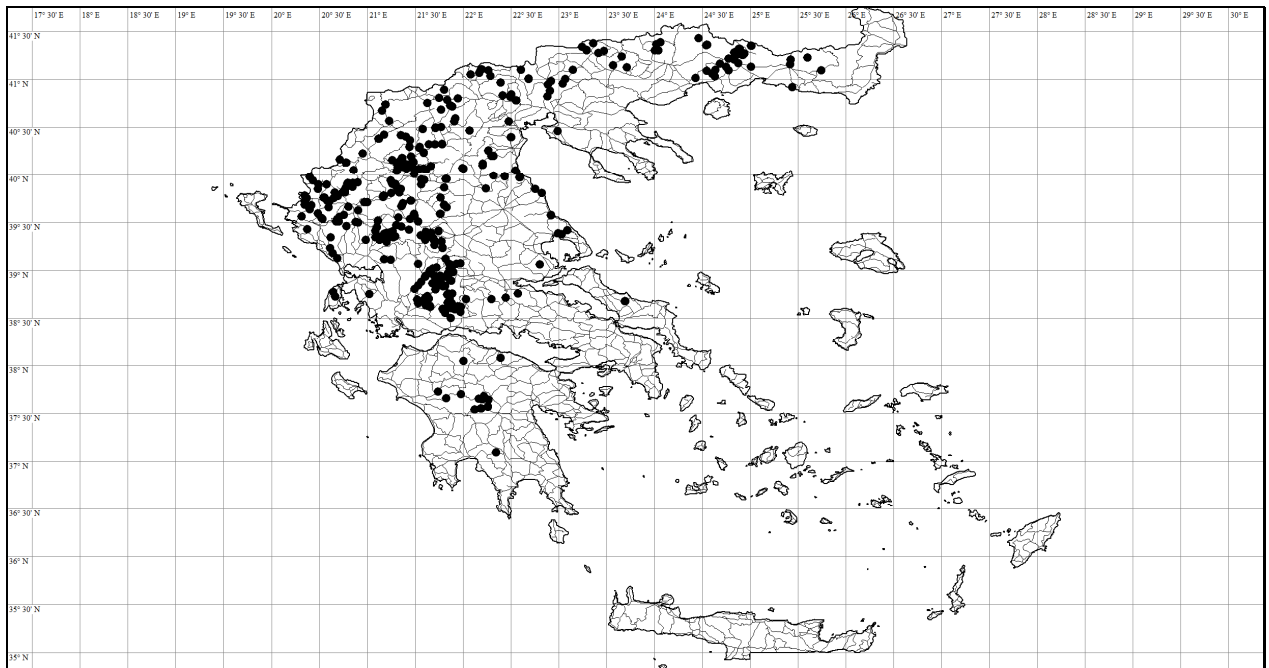
Arabidopsis thaliana

270.733, Art 204, SO Arta; 272.511, Lef 139, NO Hortata

Arabis glabra

275.037, Kar 291, SW Platania; 275.151, Kar 295, NO Argithea

Arabis sagittata



266.451, Pre 188, NO Kanallaki; 267.006, Pre 206, SO Skepasti; 267.722, Pre 235,
WSW Iouros; 269.779, Eto 909, Floriada; 269.849, Eto 912, NW Patriopoulo; 272.004,
Lef 121, W Pigadisani; 272.283, Lef 130, SO Karya; 273.376, Art 221, W Vourgareli;

273.626, Art 230, N Anemorrachi; 273.660, Art 231, S Athamani; 273.812, Art 237, W Mesounda; 273.973, Art 243, SW Vourgareli; 274.121, Art 249, SW Vourgareli; 274.178, Art 252, SW Tetrakomo; 274.429, Art 259, N Ano Kalandini; 274.781, Kar 280, SW Mouzaki; 274.956, Kar 288, SW Platania; 275.075, Kar 292, O Argithea; 275.145, Kar 294, O Argithea

Arabis verna

265.587, The 419, S Igoumenitsa; 266.254, Pre 180, Anthousa; 267.656, Pre 232, Kassopi; 268.392, Pre 259, Vrysoula; 269.846, Eto 911, NW Patriopoulo; 270.046, Art 264, Fotino; 271.054, Eto 934, NO Amfilochia; 272.340, Lef 133, SW Drymonas; 272.430, Lef 135, W Karya; 272.598, Lef 143, Hortata; 272.660, Lef 145, O Komilio; 272.869, Lef 150, S Hortata; 273.714, Art 234, SO Athamani; 274.331, Art 256, SW Tetrakomo; 274.980, Kar 288, SW Platania; 275.154, Kar 295, NO Argithea

Arbutus unedo

266.299, Pre 182, W Agia; 267.004, Pre 206, SO Skepasti; 270.088, Art 267, O Fotino; 270.656, Art 200, NW Klidi

Aremonia agrimonoides

273.793, Art 237, W Mesounda

Arenaria conferta subsp. serpentini

274.317, Art 256, SW Tetrakomo; 275.463, Art 256, SW Tetrakomo

Arenaria leptoclados

obs., Eto 945, S Preveza; 265.537, The 419, S Igoumenitsa; 265.605, The 419, S Igoumenitsa; 266.387, Pre 185, NO Loutsa; 266.425, Pre 187, NW Kanallaki; 266.490, Pre 189, NO Kanallaki; 267.764, Pre 237, W Louros; 268.220, Pre 252, NNW Louros; 268.462, Pre 261, ONO Louros; 268.697, Pre 271, S Thesprotiko; 268.869, Pre 277, Platania; 268.992, Pre 281, Assos; 269.663, Eto 905, W Floriada; 269.783, Eto 909, Floriada; 269.789, Eto 910, O Floriada; 269.847, Eto 911, NW Patriopoulo; 269.958, Art 260, N Komboti; 270.186, Eto 922, S Menidi; 270.726, Art 204, SO Arta; 270.919, Art 211, Peranthi; 271.069, Eto 935, NO Amfilochia; 271.101, Eto 936, SO Sparto; 271.558, Lef 110, Lefkas; 271.965, Lef 119, SW Pigadisani; 272.358, Lef 134, SO Exanthia; 272.594, Lef 143, Hortata; 273.147, Art 213, NO Arta; 273.388, Art 221, W Vourgareli; 273.565, Art 228, N Anemorrachi; 273.835, Art 238, W Mesounda; 274.038, Art 246, SW Vourgareli; 274.353, Art 258, N Ano Kalandini; 274.521, Tri 449, O Pyli

Arenaria leucadia

271.521, Lef 109, Lefkas

Arenaria serpyllifolia

265.789, Pre 162, Ammoudia; 266.031, Pre 173, O Parga; 266.274, Pre 181, W Agia; 266.827, Pre 201, SO Kanallaki; 266.893, Pre 204, SO Skepasti; 267.253, Pre 216, SW Zalongo; 267.439, Pre 221, N Preveza; 268.012, Eto 945, S Preveza; 268.929, Pre 279, S Assos; 269.518, Eto 900, Komboti; 270.660, Art 200, NW Klidi; 270.697, Art 203, SO Arta; 270.996, Eto 932, Amfilochia; 271.567, Lef 110, Lefkas; 272.468, Lef 137, Karya; 272.541, Lef 141, NO Hortata; 272.707, Lef 145, O Komilio; 272.813, Lef

149, S Athani; 272.972, Lef 152, S Hortata; 273.083, Lef 156, SO Ag. Petro; 273.710, Art 233, SO Athamani; 275.047, Kar 291, SW Platania; 275.062, Kar 292, O Argithea; 275.107, Kar 293, O Argithea; 275.185, Kar 296, NO Argithea; 275.426, Lef 137, Karya; 275.427, Art 246, SW Vourgareli

Aristolochia rotunda

265.849, Pre 163, Ammoudia; 266.765, Pre 197, N Riza; 270.771, Art 205, SO Arta; 271.904, Lef 118, Lazarata; 272.327, Lef 132, SW Drymonas; 272.431, Lef 135, W Karya; 275.327, Tri 455, WNW Koridallou

Armeria canescens

272.480, Lef 138, W Enklouvi

Arrhenatherum elatius

272.282, Lef 130, SO Karya

Arthrocnemum

269.276, Art 191, N Koronisia

Arthrocnemum macrostachyum

269.284, Art 191, N Koronisia; 269.289, Art 192, NW Koronisia; 270.791, Art 206, Alykes; 271.554, Lef 110, Lefkas; 271.628, Eto 940, Lefkas

Arum italicum

obs., Pre 227, NO Preveza; 265.864, Pre 164, Ammoudia; 266.026, Pre 172, OSO Parga; 266.480, Pre 189, NO Kanallaki; 266.972, Pre 205, SO Skepasti; 267.189, Pre 213, SO Kastrosikia; 267.546, Pre 226, N Preveza

Arum maculatum

270.358, Eto 927, Loutro

Asperula arvensis

273.201, Art 214, NO Arta

Asphodelus fistulosus

265.598, The 419, S Igoumenitsa; 266.682, Pre 194, SO Loutsa; 267.318, Pre 218, O Nea Sinopi; 267.332, Pre 219, Kanalli; 268.600, Pre 266, SO Stefani; 268.803, Pre 274, N Thesprotiko; 268.867, Pre 277, Platania; 270.965, Eto 931, N Amfilochia; 271.055, Eto 934, NO Amfilochia

Asplenium ceterach

265.703, The 422, Platania; 266.455, Pre 188, NO Kanallaki; 267.685, Pre 232, Kassopi; 268.363, Pre 258, S Vrysoula; 268.397, Pre 259, Vrysoula; 268.894, Pre 277, Platania; 270.057, Art 265, Fotino; 270.938, Art 211, Peranthi; 272.331, Lef 132, SW Drymonas; 273.504, Art 227, N Anemorrachi

Asplenium onopteris

268.396, Pre 259, Vrysoula; 268.902, Pre 278, SO Nikolitsa; 269.021, Pre 281, Assos; 270.105, Art 267, O Fotino; 270.347, Eto 927, Loutro; 273.264, Art 218, SW Ano Kalendini; 273.344, Art 219, NO Arta; 273.506, Art 227, N Anemorrachi; 273.679, Art 231, S Athamani

Asplenium trichomanes

270.045, Art 264, Fotino; 270.102, Art 267, O Fotino; 270.348, Eto 927, Loutro; 273.460, Art 225, O Kypseli

Asterolinon linum-stellatum

obs., Eto 906, W Floriada; 265.889, Pre 166, N Ammoudia; 266.265, Pre 181, W Agia; 267.347, Pre 219, Kanalli; 272.458, Lef 136, SW Karya; 273.437, Art 224, O Vourgareli

Astragalus depressus

275.133, Kar 294, O Argithea

Astragalus hamosus obs., Pre 169, O Parga; 265.566, The 419, S Igoumenitsa; 265.601, The 419, S Igoumenitsa; 265.908, Pre 166, N Ammoudia; 266.193, Pre 178, NW Anthousa; 267.121, Pre 210, NW Preveza; 267.195, Pre 214, SO Kastrosikia; 267.244, Pre 216, SW Zalongo; 267.601, Pre 231, SW Kassopi; 267.948, Pre 243, SW Preveza; 268.405, Pre 259, Vrysoula; 268.434, Pre 260, O Louros; 269.568, Eto 902, O Komboti; 269.874, Eto 912, NW Patriopoulo; 270.009, Art 262, W Fotino; 270.181, Eto 922, S Menidi; 270.445, Art 194, Petas; 270.565, Art 195, NW Diasello; 270.909, Art 210, Peranthi; 271.001, Eto 932, Amfilochia; 271.085, Eto 935, NO Amfilochia; 271.289, Lef 100, W Lefkas; 271.829, Lef 116, SSW Lefkas; 272.546, Lef 141, NO Hortata; 272.678, Lef 145, O Komilio; 272.882, Lef 150, S Hortata

Astragalus monspessulanus

266.533, Pre 190, NO Kanallaki; 266.974, Pre 205, SO Skepasti

Astragalus pelecinus

265.541, The 419, S Igoumenitsa; 266.177, Pre 178, NW Anthousa; 266.250, Pre 180, Anthousa; 267.754, Pre 236, W Louros; 268.596, Pre 266, SO Stefani

Asyneuma limonifolium

271.428, Lef 105, SSW Ag. Nikitas; 272.300, Lef 131, W Drymonas; 272.575, Lef 142, N Hortata; 272.724, Lef 146, NO Komilio

Aubrieta deltoidea

275.169, Kar 296, NO Argithea

Aurinia saxatilis subsp. orientalis

265.954, Pre 168, N Ammoudia; 266.034, Pre 173, O Parga; 266.944, Pre 204, SO Skepasti; 267.643, Pre 231, SW Kassopi; 268.188, Pre 251, NNW Louros; 268.389, Pre 259, Vrysoula; 268.481, Pre 261, ONO Louros; 271.930, Lef 118, Lazarata; 272.148, Lef 126, W Perigiali; 272.286, Lef 130, SO Karya; 272.322, Lef 132, SW Drymonas; 272.392, Lef 134, SO Exanthia; 272.584, Lef 143, Hortata; 272.657, Lef 145, O Komilio; 272.831, Lef 150, S Hortata; 273.738, Art 235, SO Athamani; 273.870,

Art 239, W Mesounda; 274.486, Tri 448, Pyli; 274.592, Kar 275, S Mouzaki; 274.824, Kar 283, SW Mouzaki; 274.928, Kar 287, Platania; 275.254, Tri 450, W Kalambaka; 275.469, Tri 448, Pyli

Avena barbata

265.586, The 419, S Igoumenitsa; 265.723, The 423, Syvota; 265.801, Pre 162, Ammoudia; 265.929, Pre 167, N Ammoudia; 266.093, Pre 175, Parga; 266.369, Pre 185, NO Loutsa; 266.694, Pre 194, SO Loutsa; 266.903, Pre 204, SO Skepasti; 267.286, Pre 217, N Nea Sinopi; 267.494, Pre 223, Nikopolis; 267.600, Pre 231, SW Kassopi; 267.905, Pre 242, N Mytikas; 268.003, Eto 945, S Preveza; 268.133, Pre 250, NNW Louros; 268.407, Pre 259, Vrysoula; 268.450, Pre 260, O Louros; 268.815, Pre 275, N Thesprotiko; 268.847, Pre 277, Platania; 269.110, Pre 285, NW Arta; 269.202, Art 187, W Arta; 269.377, Eto 896, Menidi; 269.611, Eto 904, W Floriada; 269.859, Eto 912, NW Patriopoulou; 269.922, Art 260, N Komboti; 270.245, Eto 923, S Menidi; 270.440, Art 194, Petas; 270.671, Art 201, NW Klidi; 270.722, Art 204, SO Arta; 271.110, Eto 936, SO Sparto; 271.222, Lef 099, W Lefkas; 272.385, Lef 134, SO Exanthia; 272.616, Lef 144, S Hortata; 272.926, Lef 151, S Hortata; 273.167, Art 213, NO Arta; 273.303, Art 219, NO Arta; 273.635, Art 230, N Anemorrachi; 274.173, Art 251, SW Vourgareli; 274.227, Art 252, SW Tetrakomo; 274.416, Art 259, N Ano Kalandini; 274.538, Tri 449, O Pyli; 274.950, Kar 288, SW Platania; 275.223, Kar 298, NO Argitheia

Avena byzantina

265.810, Pre 162, Ammoudia

Avena sativa subsp. sativa

269.020, Pre 281, Assos

Avena sterilis subsp. ludoviciana

267.628, Pre 231, SW Kassopi; 269.914, Art 260, N Komboti; 272.704, Lef 145, O Komilio

Avena sterilis subsp. sterilis

266.493, Pre 189, NO Kanallaki; 266.582, Pre 191, NW Loutsa; 266.603, Pre 191, NW Loutsa; 266.726, Pre 195, S Vrachos; 267.099, Pre 210, NW Preveza; 267.245, Pre 216, SW Zalongo; 267.412, Pre 220, N Preveza; 267.490, Pre 223, Nikopolis; 267.953, Pre 243, SW Preveza; 267.979, Eto 945, S Preveza; 268.051, Eto 947, SSO Preveza; 268.620, Pre 267, SO Stefani; 268.766, Pre 272, S Thesprotiko; 269.117, Pre 285, NW Arta; 269.239, Art 189, N Koronisia; 269.397, Eto 898, N Menidi; 269.444, Eto 899, Komboti; 269.474, Eto 899, Komboti; 270.446, Art 194, Petas; 270.847, Art 208, NW Alykes; 270.983, Eto 931, N Amfilochia; 271.150, Eto 937, Loutraki; 271.489, Lef 108, Lefkas; 271.584, Lef 111, Lefkas; 271.747, Lef 114, S Lefkas; 272.076, Lef 124, S Lefkas; 272.369, Lef 134, SO Exanthia; 272.913, Lef 151, S Hortata; 273.158, Art 213, NO Arta; 273.325, Art 219, NO Arta; 273.452, Art 225, O Kypseli; 273.989, Art 244, SW Vourgareli; 274.059, Art 247, SW Vourgareli; 274.260, Art 254, SW Tetrakomo; 274.481, Tri 447, Pyli; 274.547, Tri 449, O Pyli; 274.654, Kar 278, SW Mouzaki; 274.884, Kar 286, N Platania; 275.367, Ioa 1054, WSW Votonosi

Avenula pubescens

266.245, Pre 180, Anthousa; 267.686, Pre 232, Kassopi; 269.067, Pre 282, N Assos; 270.577, Art 195, NW Diasello; 270.667, Art 201, NW Klidi; 272.475, Lef 137, Karya; 273.410, Art 222, W Vourgareli

Ballota acetabulosa

274.851, Kar 286, N Platania

Ballota nigra subsp. uncinata

274.453, Tri 447, Pyli

Barbarea vulgaris

273.762, Art 236, W Mesounda

Bellardia latifolia

obs., Pre 281, Assos; obs., Pre 258, S Vrysoula; obs., Pre 240, SW Louros; obs., Pre 207, N Myrsini; obs., Pre 204, SO Skepasti; obs., Pre 170, O Parga; obs., Pre 167, N Ammoudia; 265.803, Pre 162, Ammoudia; 266.226, Pre 178, NW Anthousa; 266.965, Pre 205, SO Skepasti; 267.230, Pre 216, SW Zalongo; 267.502, Pre 224, NO Nikopolis; 267.795, Pre 238, Oropos; 268.242, Pre 253, NNW Louros; 268.926, Pre 279, S Assos; 269.028, Pre 281, Assos; 269.666, Eto 905, W Floriada; 269.763, Eto 909, Floriada; 269.818, Eto 911, NW Patriopoulo; 269.975, Art 261, N Komboti; 270.538, Art 195, NW Diasello; 272.498, Lef 139, NO Hortata; 273.146, Art 213, NO Arta; 273.230, Art 215, SW Ano Kalendini; 273.441, Art 224, O Vourgareli; 273.524, Art 228, N Anemorrachi; 273.772, Art 236, W Mesounda; 274.235, Art 253, SW Tetrakomo; 274.970, Kar 288, SW Platania; 275.041, Kar 291, SW Platania; 275.212, Kar 297, NO Argithea

Bellardia trixago

obs., Pre 237, W Louros; obs., Pre 229, NO Preveza; 266.339, Pre 183, ONO Ammoudia; 267.066, Pre 209, SO Myrsini; 267.270, Pre 217, N Nea Sinopi; 267.537, Pre 226, N Preveza; 267.726, Pre 235, WSW Louros; 268.069, Eto 948, SSO Preveza; 268.129, Pre 250, NNW Louros; 268.483, Pre 261, ONO Louros; 269.398, Eto 898, N Menidi; 270.078, Art 266, O Fotino; 270.281, Eto 925, W Anixiatiko; 271.196, Eto 939, NW Drymos; 271.280, Lef 099, W Lefkas; 271.328, Lef 101, SW Tsoukalades; 271.550, Lef 110, Lefkas; 271.808, Lef 115, S Lefkas; 271.875, Lef 118, Lazarata; 272.235, Lef 128, WNW Nidri; 272.363, Lef 134, SO Exanthia; 272.631, Lef 144, S Hortata; 272.935, Lef 151, S Hortata; 273.043, Lef 156, SO Ag. Petro; 274.120, Art 249, SW Vourgareli; 274.665, Kar 278, SW Mouzaki

Bellardia viscosa

obs., Eto 950, WSW Vonitsa; obs., Pre 237, W Louros; obs., Pre 229, NO Preveza; 265.685, The 421, Platania; 265.868, Pre 165, N Ammoudia; 266.804, Pre 199, W Riza; 266.814, Pre 200, Ammoudia; 267.067, Pre 209, SO Myrsini; 267.405, Pre 220, N Preveza; 267.540, Pre 226, N Preveza; 267.727, Pre 235, WSW Louros; 267.815, Pre 240, SW Louros; 267.971, Eto 945, S Preveza; 268.042, Eto 947, SSO Preveza; 268.484, Pre 261, ONO Louros; 268.658, Pre 270, Strongyli; 269.264, Art 190, N Koronisia; 269.394, Eto 897, NW Menidi; 269.514, Eto 900, Komboti; 270.108, Art 267, O Fotino; 270.288, Eto 925, W Anixiatiko; 270.378, Eto 929, O Loutro; 270.751, Art 205, SO Arta; 270.875, Art 209, Kommeno; 270.973, Eto 931, N Amfilochia; 271.169,

Eto 938, SO Drymos; 271.277, Lef 099, W Lefkas; 271.363, Lef 102, NO Ag. Nikitas; 271.498, Lef 108, Lefkas; 271.681, Eto 942, SW Peratia; 271.806, Lef 115, S Lefkas; 271.920, Lef 118, Lazarata; 272.139, Lef 125, S Lygia; 272.630, Lef 144, S Hortata; 272.840, Lef 150, S Hortata; 273.042, Lef 156, SO Ag. Petro; 273.372, Art 220, NO Arta; 274.118, Art 249, SW Vourgareli; 274.532, Tri 449, O Pyli; 274.651, Kar 278, SW Mouzaki

Bellevalia dubia

267.712, Pre 234, Zalongo

Bellis annua

270.766, Art 205, SO Arta; 270.773, Art 205, SO Arta; 270.842, Art 208, NW Alykes; 272.089, Lef 124, S Lefkas; 273.343, Art 219, NO Arta

Bellis perennis

obs., Pre 207, N Myrsini; obs., Pre 169, O Parga; 265.645, The 420, Platania; 265.843, Pre 163, Ammoudia; 266.216, Pre 178, NW Anthousa; 266.504, Pre 189, NO Kanallaki; 266.976, Pre 205, SO Skepasti; 267.558, Pre 227, NO Preveza; 267.653, Pre 232, Kassopi; 268.112, Eto 950, WSW Vonitsa; 268.402, Pre 259, Vrysoula; 268.834, Pre 276, N Thesprotiko; 268.908, Pre 278, SO Nikolitsa; 269.056, Pre 282, N Assos; 269.371, Eto 896, Menidi; 269.690, Eto 906, W Floriada; 269.821, Eto 911, NW Patriopoulo; 270.120, Art 267, O Fotino; 270.534, Art 195, NW Diasello; 271.901, Lef 118, Lazarata; 272.524, Lef 140, NO Hortata; 273.256, Art 217, SW Ano Kalendini; 273.370, Art 220, NO Arta; 273.387, Art 221, W Vourgareli; 273.616, Art 229, N Anemorrachi; 273.661, Art 231, S Athamani; 273.806, Art 237, W Mesounda; 274.240, Art 253, SW Tetrakomo; 274.794, Kar 280, SW Mouzaki; 274.894, Kar 286, N Platania; 275.033, Kar 290, SW Platania; 275.091, Kar 292, O Argitheia

Berteroa mutabilis

266.341, Pre 184, OSO Ammoudia

Berula erecta

274.459, Tri 447, Pyli

Beta vulgaris subsp. maritima

271.636, Eto 940, Lefkas; 272.050, Lef 123, S Lefkas

Bifora radians

268.418, Pre 260, O Louros; 274.043, Art 246, SW Vourgareli

Bifora testiculata

270.637, Art 198, WNW Diasello

Biscutella didyma

obs., Pre 167, N Ammoudia; obs., The 423, Syvota; 265.709, The 422, Platania; 265.884, Pre 166, N Ammoudia; 266.280, Pre 181, W Agia; 266.336, Pre 183, ONO Ammoudia; 266.576, Pre 191, NW Loutsa; 266.825, Pre 201, SO Kanallaki; 267.062,

Pre 209, SO Myrsini; 268.149, Pre 250, NNW Louros; 268.585, Pre 266, SO Stefani; 272.744, Lef 146, NO Komilio; 272.939, Lef 151, S Hortata

Bituminaria bituminosa

obs., Pre 207, N Myrsini; obs., Pre 191, NW Loutsa; obs., Pre 185, NO Loutsa; obs., Pre 174, O Parga; obs., Pre 173, O Parga; obs., Pre 168, N Ammoudia; 265.612, The 419, S Igoumenitsa; 265.902, Pre 166, N Ammoudia; 266.625, Pre 191, NW Loutsa; 266.940, Pre 204, SO Skepasti; 267.149, Pre 211, NW Preveza; 267.384, Pre 220, N Preveza; 268.485, Pre 261, ONO Louros; 268.750, Pre 272, S Thesprotiko; 268.956, Pre 280, S Assos; 269.447, Eto 899, Komboti; 270.029, Art 263, W Fotino; 270.459, Art 194, Petas; 270.993, Eto 932, Amfilochia; 271.132, Eto 937, Loutraki; 271.240, Lef 099, W Lefkas; 271.606, Lef 112, Lefkas; 271.752, Lef 114, S Lefkas; 272.156, Lef 126, W Perigiali; 272.586, Lef 143, Hortata; 273.048, Lef 156, SO Ag. Petro; 273.361, Art 220, NO Arta; 273.633, Art 230, N Anemorrachi; 273.917, Art 242, SW Vourgareli; 274.262, Art 254, SW Tetrakomo; 274.960, Kar 288, SW Platania

Blackstonia perfoliata

265.751, The 423, Syvota; 265.960, Pre 168, N Ammoudia; 266.305, Pre 183, ONO Ammoudia; 266.750, Pre 196, SO Vrachos; 268.264, Pre 254, SSO Vrysoula; 269.510, Eto 900, Komboti; 269.993, Art 261, N Komboti; 270.213, Eto 922, S Menidi; 270.296, Eto 925, W Anixiatiko; 270.873, Art 209, Kommeno; 271.175, Eto 938, SO Drymos; 271.242, Lef 099, W Lefkas; 271.544, Lef 110, Lefkas; 271.765, Lef 114, S Lefkas; 272.075, Lef 123, S Lefkas; 272.216, Lef 128, WNW Nidri; 272.310, Lef 131, W Drymonas; 272.723, Lef 146, NO Komilio; 272.977, Lef 152, S Hortata; 273.052, Lef 156, SO Ag. Petro; 273.120, Art 213, NO Arta; 273.328, Art 219, NO Arta; 273.491, Art 226, W Kypseli; 273.970, Art 243, SW Vourgareli; 274.157, Art 251, SW Vourgareli; 274.809, Kar 281, SW Mouzaki

Bolboschoenus maritimus

265.822, Pre 162, Ammoudia; 268.299, Pre 255, SSO Vrysoula; 268.606, Pre 267, SO Stefani; 270.260, Eto 924, Anixiatiko; 270.795, Art 206, Alykes

Borago officinalis

265.767, The 424, Syvota; 271.731, Lef 113, Tsoukalades; 272.028, Lef 122, S Lefkas

Bothriochloa ischaemum

266.306, Pre 183, ONO Ammoudia

Brachypodium distachyon

265.535, The 419, S Igoumenitsa; 265.819, Pre 162, Ammoudia; 266.065, Pre 174, O Parga; 266.078, Pre 174, O Parga; 266.091, Pre 175, Parga; 266.701, Pre 194, SO Loutsa; 267.082, Pre 210, NW Preveza; 267.844, Pre 240, SW Louros; 268.558, Pre 264, S Thesprotiko; 269.265, Art 190, N Koronisia; 269.509, Eto 900, Komboti; 269.601, Eto 904, W Floriada; 269.933, Art 260, N Komboti; 270.223, Eto 922, S Menidi; 270.435, Art 194, Petas; 270.910, Art 210, Peranthi; 271.028, Eto 933, NO Amfilochia; 271.130, Eto 937, Loutraki; 271.262, Lef 099, W Lefkas; 271.393, Lef 103, NO Ag. Nikitas; 271.454, Lef 107, S Ag. Nikitas; 271.753, Lef 114, S Lefkas; 272.153, Lef 126, W Perigiali; 272.165, Lef 126, W Perigiali; 272.242, Lef 128, WNW Nidri; 272.750, Lef

147, Komilio; 272.793, Lef 149, S Athani; 272.929, Lef 151, S Hortata; 273.040, Lef 156, SO Ag. Petro; 273.193, Art 214, NO Arta; 273.229, Art 215, SW Ano Kalendini; 273.305, Art 219, NO Arta; 273.979, Art 244, SW Vourgareli; 274.300, Art 255, SW Tetrakomo; 275.277, Tri 451, SO Orthovouni; 275.340, Ioa 1052, WSW Metsovo; 275.391, Art 213, NO Arta

Brachypodium pinnatum

268.924, Pre 278, SO Nikolitsa; 269.075, Pre 282, N Assos; 269.081, Pre 283, N Assos; 273.637, Art 230, N Anemorrachi; 273.639, Art 231, S Athamani; 273.840, Art 238, W Mesounda; 274.187, Art 252, SW Tetrakomo; 275.015, Kar 289, SW Platania; 275.136, Kar 294, O Argitheia

Brachypodium sylvaticum

265.961, Pre 168, N Ammoudia; 268.938, Pre 279, S Assos; 273.379, Art 221, W Vourgareli; 274.171, Art 251, SW Vourgareli; 274.206, Art 252, SW Tetrakomo; 274.735, Kar 279, SW Mouzaki

Brassica nigra

265.812, Pre 162, Ammoudia; 266.276, Pre 181, W Agia; 267.352, Pre 219, Kanalli; 268.410, Pre 260, O Louros; 268.479, Pre 261, ONO Louros; 268.554, Pre 263, S Thesprotiko; 268.555, Pre 263, S Thesprotiko; 269.119, Pre 285, NW Arta; 269.295, Art 192, NW Koronisia; 269.998, Art 262, W Fotino; 271.955, Lef 119, SW Pigadisani; 272.944, Lef 151, S Hortata

Brassicaceae

271.377, Lef 103, NO Ag. Nikitas

Briza maxima

obs., Pre 275, N Thesprotiko; obs., Pre 259, Vrysoula; obs., Pre 258, S Vrysoula; obs., Pre 254, SSO Vrysoula; obs., Eto 950, WSW Vonitsa; obs., Eto 947, SSO Preveza; obs., Eto 945, S Preveza; obs., Pre 240, SW Louros; obs., Pre 229, NO Preveza; obs., Pre 223, Nikopolis; obs., Pre 191, NW Loutsa; obs., The 423, Syvota; 265.549, The 419, S Igoumenitsa; 265.988, Pre 169, O Parga; 266.148, Pre 176, NW Parga; 266.283, Pre 181, W Agia; 266.445, Pre 188, NO Kanallaki; 266.596, Pre 191, NW Loutsa; 266.729, Pre 195, S Vrachos; 267.058, Pre 209, SO Myrsini; 267.080, Pre 210, NW Preveza; 267.314, Pre 218, O Nea Sinopi; 267.401, Pre 220, N Preveza; 267.879, Pre 242, N Mytikas; 268.252, Pre 253, NNW Louros; 268.480, Pre 261, ONO Louros; 268.788, Pre 274, N Thesprotiko; 268.843, Pre 277, Platania; 268.997, Pre 281, Assos; 269.113, Pre 285, NW Arta; 269.280, Art 191, N Koronisia; 269.385, Eto 897, NW Menidi; 269.425, Eto 899, Komboti; 269.607, Eto 904, W Floriada; 269.920, Art 260, N Komboti; 270.249, Eto 923, S Menidi; 270.922, Art 211, Peranthi; 271.047, Eto 934, NO Amfilochia; 271.161, Eto 938, SO Drymos; 271.265, Lef 099, W Lefkas; 271.466, Lef 107, S Ag. Nikitas; 271.495, Lef 108, Lefkas; 271.767, Lef 114, S Lefkas; 271.876, Lef 118, Lazarata; 272.376, Lef 134, SO Exanthia; 272.661, Lef 145, O Komilio; 272.937, Lef 151, S Hortata; 273.295, Art 219, NO Arta; 273.455, Art 225, O Kypseli; 274.073, Art 247, SW Vourgareli; 274.229, Art 252, SW Tetrakomo; 274.812, Kar 281, SW Mouzaki

Briza minor

265.804, Pre 162, Ammoudia; 267.337, Pre 219, Kanalli; 267.538, Pre 226, N Preveza; 268.561, Pre 264, S Thesprotiko; 268.725, Pre 271, S Thesprotiko; 269.226, Art 189, N Koronisia; 269.940, Art 260, N Komboti; 270.214, Eto 922, S Menidi; 270.300, Eto 925, W Anixiatiko; 270.316, Eto 926, O Anixiatiko; 271.494, Lef 108, Lefkas; 271.821, Lef 116, SSW Lefkas; 272.047, Lef 122, S Lefkas; 272.995, Lef 153, S Manasi

Bromus

274.559, Kar 274, N Mouzaki

Bromus alopecuroides

265.560, The 419, S Igoumenitsa; 265.932, Pre 167, N Ammoudia; 266.075, Pre 174, O Parga; 267.036, Pre 208, O Myrsini; 267.252, Pre 216, SW Zalongo; 267.479, Pre 223, Nikopolis; 268.666, Pre 271, S Thesprotiko; 268.881, Pre 277, Platania; 269.576, Eto 902, O Komboti; 270.428, Art 194, Petas; 270.516, Art 194, Petas; 271.066, Eto 935, NO Amfilochia; 271.625, Eto 940, Lefkas; 271.717, Eto 944, Plagia; 272.425, Lef 135, W Karya; 272.488, Lef 138, W Enklouvi; 273.257, Art 217, SW Ano Kalendini; 275.407, Lef 150, S Hortata

Bromus arvensis

274.154, Art 251, SW Vourgareli

Bromus commutatus subsp. neglectus

272.540, Lef 141, NO Hortata; 273.076, Lef 156, SO Ag. Petro

Bromus diandrus

265.664, The 420, Platania; 266.124, Pre 175, Parga; 266.389, Pre 185, NO Loutsa; 266.655, Pre 192, SO Loutsa; 267.092, Pre 210, NW Preveza; 267.371, Pre 220, N Preveza; 267.784, Pre 237, W Louros; 267.843, Pre 240, SW Louros; 268.157, Pre 250, NNW Louros; 268.275, Pre 254, SSO Vrysoula; 268.460, Pre 260, O Louros; 268.730, Pre 271, S Thesprotiko; 269.198, Art 187, W Arta; 269.426, Eto 899, Komboti; 270.032, Art 263, W Fotino; 270.277, Eto 925, W Anixiatiko; 271.208, Eto 939, NW Drymos

Bromus hordeaceus

obs., Eto 909, Floriada; obs., Art 193, NW Koronisia; obs., Pre 254, SSO Vrysoula; obs., Pre 187, NW Kanallaki; 266.552, Pre 190, NO Kanallaki; 267.774, Pre 237, W Louros; 269.019, Pre 281, Assos; 269.747, Eto 908, W Floriada; 270.015, Art 262, W Fotino; 270.274, Eto 924, Anixiatiko; 271.445, Lef 106, SSW Ag. Nikitas; 271.797, Lef 115, S Lefkas; 272.607, Lef 144, S Hortata; 273.184, Art 214, NO Arta; 273.333, Art 219, NO Arta; 273.829, Art 238, W Mesounda; 274.061, Art 247, SW Vourgareli; 274.526, Tri 449, O Pyli; 274.954, Kar 288, SW Platania; 275.358, loa 1053, W Votonosi

Bromus hordeaceus subsp. hordeaceus

265.593, The 419, S Igoumenitsa; 265.721, The 423, Syvota; 266.149, Pre 176, NW Parga; 266.790, Pre 198, N Riza; 266.890, Pre 204, SO Skepasti; 267.225, Pre 215, Archangelo; 267.402, Pre 220, N Preveza; 267.557, Pre 227, NO Preveza; 267.833, Pre 240, SW Louros; 267.883, Pre 242, N Mytikas; 268.656, Pre 269, S Petra; 269.196, Art 187, W Arta; 269.261, Art 190, N Koronisia; 269.434, Eto 899, Komboti;

269.655, Eto 905, W Floriada; 270.333, Eto 926, O Anixiatiko; 270.541, Art 195, NW Diasello; 270.717, Art 204, SO Arta; 270.889, Art 209, Kommeno; 271.964, Lef 119, SW Pigadisani; 272.510, Lef 139, NO Hortata; 272.839, Lef 150, S Hortata; 273.276, Art 218, SW Ano Kalendini; 273.501, Art 227, N Anemorrachi; 274.228, Art 252, SW Tetrakomo; 274.279, Art 255, SW Tetrakomo; 275.008, Kar 289, SW Platania; 275.060, Kar 292, O Argitheia

Bromus hordeaceus subsp. mediterraneus

266.386, Pre 185, NO Loutsa; 268.175, Pre 250, NNW Louros; 268.476, Pre 261, ONO Louros; 269.034, Pre 281, Assos; 272.956, Lef 152, S Hortata; 273.578, Art 228, N Anemorrachi; 273.850, Art 238, W Mesounda; 274.509, Tri 448, Pyli; 274.698, Kar 278, SW Mouzaki; 274.944, Kar 287, Pllatania

Bromus intermedius

267.449, Pre 222, Nikopolis; 272.241, Lef 128, WNW Nidri; 272.752, Lef 147, Komilio; 274.208, Art 252, SW Tetrakomo; 274.351, Art 258, N Ano Kalandini; 274.846, Kar 285, NO Platania; 274.945, Kar 287, Pllatania; 274.979, Kar 288, SW Platania; 275.055, Kar 291, SW Platania; 275.174, Kar 296, NO Argitheia; 275.306, Tri 453, OSO Trigonas

Bromus lanceolatus

272.158, Lef 126, W Perigiali

Bromus madritensis

268.689, Pre 271, S Thesprotiko; 269.210, Art 188, SW Arta; 270.612, Art 196, NW Diasello; 272.695, Lef 145, O Komilio; 274.293, Art 255, SW Tetrakomo; 275.361, loa 1053, W Votonosi; 275.478, Pre 175, Parga

Bromus rigidus

265.722, The 423, Syvota; 265.815, Pre 162, Ammoudia; 266.458, Pre 188, NO Kanallaki; 266.794, Pre 198, N Riza; 267.917, Pre 242, N Mytikas; 269.171, Pre 286, W arta; 275.108, Kar 293, O Argitheia

Bromus rubens

265.657, The 420, Platania; 265.742, The 423, Syvota; 266.003, Pre 170, O Parga; 266.092, Pre 175, Parga; 266.697, Pre 194, SO Loutsa; 267.571, Pre 228, NO Preveza; 267.927, Pre 242, N Mytikas; 267.962, Pre 243, SW Preveza; 268.321, Pre 256, Vrysoula; 268.472, Pre 261, ONO Louros; 269.662, Eto 905, W Floriada; 270.999, Eto 932, Amfilochia; 271.152, Eto 937, Loutraki; 271.297, Lef 100, W Lefkas; 271.346, Lef 101, SW Tsoukalades; 271.724, Eto 944, Plagia; 271.814, Lef 115, S Lefkas; 272.236, Lef 128, WNW Nidri; 272.390, Lef 134, SO Exanthia; 272.783, Lef 148, S Dragano; 273.142, Art 213, NO Arta; 273.181, Art 214, NO Arta; 273.839, Art 238, W Mesounda; 273.912, Art 242, SW Vourgareli; 274.175, Art 251, SW Vourgareli; 274.826, Kar 283, SW Mouzaki

Bromus scoparius

266.485, Pre 189, NO Kanallaki; 266.575, Pre 191, NW Loutsa; 266.591, Pre 191, NW Loutsa; 268.071, Eto 948, SSO Preveza; 268.289, Pre 254, SSO Vrysoula; 268.575, Pre 265, S Thesprotiko; 269.134, Pre 285, NW Arta; 269.365, Eto 896, Menidi;

269.828, Eto 911, NW Patriopoulo; 270.979, Eto 931, N Amfilochia; 272.564, Lef 142, N Hortata; 274.136, Art 251, SW Vourgareli; 274.357, Art 258, N Ano Kalandini; 274.885, Kar 286, N Platania; 275.192, Kar 297, NO Argithea

Bromus sterilis

obs., Eto 909, Floriada; obs., Pre 275, N Thesprotiko; obs., Pre 267, SO Stefani; obs., Pre 259, Vrysoula; obs., Eto 947, SSO Preveza; obs., Pre 240, SW Louros; 266.028, Pre 172, OSO Parga; 266.706, Pre 194, SO Loutsa; 266.947, Pre 204, SO Skepasti; 267.031, Pre 207, N Myrsini; 267.208, Pre 214, SO Kastrosikia; 267.265, Pre 217, N Nea Sinopi; 267.355, Pre 220, N Preveza; 267.491, Pre 223, Nikopolis; 267.615, Pre 231, SW Kassopi; 267.676, Pre 232, Kassopi; 267.847, Pre 241, W Louros; 268.649, Pre 269, S Petra; 268.891, Pre 277, Platania; 269.085, Pre 283, N Assos; 269.240, Art 189, N Koronisia; 269.368, Eto 896, Menidi; 269.530, Eto 901, SO Komboti; 269.732, Eto 908, W Floriada; 269.865, Eto 912, NW Patriopoulo; 269.936, Art 260, N Komboti; 270.234, Eto 923, S Menidi; 270.434, Art 194, Petas; 270.881, Art 209, Kommeno; 271.957, Lef 119, SW Pigadisani; 272.229, Lef 128, WNW Nidri; 272.422, Lef 135, W Karya; 272.925, Lef 151, S Hortata; 273.078, Lef 156, SO Ag. Petro; 273.292, Art 219, NO Arta; 273.400, Art 222, W Vourgareli; 273.446, Art 225, O Kypseli; 273.604, Art 229, N Anemorrachi; 273.709, Art 233, SO Athamani; 273.822, Art 237, W Mesounda; 273.986, Art 244, SW Vourgareli; 273.987, Art 244, SW Vourgareli; 274.063, Art 247, SW Vourgareli; 274.145, Art 251, SW Vourgareli; 274.224, Art 252, SW Tetrakomo; 274.366, Art 258, N Ano Kalandini; 274.484, Tri 447, Pyli; 274.692, Kar 278, SW Mouzaki; 274.886, Kar 286, N Platania; 275.171, Kar 296, NO Argithea

Bromus tectorum

274.854, Kar 286, N Platania; 275.004, Kar 289, SW Platania; 275.083, Kar 292, O Argithea; 275.109, Kar 293, O Argithea

Bryonia alba

267.524, Pre 225, SW Nikopolis; 270.954, Art 212, SW Peranthi

Bryonia dioica

268.492, Pre 261, ONO Louros

Buglossoides arvensis subsp. arvensis

270.745, Art 204, SO Arta; 274.446, Tri 447, Pyli; 275.122, Kar 294, O Argithea; 275.362, Ioa 1053, W Votonosi

Buglossoides incrassata subsp. incrassata

274.847, Kar 285, NO Platania; 275.157, Kar 295, NO Argithea

Buglossoides incrassata subsp. splitgerberi

270.163, Art 268, O Fotino; 273.428, Art 224, O Vourgareli; 274.546, Tri 449, O Pyli; 274.763, Kar 280, SW Mouzaki

Bunias erucago

obs., Pre 275, N Thesprotiko; obs., Pre 256, Vrysoula; obs., Pre 254, SSO Vrysoula; obs., Eto 948, SSO Preveza; obs., Eto 945, S Preveza; obs., Pre 241, W Louros; obs.,

Pre 208, O Myrsini; obs., Pre 189, NO Kanallaki; obs., Pre 181, W Agia; 265.631, The 419, S Igoumenitsa; 266.158, Pre 177, Anthousa; 266.346, Pre 184, OSO Ammoudia; 266.874, Pre 203, SO Kanallaki; 266.933, Pre 204, SO Skepasti; 267.703, Pre 234, Zalongo; 267.860, Pre 242, N Mytikas; 268.231, Pre 252, NNW Louros; 268.542, Pre 263, S Thesprotiko; 268.682, Pre 271, S Thesprotiko; 268.841, Pre 277, Platania; 269.052, Pre 282, N Assos; 269.463, Eto 899, Komboti; 270.052, Art 264, Fotino; 270.617, Art 197, W Diasello; 271.128, Eto 937, Loutraki; 271.300, Lef 100, W Lefkas; 271.601, Lef 111, Lefkas; 271.653, Eto 941, SW Peratia; 271.968, Lef 119, SW Pigadisani; 272.323, Lef 132, SW Drymonas; 272.526, Lef 140, NO Hortata; 272.694, Lef 145, O Komilio; 272.832, Lef 150, S Hortata; 273.210, Art 214, NO Arta; 274.342, Art 258, N Ano Kalandini

Butomus umbellatus

268.613, Pre 267, SO Stefani

Cachrys ferulacea

268.502, Pre 262, S Thesprotiko

Cakile maritima

266.657, Pre 193, W Loutsa; 267.119, Pre 210, NW Preveza; 267.383, Pre 220, N Preveza; 268.029, Eto 946, S Preveza; 269.302, Art 192, NW Koronisia; 272.073, Lef 123, S Lefkas

Calendula arvensis

obs., Pre 213, SO Kastrosikia; 265.660, The 420, Platania; 266.649, Pre 192, SO Loutsa; 267.055, Pre 208, O Myrsini; 267.317, Pre 218, O Nea Sinopi; 267.705, Pre 234, Zalongo; 268.776, Pre 273, Thesprotiko; 268.838, Pre 277, Platania; 269.154, Pre 286, W arta; 269.374, Eto 896, Menidi; 270.059, Art 265, Fotino; 270.465, Art 194, Petas; 270.823, Art 207, NW Alykes; 271.121, Eto 937, Loutraki; 271.303, Lef 100, W Lefkas

Calepina irregularis

obs., Pre 185, NO Loutsa; obs., Pre 179, NW Anthousa; 265.872, Pre 165, N Ammoudia; 266.471, Pre 188, NO Kanallaki; 266.935, Pre 204, SO Skepasti; 267.760, Pre 237, W Louros; 268.240, Pre 252, NNW Louros; 268.424, Pre 260, O Louros; 268.751, Pre 272, S Thesprotiko; 269.557, Eto 901, SO Komboti; 270.400, Eto 930, O Loutro; 270.621, Art 197, W Diasello

Calicotome villosa

265.915, Pre 166, N Ammoudia; 266.293, Pre 182, W Agia; 269.579, Eto 902, O Komboti; 270.524, Art 194, Petas; 271.400, Lef 103, NO Ag. Nikitas; 272.747, Lef 147, Komilio; 273.169, Art 213, NO Arta

Calystegia silvatica

267.287, Pre 217, N Nea Sinopi; 267.448, Pre 222, Nikopolis; 267.634, Pre 231, SW Kassopi; 267.802, Pre 239, SW Louros; 269.354, Eto 896, Menidi; 270.345, Eto 927, Loutro; 271.120, Eto 937, Loutraki; 273.475, Art 226, W Kypseli; 273.590, Art 229, N Anemorrachi; 274.142, Art 251, SW Vourgareli; 275.400, Pre 208, O Myrsini

Calystegia soldanella

267.190, Pre 213, SO Kastrosikia; 268.025, Eto 946, S Preveza

Camelina microcarpa

268.745, Pre 272, S Thesprotiko; 272.528, Lef 140, NO Hortata

Campanula erinus

265.890, Pre 166, N Ammoudia; 266.615, Pre 191, NW Loutsa; 268.598, Pre 266, SO Stefani; 271.958, Lef 119, SW Pigadisani; 272.715, Lef 146, NO Komilio; 272.799, Lef 149, S Athani

Campanula glomerata

275.322, Tri 454, O Trigonas

Campanula patula

obs., Pre 259, Vrysoula; obs., Pre 169, O Parga

Campanula ramosissima

obs., Pre 275, N Thesprotiko; obs., Pre 255, SSO Vrysoula; obs., Pre 237, W Louros; obs., Pre 191, NW Loutsa; 265.552, The 419, S Igoumenitsa; 265.757, The 424, Syvota; 266.006, Pre 171, O Parga; 266.131, Pre 176, NW Parga; 266.295, Pre 182, W Agia; 266.426, Pre 187, NW Kanallaki; 266.457, Pre 188, NO Kanallaki; 266.513, Pre 189, NO Kanallaki; 266.593, Pre 191, NW Loutsa; 266.847, Pre 202, SO Kanallaki; 266.888, Pre 204, SO Skepasti; 267.069, Pre 209, SO Myrsini; 267.665, Pre 232, Kassopi; 268.114, Eto 950, WSW Vonitsa; 268.226, Pre 252, NNW Louros; 268.346, Pre 257, S Vrysoula; 268.466, Pre 261, ONO Louros; 268.772, Pre 273, Thesprotiko; 268.892, Pre 277, Platania; 269.451, Eto 899, Komboti; 269.538, Eto 901, SO Komboti; 269.962, Art 261, N Komboti; 270.230, Eto 923, S Menidi; 270.521, Art 194, Petas; 270.736, Art 204, SO Arta; 270.870, Art 209, Kommeno; 271.042, Eto 934, NO Amfilochia; 271.190, Eto 938, SO Drymos; 271.660, Eto 941, SW Peratia; 271.922, Lef 118, Lazarata; 272.046, Lef 122, S Lefkas; 272.091, Lef 125, S Lygia; 272.403, Lef 134, SO Exanthia; 272.656, Lef 145, O Komilio; 272.898, Lef 150, S Hortata; 273.352, Art 220, NO Arta; 273.430, Art 224, O Vourgareli; 273.568, Art 228, N Anemorrachi; 274.355, Art 258, N Ano Kalandini; 274.843, Kar 285, NO Platania; 275.364, Ioa 1053, W Votonosi

Campanula rapunculus

275.315, Tri 454, O Trigonas

Campanula spatulata

265.711, The 422, Platania; 265.912, Pre 166, N Ammoudia; 266.185, Pre 178, NW Anthousa; 266.822, Pre 201, SO Kanallaki; 267.527, Pre 225, SW Nikopolis; 267.591, Pre 230, NO Preveza; 267.694, Pre 233, Kassopi; 268.304, Pre 255, SSO Vrysoula; 268.903, Pre 278, SO Nikolitsa; 269.013, Pre 281, Assos; 269.594, Eto 903, O Komboti; 269.711, Eto 908, W Floriada; 269.967, Art 261, N Komboti; 270.114, Art 267, O Fotino; 271.182, Eto 938, SO Drymos; 271.286, Lef 099, W Lefkas; 271.774, Lef 114, S Lefkas; 271.886, Lef 118, Lazarata; 272.284, Lef 130, SO Karya; 272.450, Lef 136, SW Karya; 272.481, Lef 138, W Enklouvi; 272.653, Lef 144, S Hortata; 272.864, Lef 150, S Hortata;

273.342, Art 219, NO Arta; 273.462, Art 225, O Kypseli; 273.600, Art 229, N Anemorrachi; 273.887, Art 240, W Mesounda; 274.014, Art 245, SW Vourgareli; 274.245, Art 253, SW Tetrakomo; 274.892, Kar 286, N Platania; 275.056, Kar 291, SW Platania; 275.403, Kar 286, N Platania

Capsella bursa-pastoris

obs., Eto 899, Komboti; obs., Art 189, N Koronisia; obs., Pre 256, Vrysoula; obs., Pre 254, SSO Vrysoula; obs., Pre 243, SW Preveza; obs., Pre 237, W Louros; obs., Pre 227, NO Preveza; obs., Pre 207, N Myrsini; obs., Pre 189, NO Kanallaki; obs., Pre 184, OSO Ammoudia; 265.654, The 420, Platania; 266.001, Pre 170, O Parga; 266.114, Pre 175, Parga; 266.398, Pre 185, NO Loutsa; 266.795, Pre 198, N Riza; 266.915, Pre 204, SO Skepasti; 267.168, Pre 212, SO Kastrosikia; 267.273, Pre 217, N Nea Sinopi; 267.464, Pre 222, Nikopolis; 267.890, Pre 242, N Mytikas; 268.037, Eto 947, SSO Preveza; 268.186, Pre 250, NNW Louros; 268.488, Pre 261, ONO Louros; 268.694, Pre 271, S Thesprotiko; 268.919, Pre 278, SO Nikolitsa; 269.187, Art 187, W Arta; 269.382, Eto 896, Menidi; 269.814, Eto 910, O Floriada; 270.205, Eto 922, S Menidi; 270.315, Eto 926, O Anixiatiko; 270.731, Art 204, SO Arta; 271.122, Eto 937, Loutraki; 271.648, Eto 941, SW Peratia; 271.838, Lef 116, SSW Lefkas; 272.506, Lef 139, NO Hortata; 272.834, Lef 150, S Hortata; 273.281, Art 218, SW Ano Kalendini; 273.385, Art 221, W Vourgareli; 273.853, Art 238, W Mesounda; 273.988, Art 244, SW Vourgareli; 274.329, Art 256, SW Tetrakomo; 274.942, Kar 287, Pllatania

Cardamine graeca

265.688, The 421, Platania; 269.824, Eto 911, NW Patriopoulo; 273.696, Art 233, SO Athamani; 273.751, Art 235, SO Athamani

Cardamine hirsuta

266.017, Pre 171, O Parga; 266.408, Pre 186, Kastri; 266.836, Pre 201, SO Kanallaki; 266.924, Pre 204, SO Skepasti; 267.274, Pre 217, N Nea Sinopi; 267.695, Pre 233, Kassopi; 268.234, Pre 252, NNW Louros; 268.291, Pre 255, SSO Vrysoula; 268.582, Pre 265, S Thesprotiko; 268.769, Pre 273, Thesprotiko; 269.845, Eto 911, NW Patriopoulo; 271.840, Lef 116, SSW Lefkas; 271.940, Lef 118, Lazarata; 272.507, Lef 139, NO Hortata; 272.685, Lef 145, O Komilio; 272.876, Lef 150, S Hortata; 273.279, Art 218, SW Ano Kalendini; 273.484, Art 226, W Kypseli; 273.701, Art 233, SO Athamani; 273.834, Art 238, W Mesounda; 274.223, Art 252, SW Tetrakomo; 275.110, Kar 293, O Argitheia

Carduus candicans

270.676, Art 201, NW Klidi; 271.095, Eto 936, SO Sparto; 274.103, Art 249, SW Vourgareli; 275.279, Tri 451, SO Orthovouni

Carduus pycnocephalus

obs., Art 189, N Koronisia; obs., Pre 267, SO Stefani; obs., Pre 254, SSO Vrysoula; obs., Pre 250, NNW Louros; obs., Eto 947, SSO Preveza; obs., Eto 945, S Preveza; obs., Pre 243, SW Preveza; obs., Pre 241, W Louros; obs., Pre 237, W Louros; obs., Pre 231, SW Kassopi; obs., Pre 227, NO Preveza; obs., Pre 223, Nikopolis; obs., Pre 191, NW Loutsa; obs., Pre 184, OSO Ammoudia; obs., Pre 170, O Parga; obs., Pre 162, Ammoudia; 265.764, The 424, Syvota; 266.204, Pre 178, NW Anthousa; 266.367, Pre 185, NO Loutsa; 266.566, Pre 191, NW Loutsa; 266.802, Pre 199, W Riza;

267.088, Pre 210, NW Preveza; 267.263, Pre 217, N Nea Sinopi; 267.444, Pre 221, N Preveza; 267.753, Pre 236, W Louros; 267.859, Pre 241, W Louros; 268.437, Pre 260, O Louros; 269.199, Art 187, W Arta; 269.708, Eto 907, W Floriada; 270.072, Art 265, Fotino; 270.244, Eto 923, S Menidi; 270.606, Art 196, NW Diasello; 270.796, Art 206, Alykes; 271.011, Eto 932, Amfilochia; 271.109, Eto 936, SO Sparto; 271.288, Lef 100, W Lefkas; 271.665, Eto 941, SW Peratia; 271.781, Lef 114, S Lefkas; 272.404, Lef 134, SO Exanthia; 272.496, Lef 139, NO Hortata; 272.643, Lef 144, S Hortata; 272.879, Lef 150, S Hortata; 273.199, Art 214, NO Arta; 273.589, Art 229, N Anemorrachi; 274.090, Art 248, SW Vourgareli; 274.231, Art 252, SW Tetrakomo; 274.671, Kar 278, SW Mouzaki; 274.926, Kar 287, Pilatania

Carex

269.746, Eto 908, W Floriada

Carex caryophyllea

265.914, Pre 166, N Ammoudia

Carex distans

265.821, Pre 162, Ammoudia; 267.304, Pre 217, N Nea Sinopi; 270.942, Art 212, SW Peranthi; 272.611, Lef 144, S Hortata; 273.717, Art 234, SO Athamani; 274.242, Art 253, SW Tetrakomo; 275.026, Kar 290, SW Platania

Carex divisa

265.852, Pre 163, Ammoudia; 267.461, Pre 222, Nikopolis; 268.113, Eto 950, WSW Vonitsa; 268.630, Pre 268, Petra; 269.182, Pre 286, W arta; 270.263, Eto 924, Anixiatiko; 270.303, Eto 925, W Anixiatiko; 270.326, Eto 926, O Anixiatiko; 270.752, Art 205, SO Arta; 270.827, Art 207, NW Alykes

Carex divulsa

267.528, Pre 225, SW Nikopolis; 267.542, Pre 226, N Preveza; 268.983, Pre 281, Assos; 269.742, Eto 908, W Floriada; 270.364, Eto 927, Loutro; 273.380, Art 221, W Vourgareli; 273.719, Art 234, SO Athamani; 274.405, Art 259, N Ano Kalandini; 274.611, Kar 276, SW Mouzaki

Carex echinata

266.544, Pre 190, NO Kanallaki; 268.618, Pre 267, SO Stefani

Carex extensa

269.665, Eto 905, W Floriada; 271.618, Eto 940, Lefkas; 273.007, Lef 153, S Manasi

Carex flacca

obs., Pre 281, Assos; obs., Pre 167, N Ammoudia; 265.895, Pre 166, N Ammoudia; 265.996, Pre 170, O Parga; 266.542, Pre 190, NO Kanallaki; 266.685, Pre 194, SO Loutsa; 266.964, Pre 205, SO Skepasti; 267.193, Pre 214, SO Kastrosikia; 267.486, Pre 223, Nikopolis; 267.671, Pre 232, Kassopi; 267.691, Pre 232, Kassopi; 268.278, Pre 254, SSO Vrysoula; 268.388, Pre 259, Vrysoula; 268.989, Pre 281, Assos; 269.661, Eto 905, W Floriada; 270.036, Art 263, W Fotino; 270.568, Art 195, NW Diasello; 270.634, Art 198, WNW Diasello; 271.176, Eto 938, SO Drymos; 271.490, Lef

108, Lefkas; 271.833, Lef 116, SSW Lefkas; 271.906, Lef 118, Lazarata; 272.852, Lef 150, S Hortata; 273.286, Art 218, SW Ano Kalendini; 273.341, Art 219, NO Arta; 273.490, Art 226, W Kypseli; 273.531, Art 228, N Anemorrachi; 273.689, Art 232, SO Athamani; 273.964, Art 243, SW Vourgareli; 274.608, Kar 276, SW Mouzaki; 274.711, Kar 279, SW Mouzaki

Carex leersii

266.128, Pre 175, Parga; 267.659, Pre 232, Kassopi; 267.794, Pre 238, Oropos; 267.967, Pre 243, SW Preveza; 268.296, Pre 255, SSO Vrysoula; 269.788, Eto 910, O Floriada; 270.386, Eto 929, O Loutro; 272.040, Lef 122, S Lefkas; 272.997, Lef 153, S Manasi; 273.612, Art 229, N Anemorrachi; 273.691, Art 232, SO Athamani; 273.716, Art 234, SO Athamani; 273.906, Art 242, SW Vourgareli; 274.066, Art 247, SW Vourgareli; 274.144, Art 251, SW Vourgareli; 274.234, Art 253, SW Tetrakomo; 274.760, Kar 279, SW Mouzaki; 274.917, Kar 287, Pllatania; 275.200, Kar 297, NO Argitheia; 275.416, Eto 929, O Loutro

Carex leporina

267.693, Pre 232, Kassopi; 268.309, Pre 255, SSO Vrysoula; 273.347, Art 219, NO Arta

Carex macrolepis

265.832, Pre 162, Ammoudia

Carex muricata

269.159, Pre 286, W arta; 273.268, Art 218, SW Ano Kalendini; 273.869, Art 239, W Mesounda

Carex otrubae

265.850, Pre 163, Ammoudia; 267.164, Pre 212, SO Kastrosikia; 267.296, Pre 217, N Nea Sinopi; 267.462, Pre 222, Nikopolis; 267.543, Pre 226, N Preveza; 267.553, Pre 227, NO Preveza; 268.621, Pre 267, SO Stefani; 271.503, Lef 108, Lefkas; 275.080, Kar 292, O Argitheia

Carex pendula

273.480, Art 226, W Kypseli

Carex praecox

272.606, Lef 144, S Hortata; 273.729, Art 234, SO Athamani

Carex serotina

275.076, Kar 292, O Argitheia

Carex spicata

266.770, Pre 197, N Riza; 267.541, Pre 226, N Preveza; 267.554, Pre 227, NO Preveza; 267.814, Pre 240, SW Louros; 268.360, Pre 258, S Vrysoula; 268.915, Pre 278, SO Nikolitsa; 269.291, Art 192, NW Koronisia; 269.316, Art 193, NW Koronisia; 270.250, Eto 924, Anixiatiko; 270.792, Art 206, Alykes; 271.675, Eto 941, SW Peratia; 273.690, Art 232, SO Athamani; 275.201, Kar 297, NO Argitheia

Carpinus orientalis

267.014, Pre 207, N Myrsini; 273.433, Art 224, O Vourgareli; 274.221, Art 252, SW Tetrakomo

Carthamus dentatus subsp. dentatus

274.564, Kar 274, N Mouzaki

Carthamus lanatus

270.188, Eto 922, S Menidi; 271.287, Lef 100, W Lefkas

Castanea sativa

273.761, Art 236, W Mesounda

Catapodium marinum

265.648, The 420, Platania; 268.718, Pre 271, S Thesprotiko; 271.351, Lef 101, SW Tsoukalades; 271.592, Lef 111, Lefkas

Catapodium rigidum

obs., Eto 950, WSW Vonitsa; obs., Eto 945, S Preveza; 265.583, The 419, S Igoumenitsa; 265.814, Pre 162, Ammoudia; 266.491, Pre 189, NO Kanallaki; 266.652, Pre 192, SO Loutsa; 266.838, Pre 201, SO Kanallaki; 267.151, Pre 211, NW Preveza; 267.745, Pre 235, WSW Louros; 267.896, Pre 242, N Mytikas; 268.182, Pre 250, NNW Louros; 268.531, Pre 263, S Thesprotiko; 268.674, Pre 271, S Thesprotiko; 268.889, Pre 277, Platania; 269.127, Pre 285, NW Arta; 269.211, Art 188, SW Arta; 269.540, Eto 901, SO Komboti; 269.790, Eto 910, O Floriada; 269.955, Art 260, N Komboti; 270.208, Eto 922, S Menidi; 270.430, Art 194, Petas; 270.744, Art 204, SO Arta; 270.906, Art 210, Peranthi; 271.020, Eto 932, Amfilochia; 271.382, Lef 103, NO Ag. Nikitas; 271.710, Eto 944, Plagia; 271.966, Lef 119, SW Pigadisani; 272.112, Lef 125, S Lygia; 272.368, Lef 134, SO Exanthia; 272.602, Lef 144, S Hortata; 272.655, Lef 144, S Hortata; 272.836, Lef 150, S Hortata; 273.119, Art 213, NO Arta; 273.567, Art 228, N Anemorrachi; 273.712, Art 233, SO Athamani; 273.965, Art 243, SW Vourgareli; 274.274, Art 254, SW Tetrakomo; 274.375, Art 258, N Ano Kalandini; 274.537, Tri 449, O Pyli; 274.706, Kar 278, SW Mouzaki; 275.016, Kar 289, SW Platania

Catapodium rigidum subsp. hemipoa

271.407, Lef 104, Paralia Kathisma; 271.815, Lef 115, S Lefkas; 272.059, Lef 123, S Lefkas

Caucalis platycarpus

268.458, Pre 260, O Louros; 274.790, Kar 280, SW Mouzaki

Centaurea cyanus

265.588, The 419, S Igoumenitsa; 272.472, Lef 137, Karya

Centaurea pelia

275.280, Tri 451, SO Orthovouni

Centaurea solstitialis* subsp. *solstitialis

275.441, Kar 274, N Mouzaki

Centaurea zuccariniana

270.554, Art 195, NW Diasello; 274.557, Kar 274, N Mouzaki

Centaureum erythraea

271.425, Lef 105, SSW Ag. Nikitas; 271.853, Lef 117, SSW Lefkas; 272.577, Lef 142, N Hortata; 272.722, Lef 146, NO Komilio; 273.037, Lef 155, SO Nikolis; 275.314, Tri 454, O Trigonas

Centaureum maritimum

269.688, Eto 906, W Floriada; 269.949, Art 260, N Komboti; 272.261, Lef 129, NNW Nidri

Centaureum pulchellum

269.395, Eto 897, NW Menidi; 271.865, Lef 117, SSW Lefkas; 272.181, Lef 127, W Nidri; 272.782, Lef 148, S Dragano; 272.798, Lef 149, S Athani; 273.060, Lef 156, SO Ag. Petro; 273.075, Lef 156, SO Ag. Petro; 274.676, Kar 278, SW Mouzaki

Centaureum tenuiflorum

267.400, Pre 220, N Preveza; 269.287, Art 191, N Koronisia; 269.569, Eto 902, O Komboti; 271.549, Lef 110, Lefkas; 271.626, Eto 940, Lefkas; 272.090, Lef 124, S Lefkas; 272.124, Lef 125, S Lygia; 275.404, Lef 152, S Hortata

Centranthus ruber* subsp. *sibthorpii

265.956, Pre 168, N Ammoudia

Centranthus ruber* subsp. *sibthorpii

266.173, Pre 177, Anthousa

Centranthus ruber* subsp. *sibthorpii

266.275, Pre 181, W Agia

Centranthus ruber* subsp. *sibthorpii

268.522, Pre 262, S Thesprotiko; 270.690, Art 202, SO Klidi; 271.380, Lef 103, NO Ag. Nikitas; 271.981, Lef 120, W Pigadisani; 272.308, Lef 131, W Drymonas; 272.975, Lef 152, S Hortata; 273.478, Art 226, W Kypseli

Cephalanthera damasonium

273.889, Art 240, W Mesounda

Cephalanthera longifolia

273.885, Art 240, W Mesounda

Cerastium brachypetalum* subsp. *pindigenum

265.701, The 422, Platania; 266.281, Pre 181, W Agia; 268.227, Pre 252, NNW Louros; 269.653, Eto 905, W Floriada; 269.714, Eto 908, W Floriada; 269.831, Eto 911, NW Patriopoulo; 270.093, Art 267, O Fotino; 270.148, Art 268, O Fotino; 273.422, Art 223, W Vourgareli; 273.620, Art 229, N Anemorrachi; 273.670, Art 231, S Athamani; 273.715, Art 234, SO Athamani; 273.776, Art 237, W Mesounda; 273.824, Art 237, W Mesounda; 273.884, Art 240, W Mesounda; 274.097, Art 248, SW Vourgareli; 275.010, Kar 289, SW Platania; 275.247, Art 247, SW Vourgareli; 275.429, Art 231, S Athamani; 275.430, Art 247, SW Vourgareli

Cerastium brachypetalum* subsp. *roeseri

266.228, Pre 178, NW Anthousa; 267.651, Pre 232, Kassopi; 268.019, Eto 946, S Preveza; 268.361, Pre 258, S Vrysoula; 268.927, Pre 279, S Assos; 269.084, Pre 283, N Assos; 269.642, Eto 905, W Floriada; 269.822, Eto 911, NW Patriopoulo; 270.067, Art 265, Fotino; 270.401, Eto 930, O Loutro; 270.552, Art 195, NW Diasello; 270.625, Art 197, W Diasello; 270.662, Art 200, NW Klidi; 270.845, Art 208, NW Alykes; 271.939, Lef 118, Lazarata; 272.418, Lef 135, W Karya; 272.420, Lef 135, W Karya; 272.486, Lef 138, W Enklouvi; 272.600, Lef 143, Hortata; 272.669, Lef 145, O Komilio; 272.772, Lef 148, S Dragano; 272.970, Lef 152, S Hortata; 273.182, Art 214, NO Arta; 273.382, Art 221, W Vourgareli; 273.391, Art 221, W Vourgareli; 273.425, Art 223, W Vourgareli; 273.605, Art 229, N Anemorrachi; 273.647, Art 231, S Athamani; 273.703, Art 233, SO Athamani; 273.788, Art 237, W Mesounda; 273.794, Art 237, W Mesounda; 273.809, Art 237, W Mesounda; 274.180, Art 252, SW Tetrakomo; 274.276, Art 254, SW Tetrakomo; 274.996, Kar 289, SW Platania; 275.086, Kar 292, O Argitheia; 275.428, Eto 930, O Loutro

Cerastium brachypetalum* subsp. *tenoreanum

265.979, Pre 169, O Parga; 266.453, Pre 188, NO Kanallaki; 266.594, Pre 191, NW Loutsa; 273.727, Art 234, SO Athamani; 273.771, Art 236, W Mesounda; 273.861, Art 239, W Mesounda

Cerastium glomeratum

obs., Eto 901, SO Komboti; obs., Pre 237, W Louros; 265.597, The 419, S Igoumenitsa; 265.738, The 423, Syvota; 266.362, Pre 184, OSO Ammoudia; 266.394, Pre 185, NO Loutsa; 266.473, Pre 188, NO Kanallaki; 266.476, Pre 189, NO Kanallaki; 266.911, Pre 204, SO Skepasti; 266.920, Pre 204, SO Skepasti; 267.167, Pre 212, SO Kastrosikia; 267.259, Pre 217, N Nea Sinopi; 267.399, Pre 220, N Preveza; 267.481, Pre 223, Nikopolis; 267.526, Pre 225, SW Nikopolis; 268.067, Eto 948, SSO Preveza; 268.173, Pre 250, NNW Louros; 268.341, Pre 257, S Vrysoula; 268.568, Pre 264, S Thesprotiko; 268.700, Pre 271, S Thesprotiko; 268.913, Pre 278, SO Nikolitsa; 269.251, Art 189, N Koronisia; 269.268, Art 190, N Koronisia; 269.432, Eto 899, Komboti; 270.095, Art 267, O Fotino; 270.464, Art 194, Petas; 270.724, Art 204, SO Arta; 270.805, Art 207, NW Alykes; 271.868, Lef 117, SSW Lefkas; 271.949, Lef 118, Lazarata; 272.021, Lef 122, S Lefkas; 273.823, Art 237, W Mesounda; 275.114, Kar 293, O Argitheia; 275.197, Kar 297, NO Argitheia; 275.353, loa 1053, W Votonosi

Cerastium illyricum

272.538, Lef 141, NO Hortata

Cerastium pumilum

272.743, Lef 146, NO Komilio

Cerastium semidecandrum

265.813, Pre 162, Ammoudia; 265.866, Pre 164, Ammoudia

Cercis siliquastrum

obs., Eto 900, Komboti; obs., Pre 242, N Mytikas; obs., Pre 205, SO Skepasti; 265.951, Pre 168, N Ammoudia; 267.013, Pre 207, N Myrsini; 274.822, Kar 283, SW Mouzaki

Cerinth major

267.321, Pre 218, O Nea Sinopi; 267.473, Pre 223, Nikopolis; 267.792, Pre 238, Oropos; 267.816, Pre 240, SW Louros; 269.488, Eto 899, Komboti; 270.858, Art 208, NW Alykes; 270.952, Art 212, SW Peranthi; 271.174, Eto 938, SO Drymos; 271.269, Lef 99, N Lefkas; 271.472, Lef 108, Lefkas; 271.725, Eto 944, Plagia; 272.239, Lef 128, WNW Nidri

Cerinth retorta

265.644, The 419, S Igoumenitsa; 266.432, Pre 187, NW Kanallaki; 266.885, Pre 204, SO Skepasti; 267.714, Pre 234, Zalongo; 268.503, Pre 262, S Thesprotiko; 272.344, Lef 133, SW Drymonas

Chaerophyllum nodosum

266.840, Pre 202, SO Kanallaki; 267.525, Pre 225, SW Nikopolis

Chaerophyllum temulum

273.418, Art 223, W Vourgareli; 273.785, Art 237, W Mesounda; 273.992, Art 244, SW Vourgareli; 274.920, Kar 287, Pllatania; 275.348, Ioa 1053, W Votonosi

Chamaecytisus austriacus

273.735, Art 235, SO Athamani; 274.176, Art 252, SW Tetrakomo

Chenopodium album

267.964, Pre 243, SW Preveza; 269.526, Eto 900, Komboti; 270.702, Art 203, SO Arta; 271.796, Lef 115, S Lefkas; 272.036, Lef 122, S Lefkas; 274.507, Tri 448, Pyli; 275.283, Tri 451, SO Orthovouni

Chenopodium opulifolium

267.887, Pre 242, N Mytikas

Chenopodium vulvaria

270.712, Art 203, SO Arta

Chrysopogon gryllus

274.627, Kar 277, SW Mouzaki; 275.263, Tri 450, W Kalambaka

Cichorium intybus

obs., Pre 222, Nikopolis; 268.258, Pre 254, SSO Vrysoula; 268.763, Pre 272, S Thesprotiko; 269.101, Pre 284, Louros; 269.233, Art 189, N Koronisia; 271.117, Eto 936, SO Sparto; 271.475, Lef 108, Lefkas; 274.480, Tri 447, Pyli; 274.702, Kar 278, SW Mouzaki

Cistus creticus

obs., Eto 904, W Floriada; obs., Eto 901, SO Komboti; obs., Pre 181, W Agia; 265.766, The 424, Syvota; 266.184, Pre 178, NW Anthousa; 266.539, Pre 190, NO Kanallaki; 266.633, Pre 192, SO Loutsa; 266.956, Pre 205, SO Skepasti; 267.136, Pre 211, NW Preveza; 268.090, Eto 949, WSW Vonitsa; 268.267, Pre 254, SSO Vrysoula; 268.830, Pre 276, N Thesprotiko; 268.921, Pre 278, SO Nikolitsa; 269.066, Pre 282, N Assos; 269.630, Eto 904, W Floriada; 269.898, Art 260, N Komboti; 270.330, Eto 926, O Anixiatiko; 270.473, Art 194, Petas; 271.837, Lef 116, SSW Lefkas; 272.003, Lef 121, W Pigadisani; 272.222, Lef 128, WNW Nidri; 272.731, Lef 146, NO Komilio; 272.959, Lef 152, S Hortata; 273.131, Art 213, NO Arta; 273.273, Art 218, SW Ano Kalendini; 273.469, Art 225, O Kypseli; 273.533, Art 228, N Anemorrachi; 273.933, Art 243, SW Vourgareli; 274.256, Art 253, SW Tetrakomo; 274.436, Art 259, N Ano Kalandini; 274.714, Kar 279, SW Mouzaki

Cistus monspeliensis

271.395, Lef 103, NO Ag. Nikitas

Cistus salviifolius obs., Eto 901, SO Komboti; obs., Pre 181, W Agia; 265.911, Pre 166, N Ammoudia; 266.181, Pre 178, NW Anthousa; 266.637, Pre 192, SO Loutsa; 267.150, Pre 211, NW Preveza; 268.082, Eto 949, WSW Vonitsa; 269.088, Pre 283, N Assos; 269.658, Eto 905, W Floriada; 269.880, Art 260, N Komboti; 270.329, Eto 926, O Anixiatiko; 270.644, Art 198, WNW Diasello; 272.262, Lef 129, NNW Nidri; 273.036, Lef 155, SO Nikolis; 273.265, Art 218, SW Ano Kalendini; 273.479, Art 226, W Kypseli; 273.536, Art 228, N Anemorrachi; 274.077, Art 247, SW Vourgareli; 274.318, Art 256, SW Tetrakomo

Clinopodium vulgare subsp. vulgare

268.940, Pre 279, S Assos; 271.227, Lef 99, N Lefkas; 271.795, Lef 115, S Lefkas; 273.030, Lef 155, SO Nikolis

Clypeola jonthlaspi

265.963, Pre 168, N Ammoudia; 268.371, Pre 258, S Vrysoula; 269.796, Eto 910, O Floriada; 269.844, Eto 911, NW Patriopoulo; 269.983, Art 261, N Komboti; 270.134, Art 267, O Fotino; 270.382, Eto 929, O Loutro; 273.739, Art 235, SO Athamani; 274.306, Art 255, SW Tetrakomo; 274.408, Art 259, N Ano Kalandini

Coleostephus myconis

269.417, Eto 898, N Menidi

Colutea arborescens obs., Eto 904, W Floriada; 266.826, Pre 201, SO Kanallaki; 269.587, Eto 903, O Komboti; 269.986, Art 261, N Komboti; 270.650, Art 199, NW Klidi; 270.684, Art 201, NW Klidi; 271.353, Lef 101, SW Tsoukalades; 273.492, Art 226, W Kypseli

Convolvulus althaeoides

265.640, The 419, S Igoumenitsa; 266.948, Pre 204, SO Skepasti; 268.105, Eto 950, WSW Vonitsa; 268.287, Pre 254, SSO Vrysoula; 268.312, Pre 255, SSO Vrysoula; 268.857, Pre 277, Platania; 269.682, Eto 906, W Floriada; 269.766, Eto 909, Floriada; 271.017, Eto 932, Amfilochia; 275.253, Tri 450, W Kalambaka

Convolvulus arvensis

266.423, Pre 187, NW Kanallaki; 267.284, Pre 217, N Nea Sinopi; 267.373, Pre 220, N Preveza; 267.583, Pre 229, NO Preveza; 267.793, Pre 238, Oropos; 267.827, Pre 240, SW Louros; 267.966, Pre 243, SW Preveza; 267.994, Eto 945, S Preveza; 268.444, Pre 260, O Louros; 268.616, Pre 267, SO Stefani; 268.719, Pre 271, S Thesprotiko; 269.218, Art 189, N Koronisia; 270.301, Eto 925, W Anixiatiko; 270.510, Art 194, Petas; 270.698, Art 203, SO Arta; 270.856, Art 208, NW Alykes; 270.962, Eto 931, N Amfilochia; 271.199, Eto 939, NW Drymos; 271.700, Eto 943, N Plagia; 272.018, Lef 122, S Lefkas; 272.117, Lef 125, S Lygia; 272.710, Lef 145, O Komilio; 272.938, Lef 151, S Hortata; 273.959, Art 243, SW Vourgareli; 274.410, Art 259, N Ano Kalandini; 274.646, Kar 278, SW Mouzaki; 275.234, Kar 298, NO Argitheia

Convolvulus betonicifolius

267.631, Pre 231, SW Kassopi; 274.630, Kar 277, SW Mouzaki

Convolvulus cantabrica

266.634, Pre 192, SO Loutsa; 267.191, Pre 214, SO Kastrosikia; 268.126, Pre 250, NNW Louros; 268.572, Pre 264, S Thesprotiko; 268.797, Pre 274, N Thesprotiko; 269.095, Pre 284, Louros; 269.586, Eto 903, O Komboti; 269.994, Art 261, N Komboti; 271.831, Lef 116, SSW Lefkas; 273.239, Art 215, SW Ano Kalendini; 273.314, Art 219, NO Arta; 273.468, Art 225, O Kypseli; 273.520, Art 228, N Anemorrachi; 274.255, Art 253, SW Tetrakomo; 274.613, Kar 276, SW Mouzaki; 274.675, Kar 278, SW Mouzaki; 275.049, Kar 291, SW Platania; 275.305, Tri 453, OSO Trigonas

Convolvulus elegantissimus

265.901, Pre 166, N Ammoudia; 266.170, Pre 177, Anthousa; 266.183, Pre 178, NW Anthousa; 266.498, Pre 189, NO Kanallaki; 266.621, Pre 191, NW Loutsa; 266.698, Pre 194, SO Loutsa; 267.393, Pre 220, N Preveza; 267.701, Pre 234, Zalongo; 268.195, Pre 251, NNW Louros; 268.404, Pre 259, Vrysoula; 268.811, Pre 275, N Thesprotiko; 268.994, Pre 281, Assos; 269.326, Art 193, NW Koronisia; 269.487, Eto 899, Komboti; 269.795, Eto 910, O Floriada; 270.001, Art 262, W Fotino; 270.178, Eto 922, S Menidi; 271.058, Eto 934, NO Amfilochia; 271.284, Lef 099, W Lefkas; 271.336, Lef 101, SW Tsoukalades; 271.819, Lef 116, SSW Lefkas; 271.918, Lef 118, Lazarata; 272.145, Lef 125, S Lygia; 272.405, Lef 134, SO Exanthia; 272.734, Lef 146, NO Komilio; 272.923, Lef 151, S Hortata

Cornus sanguinea subsp. australis

266.404, Pre 185, NO Loutsa; 266.545, Pre 190, NO Kanallaki; 267.531, Pre 225, SW Nikopolis; 269.155, Pre 286, W arta; 269.762, Eto 909, Floriada; 273.439, Art 224, O Vourgareli; 275.352, Ioa 1053, W Votonosi

Coronilla scorpioides

265.690, The 421, Plataria; 267.070, Pre 209, SO Myrsini; 268.957, Pre 280, S Assos; 269.065, Pre 282, N Assos; 270.135, Art 267, O Fotino; 270.381, Eto 929, O Loutro; 270.563, Art 195, NW Diasello; 272.304, Lef 131, W Drymonas; 272.554, Lef 142, N Hortata; 272.726, Lef 146, NO Komilio; 272.976, Lef 152, S Hortata; 273.118, Art 213, NO Arta

Corylus avellana

273.435, Art 224, O Vourgareli; 273.877, Art 239, W Mesounda

Cotinus coggygriaobs., Eto 904, W Floriada; 266.294, Pre 182, W Agia; 269.590, Eto 903, O Komboti; 269.719, Eto 908, W Floriada; 270.007, Art 262, W Fotino; 270.584, Art 196, NW Diasello; 271.180, Eto 938, SO Drymos; 271.264, Lef 99, N Lefkas; 272.142, Lef 125, S Lygia; 273.299, Art 219, NO Arta; 273.595, Art 229, N Anemorrachi; 274.024, Art 246, SW Vourgareli; 274.261, Art 254, SW Tetrakomo

Cotula coronopifolia

267.552, Pre 227, NO Preveza; 268.020, Eto 946, S Preveza; 268.660, Pre 270, Strongyli; 270.286, Eto 925, W Anixiatiko; 270.767, Art 205, SO Arta

Crambe hispanica

265.562, The 419, S Igoumenitsa; 268.474, Pre 261, ONO Louros; 271.387, Lef 103, NO Ag. Nikitas; 271.515, Lef 108, Lefkas; 272.791, Lef 149, S Athani

Crataegus monogyna

267.008, Pre 207, N Myrsini; 272.013, Lef 121, W Pigadisani

Crepis dioscoridis

266.766, Pre 197, N Riza; 268.595, Pre 266, SO Stefani; 268.756, Pre 272, S Thesprotiko; 268.810, Pre 275, N Thesprotiko; 271.114, Eto 936, SO Sparto; 271.213, Lef 99, N Lefkas; 271.334, Lef 101, SW Tsoukalades; 271.464, Lef 107, S Ag. Nikitas; 271.754, Lef 114, S Lefkas; 271.971, Lef 119, SW Pigadisani; 272.154, Lef 126, W Perigiali; 272.215, Lef 128, WNW Nidri; 272.371, Lef 134, SO Exanthia; 272.437, Lef 135, W Karya; 272.636, Lef 144, S Hortata; 272.786, Lef 148, S Dragano; 272.871, Lef 150, S Hortata; 273.464, Art 225, O Kypseli; 274.259, Art 254, SW Tetrakomo; 274.902, Kar 287, Pllatania; 274.903, Kar 287, Pllatania

Crepis foetida

obs., Pre 242, N Mytikas; 267.083, Pre 210, NW Preveza; 275.475, Kar 278, SW Mouzaki

Crepis foetida subsp. foetida

265.982, Pre 169, O Parga; 266.061, Pre 174, O Parga; 266.431, Pre 187, NW Kanallaki; 266.515, Pre 189, NO Kanallaki; 267.288, Pre 217, N Nea Sinopi; 267.968, Pre 243, SW Preveza; 268.283, Pre 254, SSO Vrysoula; 269.093, Pre 284, Louros; 270.232, Eto 923, S Menidi; 271.234, Lef 99, N Lefkas; 271.401, Lef 103, NO Ag. Nikitas; 271.488, Lef 108, Lefkas; 271.524, Lef 109, Lefkas; 271.843, Lef 116, SSW Lefkas; 271.969, Lef 119, SW Pigadisani; 274.594, Kar 275, S Mouzaki

Crepis foetida subsp. rhoeadifolia

270.559, Art 195, NW Diasello; 270.578, Art 195, NW Diasello; 271.060, Eto 934, NO Amfilochia; 274.729, Kar 279, SW Mouzaki; 275.273, Tri 450, W Kalambaka

Crepis fraasiobs., Eto 909, Floriada; 265.980, Pre 169, O Parga; 266.985, Pre 206, SO Skepasti; 267.661, Pre 232, Kassopi; 268.306, Pre 255, SSO Vrysoula; 268.905, Pre 278, SO Nikolitsa; 268.931, Pre 279, S Assos; 268.984, Pre 281, Assos; 269.718, Eto 908, W Floriada; 269.830, Eto 911, NW Patriopoulo; 270.101, Art 267, O Fotino; 270.354, Eto 927, Loutro; 270.423, Eto 930, O Loutro; 270.529, Art 195, NW Diasello; 272.008, Lef 121, W Pigadisani; 272.973, Lef 152, S Hortata; 273.594, Art 229, N Anemorrachi; 273.746, Art 235, SO Athamani; 274.071, Art 247, SW Vourgareli; 274.334, Art 257, NO Ano Kalandini; 274.396, Art 259, N Ano Kalandini; 275.243, Tri 450, W Kalambaka

Crepis neglecta subsp. corymbosa

269.421, Eto 899, Komboti; 269.885, Art 260, N Komboti; 271.593, Lef 111, Lefkas; 271.656, Eto 941, SW Peratia; 272.367, Lef 134, SO Exanthia; 273.041, Lef 156, SO Ag. Petro

Crepis neglecta subsp. neglecta

265.555, The 419, S Igoumenitsa; 265.724, The 423, Syvota; 265.874, Pre 165, N Ammoudia; 265.927, Pre 167, N Ammoudia; 266.194, Pre 178, NW Anthousa; 266.363, Pre 184, OSO Ammoudia; 266.370, Pre 185, NO Loutsa; 266.467, Pre 188, NO Kanallaki; 266.494, Pre 189, NO Kanallaki; 266.584, Pre 191, NW Loutsa; 266.684, Pre 194, SO Loutsa; 266.949, Pre 204, SO Skepasti; 267.000, Pre 206, SO Skepasti; 267.201, Pre 214, SO Kastrosikia; 267.242, Pre 216, SW Zalongo; 267.604, Pre 231, SW Kassopi; 267.779, Pre 237, W Louros; 268.065, Eto 948, SSO Preveza; 268.118, Eto 950, WSW Vonitsa; 268.150, Pre 250, NNW Louros; 268.369, Pre 258, S Vrysoula; 268.651, Pre 269, S Petra; 268.679, Pre 271, S Thesprotiko; 268.825, Pre 275, N Thesprotiko; 268.856, Pre 277, Platania; 269.051, Pre 282, N Assos; 269.209, Art 188, SW Arta; 269.603, Eto 904, W Floriada; 269.675, Eto 906, W Floriada; 269.773, Eto 909, Floriada; 269.806, Eto 910, O Floriada; 270.112, Art 267, O Fotino; 270.392, Eto 930, O Loutro; 270.476, Art 194, Petas; 270.569, Art 195, NW Diasello; 270.833, Art 207, NW Alykes; 271.077, Eto 935, NO Amfilochia; 271.136, Eto 937, Loutraki; 271.256, Lef 99, N Lefkas; 271.379, Lef 103, NO Ag. Nikitas; 271.778, Lef 114, S Lefkas; 271.893, Lef 118, Lazarata; 272.113, Lef 125, S Lygia; 272.187, Lef 127, W Nidri; 272.228, Lef 128, WNW Nidri; 272.315, Lef 131, W Drymonas; 272.627, Lef 144, S Hortata; 272.822, Lef 149, S Athani; 272.835, Lef 150, S Hortata; 272.916, Lef 151, S Hortata; 272.998, Lef 153, S Manasi; 273.133, Art 213, NO Arta; 273.306, Art 219, NO Arta; 273.458, Art 225, O Kypseli; 273.522, Art 228, N Anemorrachi; 273.570, Art 228, N Anemorrachi; 273.592, Art 229, N Anemorrachi; 273.833, Art 238, W Mesounda; 273.963, Art 243, SW Vourgareli; 274.114, Art 249, SW Vourgareli; 274.189, Art 252, SW Tetrakomo; 274.376, Art 258, N Ano Kalandini; 274.685, Kar 278, SW Mouzaki; 274.871, Kar 286, N Platania; 274.905, Kar 287, Pllatania; 275.034, Kar 290, SW Platania; 275.187, Kar 296, NO Argithea

Crepis pulchra

274.089, Art 248, SW Vourgareli

Crepis rubra

obs., Pre 282, N Assos; obs., Pre 281, Assos; obs., Pre 275, N Thesprotiko; obs., Pre 259, Vrysoula; obs., Pre 237, W Louros; obs., Pre 188, NO Kanallaki; 265.563, The 419, S Igoumenitsa; 266.345, Pre 184, OSO Ammoudia; 266.569, Pre 191, NW Loutsa; 266.861, Pre 202, SO Kanallaki; 267.017, Pre 207, N Myrsini; 267.229, Pre 216, SW Zalongo; 267.700, Pre 234, Zalongo; 268.215, Pre 251, NNW Louros; 268.364, Pre 258, S Vrysoula; 268.534, Pre 263, S Thesprotiko; 268.686, Pre 271, S Thesprotiko; 268.849, Pre 277, Platania; 269.501, Eto 900, Komboti; 270.047, Art 264, Fotino; 270.325, Eto 926, O Anixiatiko; 270.914, Art 210, Peranthi; 271.026, Eto 932, Amfilochia; 271.113, Eto 936, SO Sparto; 271.854, Lef 117, SSW Lefkas; 272.213, Lef 128, WNW Nidri; 272.336, Lef 132, SW Drymonas; 272.434, Lef 135, W Karya; 274.821, Kar 283, SW Mouzaki

Crepis sancta

obs., Pre 237, W Louros; 266.581, Pre 191, NW Loutsa; 266.876, Pre 203, SO Kanallaki; 266.889, Pre 204, SO Skepasti; 267.075, Pre 210, NW Preveza; 267.283, Pre 217, N Nea Sinopi; 267.642, Pre 231, SW Kassopi; 268.216, Pre 251, NNW Louros; 268.504, Pre 262, S Thesprotiko; 269.038, Pre 282, N Assos; 269.697, Eto 907, W Floriada; 269.808, Eto 910, O Floriada; 270.145, Art 268, O Fotino; 270.220, Eto 922, S Menidi; 270.610, Art 196, NW Diasello; 273.386, Art 221, W Vourgareli; 273.645, Art 231, S Athamani; 273.799, Art 237, W Mesounda; 274.004, Art 245, SW Vourgareli; 274.911, Kar 287, Platanina; 275.071, Kar 292, O Argitheia

Crepis setosa

266.067, Pre 174, O Parga; 266.710, Pre 194, SO Loutsa; 268.255, Pre 254, SSO Vrysoula; 268.468, Pre 261, ONO Louros; 268.749, Pre 272, S Thesprotiko; 269.340, Art 193, NW Koronisia; 270.252, Eto 924, Anixiatiko; 270.768, Art 205, SO Arta; 271.186, Eto 938, SO Drymos; 271.727, Eto 944, Plagia; 272.023, Lef 122, S Lefkas; 272.551, Lef 142, N Hortata; 273.101, Lef 158, Vasiliki; 274.666, Kar 278, SW Mouzaki

Crepis vesicaria subsp. vesicaria

266.049, Pre 174, O Parga; 266.777, Pre 197, N Riza; 267.381, Pre 220, N Preveza; 267.733, Pre 235, WSW Louros; 267.820, Pre 240, SW Louros; 270.040, Art 263, W Fotino; 272.246, Lef 128, WNW Nidri; 273.024, Lef 155, SO Nikolis; 273.929, Art 243, SW Vourgareli; 274.522, Tri 449, O Pyli; 274.637, Kar 277, SW Mouzaki; 274.829, Kar 283, SW Mouzaki; 274.877, Kar 286, N Platania; 275.021, Kar 290, SW Platania

Crepis zacintha

267.788, Pre 237, W Louros; 269.684, Eto 906, W Floriada; 269.807, Eto 910, O Floriada; 273.092, Lef 157, N Vasiliki; 274.373, Art 258, N Ano Kalandini

Crithmum maritimum

271.525, Lef 109, Lefkas; 271.574, Lef 111, Lefkas; 273.095, Lef 158, Vasiliki

Crucianella latifolia

268.100, Eto 950, WSW Vonitsa; 269.506, Eto 900, Komboti; 269.921, Art 260, N Komboti; 270.431, Art 194, Petas; 271.084, Eto 935, NO Amfilochia; 271.243, Lef 99, N Lefkas; 271.376, Lef 103, NO Ag. Nikitas; 271.751, Lef 114, S Lefkas; 272.307, Lef 131, W Drymonas; 272.552, Lef 142, N Hortata; 273.056, Lef 156, SO Ag. Petro;

274.292, Art 255, SW Tetrakomo; 274.573, Kar 275, S Mouzaki; 275.452, Lef 114, S Lefkas; 275.453, Lef 156, SO Ag. Petro

Cruciata laevipes

obs., Pre 255, SSO Vrysoula; 266.230, Pre 179, NW Anthousa; 266.869, Pre 203, SO Kanallaki; 268.273, Pre 254, SSO Vrysoula; 268.566, Pre 264, S Thesprotiko; 269.078, Pre 283, N Assos; 269.767, Eto 909, Floriada; 269.852, Eto 912, NW Patriopoulo; 273.420, Art 223, W Vourgareli; 273.603, Art 229, N Anemorrachi; 273.764, Art 236, W Mesounda; 273.842, Art 238, W Mesounda; 274.199, Art 252, SW Tetrakomo; 274.925, Kar 287, Platanina; 275.144, Kar 294, O Argithea; 275.351, Ioa 1053, W Votonosi

Cruciata pedemontana

obs., Pre 223, Nikopolis; 275.024, Kar 290, SW Platanina; 275.402, Kar 293, O Argithea

Crupina crupinastrum

270.580, Art 195, NW Diasello; 270.934, Art 211, Peranthi; 272.223, Lef 128, WNW Nidri; 272.497, Lef 139, NO Hortata; 274.565, Kar 275, S Mouzaki; 274.769, Kar 280, SW Mouzaki; 274.849, Kar 285, NO Platanina; 274.875, Kar 286, N Platanina; 274.983, Kar 288, SW Platanina

Crupina vulgaris

269.508, Eto 900, Komboti; 269.900, Art 260, N Komboti; 271.744, Lef 114, S Lefkas; 272.760, Lef 147, Komilio; 273.139, Art 213, NO Arta; 273.486, Art 226, W Kypseli; 274.398, Art 259, N Ano Kalandini; 275.233, Kar 298, NO Argithea

Cuscuta europaea

270.175, Eto 922, S Menidi; 271.867, Lef 117, SSW Lefkas; 272.225, Lef 128, WNW Nidri; 272.522, Lef 140, NO Hortata

Cymbalaria muralis subsp. muralis

273.901, Art 241, Vourgareli

Cynodon dactylon

266.673, Pre 193, W Loutsas; 269.144, Pre 285, NW Arta; 271.622, Eto 940, Lefkas; 273.098, Lef 158, Vasiliki

Cynoglossum columnae

265.713, The 422, Platanina; 267.060, Pre 209, SO Myrsini; 268.141, Pre 250, NNW Louros; 268.357, Pre 258, S Vrysoula; 268.536, Pre 263, S Thesprotiko; 269.483, Eto 899, Komboti; 269.892, Art 260, N Komboti; 270.542, Art 195, NW Diasello; 271.022, Eto 932, Amfilochia; 272.370, Lef 134, SO Exanthia; 273.197, Art 214, NO Arta; 273.227, Art 215, SW Ano Kalandini; 273.684, Art 232, SO Athamani; 273.740, Art 235, SO Athamani; 274.185, Art 252, SW Tetrakomo; 274.952, Kar 288, SW Platanina

Cynoglossum creticum

obs., Pre 267, SO Stefani; obs., Pre 259, Vrysoula; obs., Pre 255, SSO Vrysoula; obs., Pre 237, W Louros; 265.993, Pre 170, O Parga; 265.994, Pre 170, O Parga; 266.290,

Pre 182, W Agia; 266.424, Pre 187, NW Kanallaki; 266.559, Pre 191, NW Loutsa; 266.675, Pre 194, SO Loutsa; 266.872, Pre 203, SO Kanallaki; 266.953, Pre 205, SO Skepasti; 267.614, Pre 231, SW Kassopi; 267.787, Pre 237, W Louros; 267.857, Pre 241, W Louros; 268.274, Pre 254, SSO Vrysoula; 268.327, Pre 256, Vrysoula; 268.523, Pre 263, S Thesprotiko; 268.657, Pre 270, Strongyli; 269.033, Pre 281, Assos; 269.300, Art 192, NW Koronisia; 269.570, Eto 902, O Komboti; 269.832, Eto 911, NW Patriopoulo; 270.146, Art 268, O Fotino; 270.332, Eto 926, O Anixiatiko; 270.941, Art 212, SW Peranthi; 273.393, Art 222, W Vourgareli; 273.722, Art 234, SO Athamani; 273.846, Art 238, W Mesounda; 273.918, Art 242, SW Vourgareli; 273.967, Art 243, SW Vourgareli; 274.081, Art 248, SW Vourgareli; 274.283, Art 255, SW Tetrakomo; 274.733, Kar 279, SW Mouzaki; 275.365, Ioa 1053, W Votonosi

Cynoglossum officinale

267.603, Pre 231, SW Kassopi; 268.668, Pre 271, S Thesprotiko; 268.844, Pre 277, Platania; 268.973, Pre 281, Assos; 269.128, Pre 285, NW Arta; 269.701, Eto 907, W Floriada; 272.833, Lef 150, S Hortata; 274.383, Art 258, N Ano Kalandini; 275.104, Kar 293, O Argitheia

Cynoglossum pustulatum subsp. parvifolium

265.882, Pre 166, N Ammoudia; 268.080, Eto 949, WSW Vonitsa; 272.500, Lef 139, NO Hortata

Cynosurus cristatus

274.628, Kar 277, SW Mouzaki; 274.723, Kar 279, SW Mouzaki

Cynosurus echinatus

266.337, Pre 183, ONO Ammoudia; 267.343, Pre 219, Kanalli; 267.447, Pre 221, N Preveza; 267.570, Pre 228, NO Preveza; 267.978, Eto 945, S Preveza; 267.992, Eto 945, S Preveza; 268.206, Pre 251, NNW Louros; 268.288, Pre 254, SSO Vrysoula; 268.765, Pre 272, S Thesprotiko; 268.950, Pre 279, S Assos; 269.272, Art 191, N Koronisia; 269.455, Eto 899, Komboti; 270.043, Art 264, Fotino; 270.167, Eto 922, S Menidi; 270.246, Eto 923, S Menidi; 270.410, Eto 930, O Loutro; 270.772, Art 205, SO Arta; 270.898, Art 210, Peranthi; 270.992, Eto 931, N Amfilochia; 271.178, Eto 938, SO Drymos; 271.217, Lef 099, W Lefkas; 271.412, Lef 104, Paralia Kathisma; 271.426, Lef 105, SSW Ag. Nikitas; 271.476, Lef 108, Lefkas; 271.533, Lef 109, Lefkas; 271.646, Eto 941, SW Peratia; 271.766, Lef 114, S Lefkas; 271.935, Lef 118, Lazarata; 272.053, Lef 123, S Lefkas; 272.354, Lef 134, SO Exanthia; 272.623, Lef 144, S Hortata; 272.874, Lef 150, S Hortata; 273.130, Art 213, NO Arta; 273.579, Art 228, N Anemorrachi; 273.998, Art 245, SW Vourgareli; 274.209, Art 252, SW Tetrakomo; 274.424, Art 259, N Ano Kalandini; 274.460, Tri 447, Pyli; 274.525, Tri 449, O Pyli; 274.587, Kar 275, S Mouzaki; 274.927, Kar 287, Platanina; 275.057, Kar 291, SW Platanina; 275.134, Kar 294, O Argitheia; 275.196, Kar 297, NO Argitheia; 275.246, Tri 450, W Kalambaka

Cynosurus effusus

266.441, Pre 188, NO Kanallaki; 268.262, Pre 254, SSO Vrysoula; 272.416, Lef 135, W Karya; 273.752, Art 235, SO Athamani

Cyperus capitatus

266.721, Pre 195, S Vrachos; 267.187, Pre 213, SO Kastrosikia; 268.026, Eto 946, S Preveza

Cyperus longus

267.156, Pre 212, SO Kastrosikia; 267.463, Pre 222, Nikopolis; 267.535, Pre 226, N Preveza; 267.732, Pre 235, WSW Iouros; 267.942, Pre 243, SW Preveza; 267.970, Eto 945, S Preveza; 268.059, Eto 947, SSO Preveza; 270.269, Eto 924, Anixiatiko; 270.701, Art 203, SO Arta; 271.474, Lef 108, Lefkas; 272.072, Lef 123, S Lefkas

Cytisus villosus

268.054, Eto 947, SSO Preveza; 269.754, Eto 908, W Floriada

Dactylis glomerata

obs., Eto 948, SSO Preveza; obs., Pre 243, SW Preveza; obs., Pre 169, O Parga

Dactylis glomerata subsp. glomerata

266.517, Pre 190, NO Kanallaki; 268.263, Pre 254, SSO Vrysoula; 268.939, Pre 279, S Assos; 273.296, Art 219, NO Arta; 273.658, Art 231, S Athamani; 273.825, Art 237, W Mesounda; 274.194, Art 252, SW Tetrakomo; 274.700, Kar 278, SW Mouzaki; 274.806, Kar 281, SW Mouzaki; 274.959, Kar 288, SW Platania; 275.081, Kar 292, O Argitheia; 275.258, Tri 450, W Kalambaka

Dactylis glomerata subsp. hackelii

271.570, Lef 110, Lefkas

Dactylis glomerata subsp. hispanica

265.642, The 419, S Igoumenitsa; 265.967, Pre 169, O Parga; 266.045, Pre 174, O Parga; 266.495, Pre 189, NO Kanallaki; 267.141, Pre 211, NW Preveza; 267.344, Pre 219, Kanalli; 267.488, Pre 223, Nikopolis; 267.645, Pre 231, SW Kassopi; 267.911, Pre 242, N Mytikas; 268.159, Pre 250, NNW Louros; 268.565, Pre 264, S Thesprotiko; 268.846, Pre 277, Platania; 269.111, Pre 285, NW Arta; 269.323, Art 193, NW Koronisia; 269.522, Eto 900, Komboti; 269.651, Eto 905, W Floriada; 269.855, Eto 912, NW Patriopoulo; 269.943, Art 260, N Komboti; 270.224, Eto 922, S Menidi; 270.693, Art 202, SO Klidi; 270.895, Art 210, Peranthi; 270.978, Eto 931, N Amfilochia; 271.228, Lef 099, W Lefkas; 271.252, Lef 99, W Lefkas; 271.341, Lef 101, SW Tsoukalades; 271.742, Lef 114, S Lefkas; 272.138, Lef 125, S Lygia; 272.384, Lef 134, SO Exanthia; 272.634, Lef 144, S Hortata; 272.673, Lef 145, O Komilio; 272.946, Lef 152, S Hortata; 273.411, Art 222, W Vourgareli; 273.517, Art 228, N Anemorrachi; 274.151, Art 251, SW Vourgareli; 274.427, Art 259, N Ano Kalandini; 274.494, Tri 448, Pyli

Dasypyrum villosum

obs., Eto 899, Komboti; obs., Pre 275, N Thesprotiko; obs., Pre 254, SSO Vrysoula; obs., Eto 950, WSW Vonitsa; obs., Eto 947, SSO Preveza; 265.986, Pre 169, O Parga; 266.264, Pre 181, W Agia; 266.434, Pre 187, NW Kanallaki; 267.105, Pre 210, NW Preveza; 267.278, Pre 217, N Nea Sinopi; 267.478, Pre 223, Nikopolis; 267.617, Pre 231, SW Kassopi; 267.818, Pre 240, SW Louros; 267.889, Pre 242, N Mytikas; 268.211, Pre 251, NNW Louros; 268.704, Pre 271, S Thesprotiko; 268.877, Pre 277, Platania; 269.024, Pre 281, Assos; 269.424, Eto 899, Komboti; 269.479, Eto 899,

Komboti; 269.656, Eto 905, W Floriada; 269.905, Art 260, N Komboti; 270.323, Eto 926, O Anixiatiko; 270.501, Art 194, Petas; 270.533, Art 195, NW Diasello; 270.720, Art 204, SO Arta; 270.890, Art 210, Peranthi; 270.960, Eto 931, N Amfilochia; 271.056, Eto 934, NO Amfilochia; 271.089, Eto 936, SO Sparto; 271.216, Lef 099, W Lefkas; 271.254, Lef 099, W Lefkas; 271.429, Lef 105, SSW Ag. Nikitas; 271.484, Lef 108, Lefkas; 271.788, Lef 114, S Lefkas; 271.895, Lef 118, Lazarata; 272.658, Lef 145, O Komilio; 272.851, Lef 150, S Hortata; 273.016, Lef 154, SO Nikolis; 273.174, Art 213, NO Arta; 273.237, Art 215, SW Ano Kalendini; 273.278, Art 218, SW Ano Kalendini; 273.576, Art 228, N Anemorrachi; 273.728, Art 234, SO Athamani; 273.882, Art 240, W Mesounda; 273.952, Art 243, SW Vourgareli; 274.451, Tri 447, Pyli; 274.495, Tri 448, Pyli; 274.755, Kar 279, SW Mouzaki; 274.876, Kar 286, N Platania; 275.206, Kar 297, NO Argitheia

Daucus carota

268.544, Pre 263, S Thesprotiko

Daucus carota subsp. carota

268.048, Eto 947, SSO Preveza; 269.102, Pre 284, Louros; 274.561, Kar 274, N Mouzaki

Daucus carota subsp. drepanensis

271.519, Lef 109, Lefkas

Daucus carota subsp. major

267.493, Pre 223, Nikopolis

Daucus carota subsp. maximus

265.863, Pre 164, Ammoudia; 271.571, Lef 111, Lefkas

Daucus guttatus subsp. guttatus

271.541, Lef 109, Lefkas

Desmazeria marina

271.526, Lef 109, Lefkas; 273.102, Lef 158, Vasiliki

Dianthus viscidus

274.543, Tri 449, O Pyli; 274.663, Kar 278, SW Mouzaki; 274.724, Kar 279, SW Mouzaki; 275.020, Kar 290, SW Platania; 275.141, Kar 294, O Argitheia; 275.267, Tri 450, W Kalambaka

Dittrichia viscosa

271.694, Eto 943, N Plagia

Doronicum orientale

273.745, Art 235, SO Athamani

Dorycnium herbaceum

266.531, Pre 190, NO Kanallaki; 266.743, Pre 196, SO Vrachos; 269.600, Eto 904, W Floriada; 270.003, Art 262, W Fotino; 270.527, Art 194, Petas; 272.243, Lef 128, WNW Nidri; 273.023, Lef 155, SO Nikolis; 273.291, Art 219, NO Arta; 273.535, Art 228, N Anemorrachi; 273.915, Art 242, SW Vourgareli; 274.268, Art 254, SW Tetrakomo; 274.400, Art 259, N Ano Kalandini; 274.752, Kar 279, SW Mouzaki; 274.936, Kar 287, Pllatania; 275.324, Tri 454, O Trigonas

Dorycnium hirsutum

obs., Eto 909, Floriada; obs., Pre 259, Vrysoula; obs., Pre 258, S Vrysoula; obs., Pre 254, SSO Vrysoula; obs., Pre 191, NW Loutsa; obs., Pre 179, NW Anthousa; obs., Pre 167, N Ammoudia; 265.624, The 419, S Igoumenitsa; 265.905, Pre 166, N Ammoudia; 266.112, Pre 175, Parga; 266.522, Pre 190, NO Kanallaki; 266.558, Pre 191, NW Loutsa; 266.999, Pre 206, SO Skepasti; 267.147, Pre 211, NW Preveza; 267.370, Pre 220, N Preveza; 268.089, Eto 949, WSW Vonitsa; 268.145, Pre 250, NNW Louros; 269.446, Eto 899, Komboti; 269.919, Art 260, N Komboti; 270.457, Art 194, Petas; 271.271, Lef 099, W Lefkas; 271.359, Lef 102, NO Ag. Nikitas; 271.764, Lef 114, S Lefkas; 271.996, Lef 120, W Pigadisani; 272.136, Lef 125, S Lygia; 272.721, Lef 146, NO Komilio; 272.948, Lef 152, S Hortata; 273.172, Art 213, NO Arta; 273.321, Art 219, NO Arta; 273.537, Art 228, N Anemorrachi; 273.891, Art 240, W Mesounda; 274.273, Art 254, SW Tetrakomo; 274.718, Kar 279, SW Mouzaki

Draba muralis

273.697, Art 233, SO Athamani; 273.784, Art 237, W Mesounda; 274.325, Art 256, SW Tetrakomo

Dryopteridaceae

267.683, Pre 232, Kassopi

Dryopteris pallida

272.269, Lef 129, NNW Nidri; 272.321, Lef 132, SW Drymonas; 272.451, Lef 136, SW Karya

Dysphania botrys

274.496, Tri 448, Pyli

Echium italicum

obs., Eto 902, O Komboti; 268.290, Pre 254, SSO Vrysoula; 271.435, Lef 106, SSW Ag. Nikitas; 274.478, Tri 447, Pyli; 274.841, Kar 284, SW Mouzaki

Echium plantagineum

obs., Pre 275, N Thesprotiko; obs., Pre 267, SO Stefani; obs., Pre 254, SSO Vrysoula; obs., Eto 949, WSW Vonitsa; obs., Eto 947, SSO Preveza; obs., Pre 243, SW Preveza; obs., Pre 237, W Louros; obs., Pre 223, Nikopolis; 265.637, The 419, S Igoumenitsa; 265.769, The 424, Syvota; 265.811, Pre 162, Ammoudia; 266.200, Pre 178, NW Anthousa; 266.371, Pre 185, NO Loutsa; 266.536, Pre 190, NO Kanallaki; 266.716, Pre 195, S Vrachos; 267.024, Pre 207, N Myrsini; 267.091, Pre 210, NW Preveza; 267.292, Pre 217, N Nea Sinopi; 267.397, Pre 220, N Preveza; 267.561, Pre 228, NO Preveza; 267.863, Pre 242, N Mytikas; 267.984, Eto 945, S Preveza; 268.183, Pre 250, NNW

Louros; 268.320, Pre 256, Vrysoula; 268.430, Pre 260, O Louros; 268.711, Pre 271, S Thesprotiko; 268.932, Pre 279, S Assos; 268.972, Pre 281, Assos; 269.137, Pre 285, NW Arta; 269.219, Art 189, N Koronisia; 269.311, Art 192, NW Koronisia; 269.423, Eto 899, Komboti; 269.901, Art 260, N Komboti; 270.185, Eto 922, S Menidi; 270.778, Art 205, SO Arta; 270.967, Eto 931, N Amfilochia; 271.185, Eto 938, SO Drymos; 271.253, Lef 099, W Lefkas; 271.485, Lef 108, Lefkas; 271.664, Eto 941, SW Peratia; 271.852, Lef 117, SSW Lefkas; 271.907, Lef 118, Lazarata; 272.143, Lef 125, S Lygia; 273.012, Lef 154, SO Nikolis

Eleocharis palustris

268.623, Pre 267, SO Stefani

Elytrigia juncea

266.496, Pre 189, NO Kanallaki

Enarthrocarpus arcuatus

272.070, Lef 123, S Lefkas

Epilobium parviflorum

273.903, Art 241, Vourgareli

Epipactis microphylla

275.018, Kar 290, SW Platania

Equisetum

267.360, Pre 220, N Preveza

Equisetum arvense

273.741, Art 235, SO Athamani; 274.444, Art 259, N Ano Kalandini; 275.035, Kar 290, SW Platania; 275.065, Kar 292, O Argithea

Equisetum ramosissimum

265.870, Pre 165, N Ammoudia; 266.403, Pre 185, NO Loutsa; 266.796, Pre 198, N Riza; 267.162, Pre 212, SO Kastrosikia; 267.805, Pre 239, SW Louros; 268.454, Pre 260, O Louros; 269.162, Pre 286, W arta; 269.190, Art 187, W Arta; 269.726, Eto 908, W Floriada; 270.713, Art 204, SO Arta

Equisetum telmateia

266.402, Pre 185, NO Loutsa; 267.280, Pre 217, N Nea Sinopi; 272.996, Lef 153, S Manasi; 274.598, Kar 276, SW Mouzaki; 275.356, Ioa 1053, W Votonosi

Erica arborea

269.738, Eto 908, W Floriada

Erigeron annuus

273.902, Art 241, Vourgareli

Erigeron bonariensis

267.206, Pre 214, SO Kastrosikia; 267.336, Pre 219, Kanalli; 267.852, Pre 241, W Louros; 267.998, Eto 945, S Preveza; 269.293, Art 192, NW Koronisia; 270.053, Art 264, Fotino; 271.273, Lef 099, W Lefkas

Erigeron canadensis

268.099, Eto 949, WSW Vonitsa; 274.583, Kar 275, S Mouzaki

Erigeron sumatrensis

266.108, Pre 175, Parga; 266.169, Pre 177, Anthousa; 266.461, Pre 188, NO Kanallaki; 268.464, Pre 261, ONO Louros; 269.411, Eto 898, N Menidi; 269.572, Eto 902, O Komboti; 271.976, Lef 119, SW Pigadisani

Erodium cicutarium

265.830, Pre 162, Ammoudia; 265.839, Pre 162, Ammoudia; 266.334, Pre 183, ONO Ammoudia; 266.360, Pre 184, OSO Ammoudia; 266.573, Pre 191, NW Loutsa; 266.929, Pre 204, SO Skepasti; 267.534, Pre 226, N Preveza; 267.706, Pre 234, Zalongo; 267.910, Pre 242, N Mytikas; 267.995, Eto 945, S Preveza; 268.178, Pre 250, NNW Louros; 268.411, Pre 260, O Louros; 268.560, Pre 264, S Thesprotiko; 268.693, Pre 271, S Thesprotiko; 268.799, Pre 274, N Thesprotiko; 269.143, Pre 285, NW Arta; 269.450, Eto 899, Komboti; 269.929, Art 260, N Komboti; 270.048, Art 264, Fotino; 271.142, Eto 937, Loutraki; 272.341, Lef 133, SW Drymonas; 272.621, Lef 144, S Hortata; 272.829, Lef 150, S Hortata; 272.883, Lef 150, S Hortata; 273.913, Art 242, SW Vourgareli; 274.075, Art 247, SW Vourgareli; 274.302, Art 255, SW Tetrakomo; 274.488, Tri 448, Pyli; 275.120, Kar 294, O Argitheia

Erodium malacoides

obs., Pre 191, NW Loutsa; 265.655, The 420, Platania; 265.840, Pre 163, Ammoudia; 266.020, Pre 171, O Parga; 266.133, Pre 176, NW Parga; 266.365, Pre 185, NO Loutsa; 266.606, Pre 191, NW Loutsa; 267.361, Pre 220, N Preveza; 267.699, Pre 234, Zalongo; 268.590, Pre 266, SO Stefani; 268.808, Pre 275, N Thesprotiko; 268.862, Pre 277, Platania; 270.014, Art 262, W Fotino; 270.298, Eto 925, W Anixiatiko; 270.926, Art 211, Peranthi; 271.305, Lef 100, W Lefkas; 271.769, Lef 114, S Lefkas; 271.973, Lef 119, SW Pigadisani; 272.896, Lef 150, S Hortata

Eruca vesicaria

266.225, Pre 178, NW Anthousa; 267.781, Pre 237, W Louros; 269.183, Art 187, W Arta

Erucaria hispanica

266.395, Pre 185, NO Loutsa

Eryngium amethystinum

271.693, Eto 943, N Plagia

Erysimum crassistylum

266.873, Pre 203, SO Kanallaki; 274.550, Kar 274, N Mouzaki; 274.566, Kar 275, S Mouzaki; 274.757, Kar 279, SW Mouzaki; 274.780, Kar 280, SW Mouzaki; 274.810,

Kar 281, SW Mouzaki; 274.850, Kar 286, N Platania; 274.909, Kar 287, Pllatania; 274.940, Kar 287, Pllatania; 275.053, Kar 291, SW Platania; 275.082, Kar 292, O Argitheia; 275.203, Kar 297, NO Argitheia

Erysimum cuspidatum

275.162, Kar 296, NO Argitheia

Erysimum graecum

272.402, Lef 134, SO Exanthia; 272.560, Lef 142, N Hortata

Erysimum linariifolium

271.921, Lef 118, Lazarata; 272.011, Lef 121, W Pigadisani; 272.464, Lef 136, SW Karya; 272.645, Lef 144, S Hortata

Erysimum microstylum

266.854, Pre 202, SO Kanallaki; 272.454, Lef 136, SW Karya; 272.841, Lef 150, S Hortata; 275.088, Kar 292, O Argitheia; 275.164, Kar 296, NO Argitheia

Euphorbia aleppica

265.734, The 423, Syvota; 266.052, Pre 174, O Parga; 267.211, Pre 214, SO Kastrosikia; 267.734, Pre 235, WSW Iouros; 269.669, Eto 906, W Floriada; 270.368, Eto 928, O Loutro; 272.547, Lef 141, NO Hortata; 272.971, Lef 152, S Hortata; 272.987, Lef 152, S Hortata; 273.192, Art 214, NO Arta; 273.240, Art 215, SW Ano Kalendini; 274.035, Art 246, SW Vourgareli; 275.409, Lef 144, S Hortata

Euphorbia amygdaloides

274.275, Art 254, SW Tetrakomo

Euphorbia aulacosperma

271.146, Eto 937, Loutraki

Euphorbia exigua

270.010, Art 262, W Fotino; 271.990, Lef 120, W Pigadisani; 272.828, Lef 149, S Athani; 274.042, Art 246, SW Vourgareli; 274.380, Art 258, N Ano Kalandini; 275.473, Lef 149, S Athani

Euphorbia falcata

270.481, Art 194, Petas; 271.988, Lef 120, W Pigadisani; 274.669, Kar 278, SW Mouzaki; 275.278, Tri 451, SO Orthovouni

Euphorbia glabrifolia

275.308, Tri 453, OSO Trigonas

Euphorbia helioscopia

obs., Pre 282, N Assos; obs., Pre 276, N Thesprotiko; obs., Eto 945, S Preveza; obs., Pre 243, SW Preveza; obs., Pre 207, N Myrsini; obs., Pre 196, SO Vrachos; obs., Pre 167, N Ammoudia; obs., Pre 162, Ammoudia; 265.630, The 419, S Igoumenitsa;

266.005, Pre 170, O Parga; 266.152, Pre 176, NW Parga; 266.384, Pre 185, NO Loutsa; 266.572, Pre 191, NW Loutsa; 266.875, Pre 203, SO Kanallaki; 267.186, Pre 213, SO Kastrosikia; 267.424, Pre 221, N Preveza; 267.704, Pre 234, Zalongo; 267.901, Pre 242, N Mytikas; 268.254, Pre 253, NNW Louros; 268.508, Pre 262, S Thesprotiko; 268.729, Pre 271, S Thesprotiko; 269.072, Pre 282, N Assos; 269.467, Eto 899, Komboti; 269.813, Eto 910, O Floriada; 270.017, Art 262, W Fotino; 270.591, Art 196, NW Diasello; 270.972, Eto 931, N Amfilochia; 272.491, Lef 138, W Enklouvi; 272.668, Lef 145, O Komilio; 272.903, Lef 151, S Hortata

Euphorbia hirsuta

273.096, Lef 158, Vasiliki

Euphorbia myrsinites

272.461, Lef 136, SW Karya; 273.381, Art 221, W Vourgareli; 273.770, Art 236, W Mesounda; 273.875, Art 239, W Mesounda; 274.232, Art 252, SW Tetrakomo; 274.835, Kar 284, SW Mouzaki

Euphorbia peplus

265.626, The 419, S Igoumenitsa; 265.920, Pre 166, N Ammoudia; 265.964, Pre 168, N Ammoudia; 266.039, Pre 173, O Parga; 266.063, Pre 174, O Parga; 266.085, Pre 175, Parga; 266.233, Pre 179, NW Anthousa; 266.492, Pre 189, NO Kanallaki; 266.580, Pre 191, NW Loutsa; 266.896, Pre 204, SO Skepasti; 267.188, Pre 213, SO Kastrosikia; 267.325, Pre 218, O Nea Sinopi; 267.515, Pre 224, NO Nikopolis; 267.657, Pre 232, Kassopi; 267.873, Pre 242, N Mytikas; 268.120, Eto 950, WSW Vonitsa; 268.233, Pre 252, NNW Louros; 268.395, Pre 259, Vrysoula; 268.486, Pre 261, ONO Louros; 268.775, Pre 273, Thesprotiko; 268.897, Pre 277, Platania; 268.937, Pre 279, S Assos; 269.266, Art 190, N Koronisia; 269.364, Eto 896, Menidi; 269.549, Eto 901, SO Komboti; 269.840, Eto 911, NW Patriopoulo; 270.211, Eto 922, S Menidi; 270.313, Eto 926, O Anixiatiko; 270.398, Eto 930, O Loutro; 270.709, Art 203, SO Arta; 270.915, Art 210, Peranthi; 271.310, Lef 100, W Lefkas; 271.366, Lef 102, NO Ag. Nikitas; 271.793, Lef 114, S Lefkas; 271.839, Lef 116, SSW Lefkas; 272.016, Lef 122, S Lefkas; 272.599, Lef 143, Hortata; 272.773, Lef 148, S Dragano; 272.893, Lef 150, S Hortata; 273.079, Lef 156, SO Ag. Petro; 273.482, Art 226, W Kypseli; 273.990, Art 244, SW Vourgareli; 274.046, Art 246, SW Vourgareli

Euphorbia prostrata

274.500, Tri 448, Pyli; 274.539, Tri 449, O Pyli; 274.708, Kar 278, SW Mouzaki

Euphorbia rigida

271.542, Lef 109, Lefkas; 271.575, Lef 111, Lefkas

Euphorbia taurinensis

270.695, Art 202, SO Klidi; 273.754, Art 235, SO Athamani; 274.418, Art 259, N Ano Kalandini; 274.774, Kar 280, SW Mouzaki; 275.285, Tri 451, SO Orthovouni

Euphorbia terracina

265.794, Pre 162, Ammoudia; 267.867, Pre 242, N Mytikas; 267.999, Eto 945, S Preveza

Euphorbia valerianifolia

265.683, The 421, Platania; 266.377, Pre 185, NO Loutsa; 266.390, Pre 185, NO Loutsa; 267.965, Pre 243, SW Preveza; 270.944, Art 212, SW Peranthi; 272.074, Lef 123, S Lefkas; 274.517, Tri 448, Pyli; 274.528, Tri 449, O Pyli

Euphorbia villosa

267.425, Pre 221, N Preveza

Fallopia convolvulus

272.029, Lef 122, S Lefkas; 274.504, Tri 448, Pyli

Ferulago nodosa

271.372, Lef 102, NO Ag. Nikitas; 271.820, Lef 116, SSW Lefkas; 272.302, Lef 131, W Drymonas; 272.456, Lef 136, SW Karya; 272.633, Lef 144, S Hortata

Festuca

271.999, Lef 121, W Pigadisani; 272.303, Lef 131, W Drymonas; 272.749, Lef 147, Komilio; 272.854, Lef 150, S Hortata; 273.682, Art 232, SO Athamani; 273.896, Art 240, W Mesounda; 274.244, Art 253, SW Tetrakomo; 274.309, Art 255, SW Tetrakomo; 274.716, Kar 279, SW Mouzaki; 274.825, Kar 283, SW Mouzaki; 274.949, Kar 288, SW Platania; 275.148, Kar 295, NO Argitheia; 275.237, Kar 298, NO Argitheia; 275.239, Kar 298, NO Argitheia; 275.465, Kar 289, SW Platania

Festuca arundinacea

267.499, Pre 223, Nikopolis; 270.540, Art 195, NW Diasello; 270.567, Art 195, NW Diasello; 273.351, Art 220, NO Arta; 275.337, Ioa 1052, WSW Metsovo; 275.374, Ioa 1055, NO Analipsi

Ficus carica

obs., Pre 204, SO Skepasti

Filago arvensis

275.001, Kar 289, SW Platania; 275.287, Tri 452, NW Orthovouni

Filago eriocephala

272.509, Lef 139, NO Hortata; 273.028, Lef 155, SO Nikolis; 273.065, Lef 156, SO Ag. Petro; 273.066, Lef 156, SO Ag. Petro; 274.505, Tri 448, Pyli; 274.690, Kar 278, SW Mouzaki

Filago gallica

269.686, Eto 906, W Floriada; 269.954, Art 260, N Komboti; 272.265, Lef 129, NNW Nidri; 273.027, Lef 155, SO Nikolis; 273.530, Art 228, N Anemorrachi; 274.117, Art 249, SW Vourgareli

Filago pyramidata

266.650, Pre 192, SO Loutsas; 266.808, Pre 199, W Riza; 267.744, Pre 235, WSW Louros; 269.541, Eto 901, SO Komboti; 269.620, Eto 904, W Floriada; 270.086, Art 266, O Fotino; 270.139, Art 267, O Fotino; 270.370, Eto 928, O Loutro; 270.426, Art 194, Petas; 270.622, Art 197, W Diasello; 270.686, Art 201, NW Klidi; 270.929, Art 211, Peranthi; 271.016, Eto 932, Amfilochia; 271.785, Lef 114, S Lefkas; 271.855, Lef 117, SSW Lefkas; 272.787, Lef 148, S Dragano; 272.817, Lef 149, S Athani; 272.960, Lef 152, S Hortata; 273.196, Art 214, NO Arta; 274.107, Art 249, SW Vourgareli; 274.506, Tri 448, Pyli; 274.514, Tri 448, Pyli; 274.574, Kar 275, S Mouzaki; 274.845, Kar 285, NO Platania; 275.271, Tri 450, W Kalambaka; 275.274, Tri 451, SO Orthovouni; 275.431, Kar 285, NO Platania

Filipendula vulgaris

275.325, Tri 454, O Trigonas

Fragaria vesca

273.395, Art 222, W Vourgareli; 273.587, Art 229, N Anemorrachi; 273.654, Art 231, S Athamani; 273.803, Art 237, W Mesounda; 275.338, Ioa 1052, WSW Metsovo; 275.411, Art 229, N Anemorrachi

Fraxinus ornus

274.734, Kar 279, SW Mouzaki

Fumana arabica

266.562, Pre 191, NW Loutsas; 266.642, Pre 192, SO Loutsas

Fumana bonapartei

271.332, Lef 101, SW Tsoukalades

Fumana procumbens

272.467, Lef 137, Karya

Fumana thymifolia

265.924, Pre 167, N Ammoudia; 266.180, Pre 178, NW Anthousa; 266.286, Pre 182, W Agia; 266.535, Pre 190, NO Kanallaki; 266.810, Pre 199, W Riza; 266.959, Pre 205, SO Skepasti; 269.674, Eto 906, W Floriada; 270.523, Art 194, Petas; 271.993, Lef 120, W Pigadisani; 272.765, Lef 147, Komilio

Fumaria capreolata

265.658, The 420, Platania; 265.737, The 423, Syvota; 265.756, The 424, Syvota; 265.829, Pre 162, Ammoudia; 266.415, Pre 186, Kastri; 266.693, Pre 194, SO Loutsas; 267.423, Pre 221, N Preveza; 267.430, Pre 221, N Preveza; 267.519, Pre 224, NO Nikopolis; 267.870, Pre 242, N Mytikas; 267.894, Pre 242, N Mytikas; 268.122, Eto 950, WSW Vonitsa; 268.499, Pre 261, ONO Louros; 269.243, Art 189, N Koronisia; 269.356, Eto 896, Menidi; 269.534, Eto 901, SO Komboti; 270.199, Eto 922, S Menidi; 270.346, Eto 927, Loutro; 270.706, Art 203, SO Arta; 270.931, Art 211, Peranthi; 271.111, Eto 936, SO Sparto; 271.312, Lef 100, W Lefkas; 271.650, Eto 941, SW Peratia; 271.962, Lef 119, SW Pigadisani

Fumaria kralikii

266.273, Pre 181, W Agia; 267.682, Pre 232, Kassopi

Fumaria officinalis

obs., Eto 901, SO Komboti; obs., Pre 255, SSO Vrysoula; obs., Eto 945, S Preveza; obs., Pre 243, SW Preveza; obs., Pre 187, NW Kanallaki; 265.681, The 421, Platania; 265.754, The 424, Syvota; 266.022, Pre 171, O Parga; 266.354, Pre 184, OSO Ammoudia; 266.679, Pre 194, SO Loutsa; 266.931, Pre 204, SO Skepasti; 267.169, Pre 212, SO Kastrosikia; 267.268, Pre 217, N Nea Sinopi; 267.454, Pre 222, Nikopolis; 267.456, Pre 222, Nikopolis; 267.517, Pre 224, NO Nikopolis; 267.624, Pre 231, SW Kassopi; 267.882, Pre 242, N Mytikas; 268.185, Pre 250, NNW Louros; 268.497, Pre 261, ONO Louros; 268.642, Pre 269, S Petra; 268.770, Pre 273, Thesprotiko; 268.898, Pre 277, Platania; 269.007, Pre 281, Assos; 269.298, Art 192, NW Koronisia; 269.491, Eto 899, Komboti; 270.058, Art 265, Fotino; 270.359, Eto 927, Loutro; 270.466, Art 194, Petas; 270.548, Art 195, NW Diasello; 270.729, Art 204, SO Arta; 271.137, Eto 937, Loutraki; 271.293, Lef 100, W Lefkas; 271.841, Lef 116, SSW Lefkas; 271.944, Lef 118, Lazarata; 272.427, Lef 135, W Karya; 272.686, Lef 145, O Komilio; 272.875, Lef 150, S Hortata; 273.081, Lef 156, SO Ag. Petro; 274.921, Kar 287, Pllatania; 274.998, Kar 289, SW Platania

Fumaria parviflora

265.678, The 421, Platania; 272.474, Lef 137, Karya; 272.530, Lef 140, NO Hortata; 272.698, Lef 145, O Komilio

Fumaria petteri

270.064, Art 265, Fotino; 271.975, Lef 119, SW Pigadisani

Gagea graeca

272.460, Lef 136, SW Karya

Galactites tomentosa

obs., Eto 904, W Floriada; obs., Eto 948, SSO Preveza; 265.633, The 419, S Igoumenitsa; 265.962, Pre 168, N Ammoudia; 266.459, Pre 188, NO Kanallaki; 266.518, Pre 190, NO Kanallaki; 266.711, Pre 194, SO Loutsa; 267.084, Pre 210, NW Preveza; 267.350, Pre 219, Kanalli; 267.377, Pre 220, N Preveza; 267.888, Pre 242, N Mytikas; 267.977, Eto 945, S Preveza; 268.214, Pre 251, NNW Louros; 269.098, Pre 284, Louros; 269.288, Art 191, N Koronisia; 269.409, Eto 898, N Menidi; 270.342, Eto 926, O Anixiatiko; 270.753, Art 205, SO Arta; 270.976, Eto 931, N Amfilochia; 271.214, Lef 099, W Lefkas; 271.457, Lef 107, S Ag. Nikitas; 271.499, Lef 108, Lefkas; 271.671, Eto 941, SW Peratia; 272.135, Lef 125, S Lygia; 273.011, Lef 154, SO Nikolis

Galega officinalis

266.430, Pre 187, NW Kanallaki; 267.297, Pre 217, N Nea Sinopi; 267.803, Pre 239, SW Louros; 269.094, Pre 284, Louros; 269.234, Art 189, N Koronisia

Die Bestimmung der Galium-Belege, vor allem des Galium mollugo-Komplexes, muss als vorläufig angesehen werden.

Galium absurdum

271.848, Lef 117, SSW Lefkas; 272.214, Lef 128, WNW Nidri; 272.288, Lef 130, SO Karya; 272.291, Lef 131, W Drymonas; 272.364, Lef 134, SO Exanthia; 272.569, Lef 142, N Hortata; 273.032, Lef 155, SO Nikolis; 273.309, Art 219, NO Arta

Galium advenum

271.364, Lef 102, NO Ag. Nikitas; 271.374, Lef 103, NO Ag. Nikitas; 271.381, Lef 103, NO Ag. Nikitas; 273.258, Art 217, SW Ano Kalendini; 273.467, Art 225, O Kypseli; 273.971, Art 243, SW Vourgareli; 274.050, Art 246, SW Vourgareli; 274.407, Art 259, N Ano Kalandini

Galium anisophyllon

274.988, Kar 288, SW Platania

Galium aparine

obs., Pre 281, Assos; obs., Pre 240, SW Louros; obs., Pre 191, NW Loutsa; obs., Pre 186, Kastri; 265.694, The 421, Plataria; 266.076, Pre 174, O Parga; 266.284, Pre 181, W Agia; 266.782, Pre 198, N Riza; 267.035, Pre 208, O Myrsini; 267.218, Pre 214, SO Kastrosikia; 267.445, Pre 221, N Preveza; 267.669, Pre 232, Kassopi; 267.897, Pre 242, N Mytikas; 268.192, Pre 251, NNW Louros; 268.459, Pre 260, O Louros; 268.721, Pre 271, S Thesprotiko; 269.145, Pre 285, NW Arta; 269.237, Art 189, N Koronisia; 269.384, Eto 897, NW Menidi; 269.420, Eto 899, Komboti; 269.707, Eto 907, W Floriada; 270.012, Art 262, W Fotino; 270.215, Eto 922, S Menidi; 270.549, Art 195, NW Diasello; 270.747, Art 204, SO Arta; 271.154, Eto 937, Loutraki; 271.451, Lef 107, S Ag. Nikitas; 272.015, Lef 122, S Lefkas; 272.412, Lef 135, W Karya; 272.637, Lef 144, S Hortata; 272.895, Lef 150, S Hortata; 273.564, Art 228, N Anemorrachi; 273.819, Art 237, W Mesounda; 274.304, Art 255, SW Tetrakomo; 274.699, Kar 278, SW Mouzaki; 274.731, Kar 279, SW Mouzaki; 274.939, Kar 287, Platania

Galium circae

271.424, Lef 105, SSW Ag. Nikitas; 272.762, Lef 147, Komilio; 272.825, Lef 149, S Athani; 272.912, Lef 151, S Hortata

Galium debile

266.412, Pre 186, Kastri; 267.465, Pre 222, Nikopolis; 268.608, Pre 267, SO Stefani; 269.160, Pre 286, W arta; 269.290, Art 192, NW Koronisia; 270.254, Eto 924, Anixiatiko; 270.782, Art 206, Alykes; 270.945, Art 212, SW Peranthi

Galium divaricatum

265.777, The 424, Syvota; 271.578, Lef 111, Lefkas; 272.908, Lef 151, S Hortata; 273.082, Lef 156, SO Ag. Petro; 274.653, Kar 278, SW Mouzaki; 275.451, Lef 151, S Hortata

Galium heldreichii

275.249, Tri 450, W Kalambaka; 275.373, Ioa 1055, NO Analipsi

Galium intricatum

268.204, Pre 251, NNW Louros; 268.947, Pre 279, S Assos; 269.132, Pre 285, NW Arta; 269.963, Art 261, N Komboti; 270.179, Eto 922, S Menidi; 270.917, Art 210, Peranthi; 271.078, Eto 935, NO Amfilochia; 271.097, Eto 936, SO Sparto; 271.659, Eto 941, SW Peratia; 271.779, Lef 114, S Lefkas; 271.928, Lef 118, Lazarata; 272.108, Lef 125, S Lygia; 272.195, Lef 127, W Nidri; 272.345, Lef 133, SW Drymonas; 272.419, Lef 135, W Karya; 272.591, Lef 143, Hortata; 272.738, Lef 146, NO Komilio; 274.548, Tri 449, O Pyli; 274.586, Kar 275, S Mouzaki

Galium murale

266.018, Pre 171, O Parga; 272.647, Lef 144, S Hortata; 272.771, Lef 148, S Dragano; 272.800, Lef 149, S Athani

Galium peloponnesiacum

272.644, Lef 144, S Hortata

Galium pseudaristatum

266.816, Pre 200, Ammoudia

Galium rotundifolium

273.863, Art 239, W Mesounda

Galium speciosum

266.824, Pre 201, SO Kanallaki; 269.517, Eto 900, Komboti; 274.212, Art 252, SW Tetrakomo; 274.536, Tri 449, O Pyli; 274.638, Kar 277, SW Mouzaki; 274.832, Kar 284, SW Mouzaki

Galium tricornutum

267.574, Pre 229, NO Preveza; 268.415, Pre 260, O Louros; 272.432, Lef 135, W Karya

Galium verticillatum

275.111, Kar 293, O Argithea

Gaudinia fragilis

265.984, Pre 169, O Parga; 267.140, Pre 211, NW Preveza; 267.311, Pre 218, O Nea Sinopi; 267.354, Pre 220, N Preveza; 267.796, Pre 238, Oropos; 268.006, Eto 945, S Preveza; 268.079, Eto 948, SSO Preveza; 268.110, Eto 950, WSW Vonitsa; 268.257, Pre 254, SSO Vrysoula; 268.943, Pre 279, S Assos; 269.273, Art 191, N Koronisia; 270.270, Eto 924, Anixiatiko; 270.770, Art 205, SO Arta; 270.816, Art 207, NW Alykes; 270.884, Art 209, Kommeno; 271.165, Eto 938, SO Drymos; 271.281, Lef 099, W Lefkas; 271.562, Lef 110, Lefkas; 271.623, Eto 940, Lefkas; 271.670, Eto 941, SW Peratia; 272.080, Lef 124, S Lefkas; 272.204, Lef 127, W Nidri; 272.276, Lef 130, SO Karya; 273.226, Art 215, SW Ano Kalendini; 273.365, Art 220, NO Arta; 273.572, Art 228, N Anemorrachi; 273.597, Art 229, N Anemorrachi; 274.033, Art 246, SW Vourgareli; 274.535, Tri 449, O Pyli; 274.656, Kar 278, SW Mouzaki; 274.664, Kar 278, SW Mouzaki; 274.725, Kar 279, SW Mouzaki; 275.393, Pre 169, O Parga; 275.394, Eto 945, S Preveza; 275.395, Eto 925, W Anixiatiko; 275.396, Art 229, N Anemorrachi

Genista carinalis

275.301, Tri 453, OSO Trigonas

Genista januensis

275.149, Kar 295, NO Argithea

Geranium asphodeloides

269.639, Eto 905, W Floriada; 269.751, Eto 908, W Floriada; 274.951, Kar 288, SW Platania; 274.991, Kar 289, SW Platania; 275.331, Tri 455, WNW Koridallos

Geranium brutium

obs., Pre 189, NO Kanallaki; 265.618, The 419, S Igoumenitsa; 265.913, Pre 166, N Ammoudia; 265.995, Pre 170, O Parga; 265.999, Pre 170, O Parga; 266.210, Pre 178, NW Anthousa; 266.357, Pre 184, OSO Ammoudia; 266.409, Pre 186, Kastri; 266.860, Pre 202, SO Kanallaki; 266.880, Pre 204, SO Skepasti; 266.950, Pre 204, SO Skepasti; 267.608, Pre 231, SW Kassopi; 268.247, Pre 253, NNW Louros; 268.326, Pre 256, Vrysoula; 268.546, Pre 263, S Thesprotiko; 268.580, Pre 265, S Thesprotiko; 268.742, Pre 272, S Thesprotiko; 269.068, Pre 282, N Assos; 269.465, Eto 899, Komboti; 269.551, Eto 901, SO Komboti; 269.857, Eto 912, NW Patriopoulo; 269.973, Art 261, N Komboti; 270.119, Art 267, O Fotino; 270.498, Art 194, Petas; 271.192, Eto 938, SO Drymos; 271.283, Lef 099, W Lefkas; 271.649, Eto 941, SW Peratia; 271.946, Lef 118, Lazarata; 273.250, Art 216, SW Ano Kalendini; 273.390, Art 221, W Vourgareli; 273.656, Art 231, S Athamani; 273.774, Art 237, W Mesounda; 274.197, Art 252, SW Tetrakomo; 274.437, Art 259, N Ano Kalandini; 274.789, Kar 280, SW Mouzaki; 274.916, Kar 287, Pllatania; 275.051, Kar 291, SW Platania; 275.173, Kar 296, NO Argithea

Geranium columbinum

obs., Pre 256, Vrysoula; obs., Pre 237, W Louros; obs., Pre 207, N Myrsini; 265.939, Pre 167, N Ammoudia; 266.089, Pre 175, Parga; 266.192, Pre 178, NW Anthousa; 266.556, Pre 191, NW Loutsa; 266.738, Pre 196, SO Vrachos; 266.877, Pre 203, SO Kanallaki; 266.981, Pre 206, SO Skepasti; 267.589, Pre 230, NO Preveza; 267.721, Pre 235, WSW louros; 268.279, Pre 254, SSO Vrysoula; 269.074, Pre 282, N Assos; 269.638, Eto 905, W Floriada; 269.841, Eto 911, NW Patriopoulo; 269.971, Art 261, N Komboti; 270.113, Art 267, O Fotino; 270.241, Eto 923, S Menidi; 270.583, Art 196, NW Diasello; 271.991, Lef 120, W Pigadisani; 272.115, Lef 125, S Lygia; 272.927, Lef 151, S Hortata; 273.150, Art 213, NO Arta; 273.311, Art 219, NO Arta; 273.384, Art 221, W Vourgareli; 273.583, Art 228, N Anemorrachi; 273.642, Art 231, S Athamani; 273.818, Art 237, W Mesounda; 273.848, Art 238, W Mesounda; 274.065, Art 247, SW Vourgareli; 274.188, Art 252, SW Tetrakomo; 274.795, Kar 280, SW Mouzaki; 274.985, Kar 288, SW Platania; 275.231, Kar 298, NO Argithea

Geranium dissectum

obs., Pre 254, SSO Vrysoula; obs., Eto 945, S Preveza; obs., Pre 240, SW Louros; obs., Pre 237, W Louros; obs., Pre 223, Nikopolis; obs., Pre 167, N Ammoudia; obs., The 420, Platania; 265.698, The 421, Platania; 266.079, Pre 174, O Parga; 266.393, Pre 185, NO Loutsa; 266.749, Pre 196, SO Vrachos; 267.160, Pre 212, SO Kastrosikia; 267.320, Pre 218, O Nea Sinopi; 267.743, Pre 235, WSW louros; 267.958, Pre 243, SW Preveza; 268.200, Pre 251, NNW Louros; 268.563, Pre 264, S Thesprotiko; 268.627, Pre 268, Petra; 268.713, Pre 271, S Thesprotiko; 268.980, Pre 281, Assos; 269.224,

Art 189, N Koronisia; 269.556, Eto 901, SO Komboti; 269.744, Eto 908, W Floriada; 269.805, Eto 910, O Floriada; 270.022, Art 263, W Fotino; 270.098, Art 267, O Fotino; 270.262, Eto 924, Anixiatiko; 270.619, Art 197, W Diasello; 270.857, Art 208, NW Alykes; 271.162, Eto 938, SO Drymos; 271.456, Lef 107, S Ag. Nikitas; 273.416, Art 223, W Vourgareli; 274.239, Art 253, SW Tetrakomo

Geranium lucidum

obs., Eto 909, Floriada; obs., Pre 276, N Thesprotiko; obs., Pre 275, N Thesprotiko; obs., Pre 259, Vrysoula; obs., Pre 237, W Louros; 265.691, The 421, Platania; 266.037, Pre 173, O Parga; 266.209, Pre 178, NW Anthousa; 266.448, Pre 188, NO Kanallaki; 266.549, Pre 190, NO Kanallaki; 266.853, Pre 202, SO Kanallaki; 267.663, Pre 232, Kassopi; 268.108, Eto 950, WSW Vonitsa; 268.250, Pre 253, NNW Louros; 268.370, Pre 258, S Vrysoula; 268.537, Pre 263, S Thesprotiko; 268.774, Pre 273, Thesprotiko; 268.879, Pre 277, Platania; 268.976, Pre 281, Assos; 269.709, Eto 907, W Floriada; 269.839, Eto 911, NW Patriopoulo; 270.018, Art 262, W Fotino; 270.353, Eto 927, Loutro; 271.067, Eto 935, NO Amfilochia; 271.129, Eto 937, Loutraki; 271.947, Lef 118, Lazarata; 272.270, Lef 129, NNW Nidri; 272.424, Lef 135, W Karya; 272.589, Lef 143, Hortata; 273.277, Art 218, SW Ano Kalendini; 273.402, Art 222, W Vourgareli; 273.607, Art 229, N Anemorachi; 273.643, Art 231, S Athamani; 273.808, Art 237, W Mesounda; 273.978, Art 244, SW Vourgareli; 274.184, Art 252, SW Tetrakomo; 274.899, Kar 286, N Platania; 275.179, Kar 296, NO Argitheia

Geranium macrostylum

275.070, Kar 292, O Argitheia; 275.175, Kar 296, NO Argitheia

Geranium molle

obs., Pre 285, NW Arta; obs., Pre 207, N Myrsini; 265.798, Pre 162, Ammoudia; 266.469, Pre 188, NO Kanallaki; 266.699, Pre 194, SO Loutsa; 267.477, Pre 223, Nikopolis; 267.532, Pre 226, N Preveza; 268.217, Pre 251, NNW Louros; 268.798, Pre 274, N Thesprotiko; 269.179, Pre 286, W arta; 269.197, Art 187, W Arta; 269.373, Eto 896, Menidi; 269.792, Eto 910, O Floriada; 270.421, Eto 930, O Loutro; 270.849, Art 208, NW Alykes; 272.334, Lef 132, SW Drymonas; 274.534, Tri 449, O Pyli; 275.117, Kar 293, O Argitheia

Geranium purpureum

obs., Eto 909, Floriada; obs., Pre 237, W Louros; obs., Pre 224, NO Nikopolis; obs., Pre 207, N Myrsini; 265.578, The 419, S Igoumenitsa; 265.710, The 422, Platania; 265.715, The 423, Syvota; 265.836, Pre 162, Ammoudia; 265.977, Pre 169, O Parga; 266.113, Pre 175, Parga; 266.211, Pre 178, NW Anthousa; 266.326, Pre 183, ONO Ammoudia; 266.443, Pre 188, NO Kanallaki; 266.565, Pre 191, NW Loutsa; 266.595, Pre 191, NW Loutsa; 266.702, Pre 194, SO Loutsa; 266.852, Pre 202, SO Kanallaki; 266.884, Pre 204, SO Skepasti; 266.998, Pre 206, SO Skepasti; 267.209, Pre 214, SO Kastrosikia; 267.254, Pre 216, SW Zalongo; 267.408, Pre 220, N Preveza; 267.668, Pre 232, Kassopi; 268.111, Eto 950, WSW Vonitsa; 268.367, Pre 258, S Vrysoula; 268.401, Pre 259, Vrysoula; 268.805, Pre 275, N Thesprotiko; 268.876, Pre 277, Platania; 268.979, Pre 281, Assos; 269.130, Pre 285, NW Arta; 269.238, Art 189, N Koronisia; 269.396, Eto 897, NW Menidi; 269.482, Eto 899, Komboti; 269.628, Eto 904, W Floriada; 269.836, Eto 911, NW Patriopoulo; 269.904, Art 260, N Komboti; 270.092, Art 267, O Fotino; 270.156, Art 268, O Fotino; 270.247, Eto 923, S Menidi; 270.319,

Eto 926, O Anixiatiko; 270.413, Eto 930, O Loutro; 270.488, Art 194, Petas; 270.575, Art 195, NW Diasello; 271.147, Eto 937, Loutraki; 271.189, Eto 938, SO Drymos; 271.368, Lef 102, NO Ag. Nikitas; 271.603, Lef 111, Lefkas; 271.802, Lef 115, S Lefkas; 271.902, Lef 118, Lazarata; 272.000, Lef 121, W Pigadisani; 272.126, Lef 125, S Lygia; 272.280, Lef 130, SO Karya; 272.483, Lef 138, W Enklouvi; 272.649, Lef 144, S Hortata; 272.902, Lef 151, S Hortata; 273.144, Art 213, NO Arta; 273.266, Art 218, SW Ano Kalendini; 273.298, Art 219, NO Arta; 273.412, Art 222, W Vourgareli; 273.598, Art 229, N Anemorrachi; 273.650, Art 231, S Athamani; 273.773, Art 237, W Mesounda; 273.991, Art 244, SW Vourgareli; 274.201, Art 252, SW Tetrakomo; 274.393, Art 259, N Ano Kalandini; 274.696, Kar 278, SW Mouzaki; 274.751, Kar 279, SW Mouzaki; 274.982, Kar 288, SW Platania

Geranium pusillum

268.452, Pre 260, O Louros; 271.082, Eto 935, NO Amfilochia

Geranium rotundifolium

obs., Pre 256, Vrysoula; obs., Pre 255, SSO Vrysoula; obs., Pre 237, W Louros; obs., Pre 224, NO Nikopolis; obs., Pre 223, Nikopolis; obs., Pre 207, N Myrsini; obs., Pre 185, NO Loutsa; obs., Pre 172, OSO Parga; obs., Pre 170, O Parga; obs., The 423, Syvota; 265.661, The 420, Platania; 265.943, Pre 167, N Ammoudia; 266.081, Pre 175, Parga; 266.138, Pre 176, NW Parga; 266.330, Pre 183, ONO Ammoudia; 266.589, Pre 191, NW Loutsa; 266.923, Pre 204, SO Skepasti; 267.341, Pre 219, Kanalli; 267.415, Pre 221, N Preveza; 267.672, Pre 232, Kassopi; 268.102, Eto 950, WSW Vonitsa; 268.127, Pre 250, NNW Louros; 268.827, Pre 276, N Thesprotiko; 268.855, Pre 277, Platania; 269.060, Pre 282, N Assos; 269.114, Pre 285, NW Arta; 269.188, Art 187, W Arta; 269.229, Art 189, N Koronisia; 269.390, Eto 897, NW Menidi; 269.427, Eto 899, Komboti; 269.627, Eto 904, W Floriada; 269.866, Eto 912, NW Patriopoulo; 269.894, Art 260, N Komboti; 270.242, Eto 923, S Menidi; 270.514, Art 194, Petas; 271.027, Eto 933, NO Amfilochia; 271.419, Lef 104, Paralia Kathisma; 271.604, Lef 111, Lefkas; 271.934, Lef 118, Lazarata; 272.020, Lef 122, S Lefkas; 272.106, Lef 125, S Lygia; 272.389, Lef 134, SO Exanthia; 272.778, Lef 148, S Dragano; 272.877, Lef 150, S Hortata; 273.274, Art 218, SW Ano Kalendini; 274.110, Art 249, SW Vourgareli; 274.987, Kar 288, SW Platania; 275.387, Pre 179, NW Anthousa

Geranium versicolor

273.858, Art 239, W Mesounda

Geum urbanum

270.422, Eto 930, O Loutro; 273.414, Art 223, W Vourgareli; 273.668, Art 231, S Athamani; 273.786, Art 237, W Mesounda; 274.813, Kar 281, SW Mouzaki

Gladiolus illyricus

266.521, Pre 190, NO Kanallaki; 266.739, Pre 196, SO Vrachos; 266.955, Pre 205, SO Skepasti; 268.813, Pre 275, N Thesprotiko; 272.519, Lef 140, NO Hortata; 272.665, Lef 145, O Komilio

Gladiolus imbricatus

271.555, Lef 110, Lefkas

Gladiolus italicus

266.024, Pre 172, OSO Parga; 267.210, Pre 214, SO Kastrosikia; 267.485, Pre 223, Nikopolis; 267.742, Pre 235, WSW Iouros; 269.947, Art 260, N Komboti; 271.191, Eto 938, SO Drymos; 271.874, Lef 117, SSW Lefkas; 271.914, Lef 118, Lazarata; 274.800, Kar 281, SW Mouzaki

Glaucium flavum

267.117, Pre 210, NW Preveza; 267.567, Pre 228, NO Preveza; 267.868, Pre 242, N Mytikas; 271.314, Lef 100, W Lefkas; 271.529, Lef 109, Lefkas; 271.635, Eto 940, Lefkas; 272.060, Lef 123, S Lefkas

Glebionis coronaria

265.763, The 424, Syvota; 266.734, Pre 196, SO Vrachos; 267.938, Pre 243, SW Preveza; 269.414, Eto 898, N Menidi; 272.897, Lef 150, S Hortata

Glebionis segetum

obs., Eto 947, SSO Preveza; 266.156, Pre 176, NW Parga; 266.669, Pre 193, W Loutsa; 266.732, Pre 195, S Vrachos; 266.805, Pre 199, W Riza; 267.042, Pre 208, O Myrsini; 267.098, Pre 210, NW Preveza; 267.277, Pre 217, N Nea Sinopi; 267.353, Pre 219, Kanalli; 267.413, Pre 220, N Preveza; 267.514, Pre 224, NO Nikopolis; 267.756, Pre 236, W Louros; 267.876, Pre 242, N Mytikas; 267.955, Pre 243, SW Preveza; 267.983, Eto 945, S Preveza; 268.107, Eto 950, WSW Vonitsa; 268.412, Pre 260, O Louros; 269.418, Eto 899, Komboti; 269.659, Eto 905, W Floriada; 269.927, Art 260, N Komboti; 270.822, Art 207, NW Alykes; 271.479, Lef 108, Lefkas; 271.663, Eto 941, SW Peratia; 271.872, Lef 117, SSW Lefkas; 271.908, Lef 118, Lazarata

Gomphocarpus fruticosus

266.799, Pre 198, N Riza

Hedypnois rhagadioloides subsp. rhagadioloides

274.591, Kar 275, S Mouzaki; obs., Pre 254, SSO Vrysoula; obs., Pre 254, SSO Vrysoula; obs., The 423, Syvota; 265.773, The 424, Syvota; 265.788, Pre 162, Ammoudia; 266.484, Pre 189, NO Kanallaki; 267.020, Pre 207, N Myrsini; 267.087, Pre 210, NW Preveza; 267.184, Pre 213, SO Kastrosikia; 267.249, Pre 216, SW Zalongo; 267.568, Pre 228, NO Preveza; 268.032, Eto 946, S Preveza; 268.162, Pre 250, NNW Louros; 268.530, Pre 263, S Thesprotiko; 268.707, Pre 271, S Thesprotiko; 268.854, Pre 277, Platania; 269.464, Eto 899, Komboti; 269.575, Eto 902, O Komboti; 269.614, Eto 904, W Floriada; 269.799, Eto 910, O Floriada; 269.816, Eto 911, NW Patriopoulo; 269.970, Art 261, N Komboti; 270.131, Art 267, O Fotino; 270.285, Eto 925, W Anixiatiko; 270.293, Eto 925, W Anixiatiko; 270.417, Eto 930, O Loutro; 270.452, Art 194, Petas; 270.546, Art 195, NW Diasello; 270.672, Art 201, NW Klidi; 270.774, Art 205, SO Arta; 270.928, Art 211, Peranthi; 271.402, Lef 104, Paralia Kathisma; 271.620, Eto 940, Lefkas; 272.055, Lef 123, S Lefkas; 272.394, Lef 134, SO Exanthia; 272.502, Lef 139, NO Hortata; 272.846, Lef 150, S Hortata; 272.989, Lef 152, S Hortata; 273.050, Lef 156, SO Ag. Petro; 273.160, Art 213, NO Arta; 273.472, Art 225, O Kypseli; 274.083, Art 248, SW Vourgareli; 274.166, Art 251, SW Vourgareli; 274.900, Kar 286, N Platania

Hedypnois rhagadioloides subsp. tubaeformis

265.930, Pre 167, N Ammoudia; 266.352, Pre 184, OSO Ammoudia; 266.438, Pre 187, NW Kanallaki; 266.499, Pre 189, NO Kanallaki; 266.628, Pre 191, NW Loutsas; 266.639, Pre 192, SO Loutsas; 266.725, Pre 195, S Vrachos; 267.046, Pre 208, O Myrsini; 267.626, Pre 231, SW Kassopi; 267.840, Pre 240, SW Louros; 268.212, Pre 251, NNW Louros; 268.659, Pre 270, Strongyli; 268.814, Pre 275, N Thesprotiko; 268.875, Pre 277, Platania; 269.809, Eto 910, O Floriada; 270.388, Eto 929, O Loutro; 270.787, Art 206, Alykes; 271.487, Lef 108, Lefkas; 272.682, Lef 145, O Komilio; 273.231, Art 215, SW Ano Kalendini; 273.244, Art 216, SW Ano Kalendini

Helianthemum nummularium subsp. glabrum

266.190, Pre 178, NW Anthousa; 267.678, Pre 232, Kassopi; 272.476, Lef 137, Karya

Helianthemum nummularium subsp. nummularium

266.863, Pre 202, SO Kanallaki; 266.993, Pre 206, SO Skepasti; 268.380, Pre 259, Vrysoula; 269.015, Pre 281, Assos; 269.768, Eto 909, Floriada; 270.564, Art 195, NW Diasello; 272.440, Lef 135, W Karya; 272.713, Lef 146, NO Komilio; 272.957, Lef 152, S Hortata; 273.115, Art 213, NO Arta; 273.423, Art 223, W Vourgareli; 273.648, Art 231, S Athamani; 273.844, Art 238, W Mesounda; 273.977, Art 244, SW Vourgareli; 274.421, Art 259, N Ano Kalandini; 275.054, Kar 291, SW Platania; 275.172, Kar 296, NO Argitheia; 275.339, Ioa 1052, WSW Metsovo

Helianthemum salicifolium

266.984, Pre 206, SO Skepasti

Helichrysum stoechas

271.331, Lef 101, SW Tsoukalades; 271.568, Lef 110, Lefkas; 272.757, Lef 147, Komilio; 272.815, Lef 149, S Athani

Heliotropium europaeum

274.508, Tri 448, Pyli

Helleborus odorus subsp. cyclophyllus

273.766, Art 236, W Mesounda

Helminthotheca echioides

266.088, Pre 175, Parga; 271.629, Eto 940, Lefkas

Herniaria parnassica subsp. parnassica

268.078, Eto 948, SSO Preveza; 268.966, Pre 280, S Assos; 273.724, Art 234, SO Athamani; 274.491, Tri 448, Pyli; 274.551, Kar 274, N Mouzaki

Hesperis laciniata

267.709, Pre 234, Zalongo

Hieracium

273.797, Art 237, W Mesounda; 273.862, Art 239, W Mesounda

Himantoglossum jankae

274.518, Tri 449, O Pyli

Hippocrepis ciliata

266.532, Pre 190, NO Kanallaki; 273.086, Lef 156, SO Ag. Petro

Hippocrepis emerus subsp. emeroides

265.625, The 419, S Igoumenitsa; 265.945, Pre 168, N Ammoudia; 266.171, Pre 177, Anthousa; 268.333, Pre 256, Vrysoula; 269.405, Eto 898, N Menidi; 270.085, Art 266, O Fotino; 270.670, Art 201, NW Klidi; 271.133, Eto 937, Loutraki; 271.272, Lef 099, W Lefkas; 271.823, Lef 116, SSW Lefkas; 272.590, Lef 143, Hortata; 273.072, Lef 156, SO Ag. Petro; 273.301, Art 219, NO Arta; 273.817, Art 237, W Mesounda; 274.524, Tri 449, O Pyli; 274.856, Kar 286, N Platania

Hippocrepis unisiliquosa

266.538, Pre 190, NO Kanallaki; 266.722, Pre 195, S Vrachos; 267.233, Pre 216, SW Zalongo; 267.739, Pre 235, WSW Louros; 272.545, Lef 141, NO Hortata; 272.988, Lef 152, S Hortata

Hirschfeldia incana

obs., Eto 904, W Floriada; obs., Art 189, N Koronisia; obs., Pre 275, N Thesprotiko; obs., Pre 260, O Louros; obs., Pre 254, SSO Vrysoula; obs., Pre 241, W Louros; obs., Pre 231, SW Kassopi; obs., Pre 187, NW Kanallaki; obs., Pre 166, N Ammoudia; obs., Pre 163, Ammoudia; obs., The 419, S Igoumenitsa; 265.603, The 419, S Igoumenitsa; 265.743, The 423, Syvota; 266.614, Pre 191, NW Loutsa; 266.662, Pre 193, W Loutsa; 266.898, Pre 204, SO Skepasti; 267.239, Pre 216, SW Zalongo; 268.086, Eto 949, WSW Vonitsa; 268.137, Pre 250, NNW Louros; 268.526, Pre 263, S Thesprotiko; 268.688, Pre 271, S Thesprotiko; 268.852, Pre 277, Platania; 269.126, Pre 285, NW Arta; 269.191, Art 187, W Arta; 269.461, Eto 899, Komboti; 269.907, Art 260, N Komboti; 270.173, Eto 922, S Menidi; 270.309, Eto 926, O Anixiatiko; 270.499, Art 194, Petas; 270.537, Art 195, NW Diasello; 270.894, Art 210, Peranthi; 271.041, Eto 934, NO Amfilochia; 271.046, Eto 934, NO Amfilochia; 271.225, Lef 099, W Lefkas; 271.599, Lef 111, Lefkas; 271.684, Eto 942, SW Peratia; 271.743, Lef 114, S Lefkas; 272.056, Lef 123, S Lefkas; 272.708, Lef 145, O Komilio; 272.888, Lef 150, S Hortata

Holcus lanatus

274.213, Art 252, SW Tetrakomo

Hordeum bulbosum

obs., Pre 275, N Thesprotiko; obs., Eto 950, WSW Vonitsa; obs., Pre 240, SW Louros; obs., Pre 214, SO Kastrosikia; 266.344, Pre 184, OSO Ammoudia; 267.072, Pre 210, NW Preveza; 267.618, Pre 231, SW Kassopi; 268.074, Eto 948, SSO Preveza; 268.202, Pre 251, NNW Louros; 268.716, Pre 271, S Thesprotiko; 269.030, Pre 281, Assos; 269.120, Pre 285, NW Arta; 270.990, Eto 931, N Amfilochia; 271.226, Lef 099, W Lefkas; 271.483, Lef 108, Lefkas; 271.673, Eto 941, SW Peratia; 271.809, Lef 115, S Lefkas; 272.178, Lef 127, W Nidri; 272.521, Lef 140, NO Hortata; 274.540, Tri 449, O Pyli; 274.703, Kar 278, SW Mouzaki; 275.032, Kar 290, SW Platania; 275.147, Kar 294, O Argithea

Hordeum geniculatum

265.860, Pre 164, Ammoudia; 267.389, Pre 220, N Preveza; 267.560, Pre 227, NO Preveza; 267.758, Pre 237, W Louros; 268.629, Pre 268, Petra; 269.193, Art 187, W Arta; 270.265, Eto 924, Anixiatiko; 270.946, Art 212, SW Peranthi; 272.931, Lef 151, S Hortata; 273.924, Art 242, SW Vourgareli; 274.123, Art 250, SW Vourgareli; 275.123, Kar 294, O Argitheia

Hordeum leporinum

265.765, The 424, Syvota; 266.468, Pre 188, NO Kanallaki; 267.772, Pre 237, W Louros; 270.083, Art 266, O Fotino

Hordeum marinum

267.475, Pre 223, Nikopolis; 270.764, Art 205, SO Arta; 274.818, Kar 282, SW Mouzaki; 275.406, Art 205, SO Arta

Hordeum murinum

265.619, The 419, S Igoumenitsa; 265.817, Pre 162, Ammoudia; 265.946, Pre 168, N Ammoudia; 266.104, Pre 175, Parga; 266.282, Pre 181, W Agia; 266.361, Pre 184, OSO Ammoudia; 266.574, Pre 191, NW Loutsa; 266.747, Pre 196, SO Vrachos; 267.029, Pre 207, N Myrsini; 267.158, Pre 212, SO Kastrosikia; 267.356, Pre 220, N Preveza; 267.498, Pre 223, Nikopolis; 267.566, Pre 228, NO Preveza; 267.830, Pre 240, SW Louros; 267.861, Pre 242, N Mytikas; 267.952, Pre 243, SW Preveza; 268.008, Eto 945, S Preveza; 268.158, Pre 250, NNW Louros; 268.564, Pre 264, S Thesprotiko; 268.675, Pre 271, S Thesprotiko; 268.762, Pre 272, S Thesprotiko; 269.150, Pre 285, NW Arta; 269.194, Art 187, W Arta; 269.320, Art 193, NW Koronisia; 269.366, Eto 896, Menidi; 270.276, Eto 924, Anixiatiko; 270.390, Eto 930, O Loutro; 270.441, Art 194, Petas; 270.553, Art 195, NW Diasello; 270.675, Art 201, NW Klidi; 270.854, Art 208, NW Alykes; 271.405, Lef 104, Paralia Kathisma; 271.679, Eto 942, SW Peratia; 272.443, Lef 135, W Karya; 272.881, Lef 150, S Hortata; 273.272, Art 218, SW Ano Kalendini; 273.304, Art 219, NO Arta; 273.495, Art 227, N Anemorrachi; 273.981, Art 244, SW Vourgareli; 274.301, Art 255, SW Tetrakomo; 274.314, Art 255, SW Tetrakomo; 274.374, Art 258, N Ano Kalandini; 274.602, Kar 276, SW Mouzaki; 274.881, Kar 286, N Platania; 275.078, Kar 292, O Argitheia; 275.357, loa 1053, W Votonosi

Hordeum murinum subsp. murinum

275.276, Tri 451, SO Orthovouni

Hymenocarpus circinnatus

265.574, The 419, S Igoumenitsa; 265.991, Pre 169, O Parga; 266.202, Pre 178, NW Anthousa; 266.509, Pre 189, NO Kanallaki; 266.683, Pre 194, SO Loutsa; 266.776, Pre 197, N Riza; 266.961, Pre 205, SO Skepasti; 267.379, Pre 220, N Preveza; 267.677, Pre 232, Kassopi; 267.768, Pre 237, W Louros; 267.949, Pre 243, SW Preveza; 268.056, Eto 947, SSO Preveza; 268.268, Pre 254, SSO Vrysoula; 268.353, Pre 258, S Vrysoula; 268.822, Pre 275, N Thesprotiko; 268.906, Pre 278, SO Nikolitsa; 268.995, Pre 281, Assos; 269.328, Art 193, NW Koronisia; 269.562, Eto 902, O Komboti; 269.608, Eto 904, W Floriada; 269.631, Eto 904, W Floriada; 269.798, Eto 910, O Floriada; 269.897, Art 260, N Komboti; 270.128, Art 267, O Fotino; 270.187, Eto 922, S

Menidi; 270.287, Eto 925, W Anixiatiko; 270.433, Art 194, Petas; 270.560, Art 195, NW Diasello; 270.694, Art 202, SO Klidi; 270.925, Art 211, Peranthi; 271.916, Lef 118, Lazarata; 272.256, Lef 129, NNW Nidri; 272.690, Lef 145, O Komilio; 272.842, Lef 150, S Hortata; 273.126, Art 213, NO Arta; 273.538, Art 228, N Anemorrachi; 274.045, Art 246, SW Vourgareli; 274.271, Art 254, SW Tetrakomo; 274.606, Kar 276, SW Mouzaki; 274.776, Kar 280, SW Mouzaki

Hyparrhenia hirta

265.591, The 419, S Igoumenitsa; 265.716, The 423, Syvota; 265.896, Pre 166, N Ammoudia; 266.032, Pre 173, O Parga; 266.121, Pre 175, Parga; 266.587, Pre 191, NW Loutsa; 266.703, Pre 194, SO Loutsa; 267.059, Pre 209, SO Myrsini; 267.257, Pre 216, SW Zalongo; 267.440, Pre 221, N Preveza; 268.040, Eto 947, SSO Preveza; 268.131, Pre 250, NNW Louros; 269.112, Pre 285, NW Arta; 269.294, Art 192, NW Koronisia; 269.388, Eto 897, NW Menidi; 269.472, Eto 899, Komboti; 269.625, Eto 904, W Floriada; 270.194, Eto 922, S Menidi; 270.340, Eto 926, O Anixiatiko; 270.474, Art 194, Petas; 271.313, Lef 100, W Lefkas; 271.340, Lef 101, SW Tsoukalades; 271.577, Lef 111, Lefkas; 272.155, Lef 126, W Perigiali; 272.753, Lef 147, Komilio; 272.955, Lef 152, S Hortata; 273.582, Art 228, N Anemorrachi

Hypecoum procumbens

267.177, Pre 213, SO Kastrosikia

Hypericum empetrifolium

271.211, Lef 099, W Lefkas; 271.333, Lef 101, SW Tsoukalades

Hypericum perforatum

265.989, Pre 169, O Parga; 267.342, Pre 219, Kanalli; 267.990, Eto 945, S Preveza; 269.165, Pre 286, W arta; 269.232, Art 189, N Koronisia; 269.471, Eto 899, Komboti; 270.166, Eto 922, S Menidi; 270.668, Art 201, NW Klidi; 271.160, Eto 938, SO Drymos; 273.313, Art 219, NO Arta; 273.463, Art 225, O Kypseli; 273.547, Art 228, N Anemorrachi; 273.996, Art 245, SW Vourgareli; 274.483, Tri 447, Pyli; 274.681, Kar 278, SW Mouzaki

Hypericum rumeliacum

265.885, Pre 166, N Ammoudia; 266.821, Pre 201, SO Kanallaki; 268.066, Eto 948, SSO Preveza; 268.552, Pre 263, S Thesprotiko; 269.039, Pre 282, N Assos; 269.413, Eto 898, N Menidi; 269.561, Eto 902, O Komboti; 269.966, Art 261, N Komboti; 270.207, Eto 922, S Menidi; 270.468, Art 194, Petas; 270.557, Art 195, NW Diasello; 270.679, Art 201, NW Klidi; 270.955, Eto 931, N Amfilochia; 271.167, Eto 938, SO Drymos; 271.223, Lef 099, W Lefkas; 271.721, Eto 944, Plagia; 271.755, Lef 114, S Lefkas; 271.894, Lef 118, Lazarata; 273.022, Lef 155, SO Nikolis; 273.073, Lef 156, SO Ag. Petro; 273.116, Art 213, NO Arta; 273.368, Art 220, NO Arta; 273.622, Art 229, N Anemorrachi; 273.692, Art 232, SO Athamani; 274.266, Art 254, SW Tetrakomo; 274.395, Art 259, N Ano Kalandini; 274.527, Tri 449, O Pyli; 274.715, Kar 279, SW Mouzaki; 275.262, Tri 450, W Kalambaka

Hypericum vesiculosum

266.748, Pre 196, SO Vrachos; 271.236, Lef 099, W Lefkas; 272.767, Lef 147, Komilio

Hypochaeris

272.716, Lef 146, NO Komilio

Hypochaeris achyrophorus

obs., Pre 281, Assos; obs., Pre 276, N Thesprotiko; obs., Pre 275, N Thesprotiko; obs., Pre 256, Vrysoula; obs., Pre 254, SSO Vrysoula; obs., Eto 949, WSW Vonitsa; obs., Eto 945, S Preveza; obs., Pre 240, SW Louros; obs., Pre 237, W Louros; obs., Pre 229, NO Preveza; obs., Pre 223, Nikopolis; obs., Pre 191, NW Loutsa; obs., Pre 185, NO Loutsa; obs., Pre 183, ONO Ammoudia; obs., Pre 167, N Ammoudia; 265.611, The 419, S Igoumenitsa; 265.876, Pre 165, N Ammoudia; 266.127, Pre 175, Parga; 266.135, Pre 176, NW Parga; 266.187, Pre 178, NW Anthousa; 266.618, Pre 191, NW Loutsa; 267.176, Pre 213, SO Kastrosikia; 267.398, Pre 220, N Preveza; 267.649, Pre 231, SW Kassopi; 267.939, Pre 243, SW Preveza; 268.213, Pre 251, NNW Louros; 268.385, Pre 259, Vrysoula; 268.449, Pre 260, O Louros; 268.643, Pre 269, S Petra; 268.727, Pre 271, S Thesprotiko; 268.882, Pre 277, Platania; 269.131, Pre 285, NW Arta; 269.277, Art 191, N Koronisia; 269.330, Art 193, NW Koronisia; 269.445, Eto 899, Komboti; 269.617, Eto 904, W Floriada; 269.935, Art 260, N Komboti; 270.196, Eto 922, S Menidi; 270.397, Eto 930, O Loutro; 270.443, Art 194, Petas; 270.608, Art 196, NW Diasello; 270.776, Art 205, SO Arta; 270.866, Art 209, Kommeno; 270.961, Eto 931, N Amfilochia; 271.051, Eto 934, NO Amfilochia; 271.229, Lef 099, W Lefkas; 271.335, Lef 101, SW Tsoukalades; 271.399, Lef 103, NO Ag. Nikitas; 271.595, Lef 111, Lefkas; 271.644, Eto 941, SW Peratia; 271.736, Lef 114, S Lefkas; 271.898, Lef 118, Lazarata; 272.084, Lef 124, S Lefkas; 272.099, Lef 125, S Lygia; 272.190, Lef 127, W Nidri; 273.044, Lef 156, SO Ag. Petro; 273.124, Art 213, NO Arta; 273.534, Art 228, N Anemorrachi; 274.112, Art 249, SW Vourgareli; 274.697, Kar 278, SW Mouzaki; 274.868, Kar 286, N Platania

Hypochaeris cretensis

obs., Eto 909, Floriada; obs., Eto 904, W Floriada; obs., Pre 281, Assos; obs., Pre 276, N Thesprotiko; obs., Pre 275, N Thesprotiko; obs., Pre 259, Vrysoula; obs., Pre 254, SSO Vrysoula; obs., Eto 950, WSW Vonitsa; obs., Eto 948, SSO Preveza; obs., Pre 237, W Louros; obs., Pre 228, NO Preveza; obs., Pre 214, SO Kastrosikia; 267.146, Pre 211, NW Preveza; 267.293, Pre 217, N Nea Sinopi; 267.385, Pre 220, N Preveza; 267.823, Pre 240, SW Louros; 268.009, Eto 945, S Preveza; 268.194, Pre 251, NNW Louros; 268.739, Pre 272, S Thesprotiko; 268.755, Pre 272, S Thesprotiko; 269.029, Pre 281, Assos; 269.512, Eto 900, Komboti; 269.974, Art 261, N Komboti; 270.519, Art 194, Petas; 270.535, Art 195, NW Diasello; 270.652, Art 199, NW Klidi; 270.783, Art 206, Alykes; 270.977, Eto 931, N Amfilochia; 271.206, Eto 939, NW Drymos; 271.447, Lef 107, S Ag. Nikitas; 271.560, Lef 110, Lefkas; 271.729, Eto 944, Plagia; 272.107, Lef 125, S Lygia; 272.351, Lef 134, SO Exanthia; 272.802, Lef 149, S Athani; 272.951, Lef 152, S Hortata; 273.046, Lef 156, SO Ag. Petro; 273.163, Art 213, NO Arta; 273.339, Art 219, NO Arta; 273.451, Art 225, O Kypseli; 273.527, Art 228, N Anemorrachi; 273.790, Art 237, W Mesounda; 274.218, Art 252, SW Tetrakomo; 274.378, Art 258, N Ano Kalandini; 274.679, Kar 278, SW Mouzaki; 274.887, Kar 286, N Platania; 275.225, Kar 298, NO Argitheia; 275.330, Tri 455, WNW Koridallos

Hypochaeris maculata

268.023, Eto 946, S Preveza; 274.742, Kar 279, SW Mouzaki

Iberis carnosa

271.326, Lef 101, SW Tsoukalades; 271.384, Lef 103, NO Ag. Nikitas; 272.293, Lef 131, W Drymonas; 272.534, Lef 141, NO Hortata; 272.719, Lef 146, NO Komilio

Imperata cylindrica

268.014, Eto 946, S Preveza

Iris pseudacorus

265.861, Pre 164, Ammoudia; 268.615, Pre 267, SO Stefani

Iris sintenisii

274.626, Kar 277, SW Mouzaki

Iris tuberosa

270.084, Art 266, O Fotino

Isatis tinctoria

268.500, Pre 262, S Thesprotiko

Isolepis cernua

266.820, Pre 200, Ammoudia

Juncus acutus

265.842, Pre 163, Ammoudia; 267.549, Pre 227, NO Preveza; 268.016, Eto 946, S Preveza; 268.661, Pre 270, Strongyli; 270.271, Eto 924, Anixiatiko; 270.784, Art 206, Alykes; 271.617, Eto 940, Lefkas

Juncus bufonius

obs., Eto 948, SSO Preveza; 265.693, The 421, Plataria; 265.871, Pre 165, N Ammoudia; 267.172, Pre 212, SO Kastrosikia; 267.365, Pre 220, N Preveza; 267.516, Pre 224, NO Nikopolis; 267.735, Pre 235, WSW Iouros; 267.960, Pre 243, SW Preveza; 267.976, Eto 945, S Preveza; 268.350, Pre 257, S Vrysoula; 268.520, Pre 262, S Thesprotiko; 268.635, Pre 268, Petra; 268.708, Pre 271, S Thesprotiko; 269.174, Pre 286, W arta; 269.271, Art 191, N Koronisia; 269.545, Eto 901, SO Komboti; 270.741, Art 204, SO Arta; 270.813, Art 207, NW Alykes; 271.861, Lef 117, SSW Lefkas; 272.279, Lef 130, SO Karya; 272.609, Lef 144, S Hortata; 272.797, Lef 149, S Athani; 275.413, Pre 165, N Ammoudia

Juncus effusus

270.297, Eto 925, W Anixiatiko; 270.760, Art 205, SO Arta; 272.087, Lef 124, S Lefkas

Juncus inflexus

269.753, Eto 908, W Floriada; 273.742, Art 235, SO Athamani; 274.029, Art 246, SW Vourgareli; 274.324, Art 256, SW Tetrakomo

Juncus minutulus

267.660, Pre 232, Kassopi; 270.222, Eto 922, S Menidi; 274.458, Tri 447, Pyli

Juniperus communis

274.840, Kar 284, SW Mouzaki

Knautia drymeia

270.579, Art 195, NW Diasello

Knautia integrifolia

obs., Eto 904, W Floriada; obs., Pre 275, N Thesprotiko; obs., Pre 256, Vrysoula; obs., Eto 947, SSO Preveza; obs., Pre 223, Nikopolis; 265.632, The 419, S Igoumenitsa; 266.111, Pre 175, Parga; 266.220, Pre 178, NW Anthousa; 266.266, Pre 181, W Agia; 266.347, Pre 184, OSO Ammoudia; 266.462, Pre 188, NO Kanallaki; 266.506, Pre 189, NO Kanallaki; 266.665, Pre 193, W Loutsa; 266.830, Pre 201, SO Kanallaki; 266.883, Pre 204, SO Skepasti; 267.043, Pre 208, O Myrsini; 267.205, Pre 214, SO Kastrosikia; 267.237, Pre 216, SW Zalongo; 267.322, Pre 218, O Nea Sinopi; 267.349, Pre 219, Kanalli; 267.510, Pre 224, NO Nikopolis; 267.611, Pre 231, SW Kassopi; 267.855, Pre 241, W Louros; 267.878, Pre 242, N Mytikas; 268.109, Eto 950, WSW Vonitsa; 268.177, Pre 250, NNW Louros; 268.505, Pre 262, S Thesprotiko; 268.667, Pre 271, S Thesprotiko; 268.860, Pre 277, Platania; 269.026, Pre 281, Assos; 269.107, Pre 285, NW Arta; 269.314, Art 192, NW Koronisia; 269.399, Eto 898, N Menidi; 269.453, Eto 899, Komboti; 269.772, Eto 909, Floriada; 269.902, Art 260, N Komboti; 270.202, Eto 922, S Menidi; 270.341, Eto 926, O Anixiatiko; 270.405, Eto 930, O Loutro; 270.506, Art 194, Petas; 270.674, Art 201, NW Klidi; 270.932, Art 211, Peranthi; 271.030, Eto 933, NO Amfilochia; 271.106, Eto 936, SO Sparto; 271.166, Eto 938, SO Drymos; 271.224, Lef 099, W Lefkas; 271.347, Lef 101, SW Tsoukalades; 271.468, Lef 107, S Ag. Nikitas; 271.500, Lef 108, Lefkas; 271.590, Lef 111, Lefkas; 271.759, Lef 114, S Lefkas; 271.932, Lef 118, Lazarata; 272.133, Lef 125, S Lygia; 272.196, Lef 127, W Nidri; 272.267, Lef 129, NNW Nidri; 272.360, Lef 134, SO Exanthia; 272.572, Lef 142, N Hortata; 272.620, Lef 144, S Hortata; 272.860, Lef 150, S Hortata; 272.979, Lef 152, S Hortata; 273.057, Lef 156, SO Ag. Petro; 273.293, Art 219, NO Arta; 273.496, Art 227, N Anemorrachi; 273.551, Art 228, N Anemorrachi; 273.939, Art 243, SW Vourgareli; 274.158, Art 251, SW Vourgareli; 274.291, Art 255, SW Tetrakomo; 274.389, Art 258, N Ano Kalandini; 274.572, Kar 275, S Mouzaki; 274.963, Kar 288, SW Platania; 275.269, Tri 450, W Kalambaka

Knautia orientalis

274.948, Kar 288, SW Platania; 275.251, Tri 450, W Kalambaka

Koeleria lobata

275.046, Kar 291, SW Platania; 275.099, Kar 293, O Argithea

Lactuca saligna

266.053, Pre 174, O Parga

Lagurus ovatus

obs., Eto 946, S Preveza; obs., Pre 243, SW Preveza; obs., Pre 230, NO Preveza; obs., Pre 213, SO Kastrosikia; obs., Pre 204, SO Skepasti; obs., Pre 191, NW Loutsa;

obs., Pre 183, ONO Ammoudia; obs., Pre 169, O Parga; obs., Pre 167, N Ammoudia; obs., Pre 162, Ammoudia; obs., The 423, Syvota; 265.613, The 419, S Igoumenitsa; 266.134, Pre 176, NW Parga; 266.601, Pre 191, NW Loutsa; 267.061, Pre 209, SO Myrsini; 267.077, Pre 210, NW Preveza; 267.390, Pre 220, N Preveza; 267.565, Pre 228, NO Preveza; 267.874, Pre 242, N Mytikas; 268.802, Pre 274, N Thesprotiko; 269.292, Art 192, NW Koronisia; 269.457, Eto 899, Komboti; 270.248, Eto 923, S Menidi; 271.049, Eto 934, NO Amfilochia; 271.244, Lef 099, W Lefkas; 271.413, Lef 104, Paralia Kathisma; 271.534, Lef 109, Lefkas; 271.645, Eto 941, SW Peratia; 271.777, Lef 114, S Lefkas; 271.941, Lef 118, Lazarata; 272.062, Lef 123, S Lefkas; 272.457, Lef 136, SW Karya; 272.632, Lef 144, S Hortata; 272.848, Lef 150, S Hortata; 273.061, Lef 156, SO Ag. Petro; 275.388, Lef 123, S Lefkas

Lamium amplexicaule

266.922, Pre 204, SO Skepasti; 267.269, Pre 217, N Nea Sinopi; 270.317, Eto 926, O Anixiatiko; 272.429, Lef 135, W Karya

Lantana camara

265.780, The 424, Syvota

Lathyrus annuus

265.695, The 421, Plataria; 267.161, Pre 212, SO Kastrosikia; 267.300, Pre 217, N Nea Sinopi; 267.437, Pre 221, N Preveza; 267.529, Pre 225, SW Nikopolis; 268.036, Eto 947, SSO Preveza; 268.241, Pre 253, NNW Louros; 269.152, Pre 286, W arta; 269.241, Art 189, N Koronisia; 269.406, Eto 898, N Menidi; 269.523, Eto 900, Komboti; 270.037, Art 263, W Fotino; 270.852, Art 208, NW Alykes; 270.951, Art 212, SW Peranthi

Lathyrus aphaca

obs., Eto 909, Floriada; obs., Pre 229, NO Preveza; obs., Pre 224, NO Nikopolis; obs., Pre 223, Nikopolis; obs., Pre 169, O Parga; obs., The 423, Syvota; 265.622, The 419, S Igoumenitsa; 265.848, Pre 163, Ammoudia; 266.380, Pre 185, NO Loutsa; 266.851, Pre 202, SO Kanallaki; 267.101, Pre 210, NW Preveza; 267.363, Pre 220, N Preveza; 267.690, Pre 232, Kassopi; 267.812, Pre 239, SW Louros; 268.015, Eto 946, S Preveza; 268.626, Pre 268, Petra; 268.985, Pre 281, Assos; 269.593, Eto 903, O Komboti; 269.646, Eto 905, W Floriada; 269.826, Eto 911, NW Patriopoulo; 270.021, Art 263, W Fotino; 270.239, Eto 923, S Menidi; 270.406, Eto 930, O Loutro; 270.531, Art 195, NW Diasello; 271.801, Lef 115, S Lefkas; 271.884, Lef 118, Lazarata; 272.272, Lef 129, NNW Nidri; 272.863, Lef 150, S Hortata; 273.431, Art 224, O Vourgareli; 273.585, Art 228, N Anemorrachi; 273.657, Art 231, S Athamani; 274.146, Art 251, SW Vourgareli; 274.238, Art 253, SW Tetrakomo; 274.575, Kar 275, S Mouzaki; 274.747, Kar 279, SW Mouzaki; 274.898, Kar 286, N Platania; 275.166, Kar 296, NO Argithea

Lathyrus cicera

265.747, The 423, Syvota; 270.544, Art 195, NW Diasello; 270.638, Art 198, WNW Diasello; 273.128, Art 213, NO Art; 273.421, Art 223, W Vourgareli; 273.566, Art 228, N Anemorrachi; 273.625, Art 229, N Anemorrachi; 274.082, Art 248, SW Vourgareli; 274.807, Kar 281, SW Mouzaki

Lathyrus clymenum

267.821, Pre 240, SW Louros; 269.888, Art 260, N Komboti; 270.200, Eto 922, S Menidi; 273.634, Art 230, N Anemorrachi

Lathyrus digitatus

270.041, Art 263, W Fotino; 275.137, Kar 294, O Argithea; 275.228, Kar 298, NO Argithea

Lathyrus hirsutus

266.407, Pre 186, Kastri; 267.100, Pre 210, NW Preveza; 267.539, Pre 226, N Preveza; 267.809, Pre 239, SW Louros; 267.987, Eto 945, S Preveza; 268.047, Eto 947, SSO Preveza; 269.274, Art 191, N Koronisia; 269.524, Eto 900, Komboti

Lathyrus inconspicuus

270.631, Art 198, WNW Diasello

Lathyrus latifolius

266.712, Pre 194, SO Loutsa

Lathyrus latifolius subsp. heterophyllus

270.461, Art 194, Petas

Lathyrus laxiflorus

269.736, Eto 908, W Floriada; 270.090, Art 267, O Fotino; 270.582, Art 196, NW Diasello; 273.269, Art 218, SW Ano Kalandini; 273.349, Art 219, NO Arta; 273.407, Art 222, W Vourgareli; 273.599, Art 229, N Anemorrachi; 273.669, Art 231, S Athamani; 273.821, Art 237, W Mesounda; 274.072, Art 247, SW Vourgareli; 274.148, Art 251, SW Vourgareli; 274.326, Art 256, SW Tetrakomo; 274.392, Art 259, N Ano Kalandini; 274.994, Kar 289, SW Platania; 275.229, Kar 298, NO Argithea; 275.244, Tri 450, W Kalambaka

Lathyrus niger

270.035, Art 263, W Fotino

Lathyrus nissolia

268.625, Pre 268, Petra; 270.267, Eto 924, Anixiatiko; 273.609, Art 229, N Anemorrachi; 274.172, Art 251, SW Vourgareli; 274.966, Kar 288, SW Platania; 275.044, Kar 291, SW Platania; 275.184, Kar 296, NO Argithea

Lathyrus ochrus

265.687, The 421, Platania; 268.057, Eto 947, SSO Preveza; 268.422, Pre 260, O Louros; 271.491, Lef 108, Lefkas; 271.586, Lef 111, Lefkas

Lathyrus setifolius

265.564, The 419, S Igoumenitsa; 265.580, The 419, S Igoumenitsa; 265.750, The 423, Syvota; 265.998, Pre 170, O Parga; 266.937, Pre 204, SO Skepasti; 267.605, Pre 231, SW Kassopi; 267.856, Pre 241, W Louros; 268.316, Pre 255, SSO Vrysoula; 268.355, Pre 258, S Vrysoula; 268.824, Pre 275, N Thesprotiko; 269.040, Pre 282, N Assos;

272.393, Lef 134, SO Exanthia; 272.527, Lef 140, NO Hortata; 272.736, Lef 146, NO Komilio; 272.803, Lef 149, S Athani; 273.733, Art 235, SO Athamani; 274.590, Kar 275, S Mouzaki; 275.221, Kar 298, NO Argithea

Lathyrus sphaericus

265.878, Pre 165, N Ammoudia; 265.957, Pre 168, N Ammoudia; 266.043, Pre 174, O Parga; 266.097, Pre 175, Parga; 266.775, Pre 197, N Riza; 266.856, Pre 202, SO Kanallaki; 268.004, Eto 945, S Preveza; 268.098, Eto 949, WSW Vonitsa; 268.916, Pre 278, SO Nikolitsa; 268.999, Pre 281, Assos; 269.580, Eto 903, O Komboti; 269.645, Eto 905, W Floriada; 270.117, Art 267, O Fotino; 270.144, Art 268, O Fotino; 270.264, Eto 924, Anixiatiko; 270.375, Eto 928, O Loutro; 270.419, Eto 930, O Loutro; 272.169, Lef 126, W Perigiali; 272.790, Lef 148, S Dragano; 273.171, Art 213, NO Arta; 273.444, Art 225, O Kypseli; 273.591, Art 229, N Anemorrachi; 273.646, Art 231, S Athamani; 273.802, Art 237, W Mesounda; 273.847, Art 238, W Mesounda; 273.909, Art 242, SW Vourgareli; 274.076, Art 247, SW Vourgareli; 274.177, Art 252, SW Tetrakomo; 274.997, Kar 289, SW Platania; 275.165, Kar 296, NO Argithea; 275.238, Kar 298, NO Argithea; 275.375, Ioa 1055, NO Analipsi

Lathyrus venetus

273.348, Art 219, NO Arta; 273.401, Art 222, W Vourgareli; 273.602, Art 229, N Anemorrachi; 273.662, Art 231, S Athamani; 273.866, Art 239, W Mesounda; 274.147, Art 251, SW Vourgareli

Legousia falcata

272.967, Lef 152, S Hortata

Legousia hybrida

274.995, Kar 289, SW Platania; 275.139, Kar 294, O Argithea

Legousia speculum-veneris

266.867, Pre 203, SO Kanallaki; 267.134, Pre 211, NW Preveza; 267.180, Pre 213, SO Kastrosikia; 268.579, Pre 265, S Thesprotiko; 269.008, Pre 281, Assos; 271.856, Lef 117, SSW Lefkas; 271.878, Lef 118, Lazarata; 272.180, Lef 127, W Nidri; 272.294, Lef 131, W Drymonas; 272.438, Lef 135, W Karya; 272.638, Lef 144, S Hortata; 273.001, Lef 153, S Manasi; 273.443, Art 224, O Vourgareli; 274.211, Art 252, SW Tetrakomo; 274.352, Art 258, N Ano Kalandini; 275.027, Kar 290, SW Platania

Lens culinaris

272.414, Lef 135, W Karya

Lens ervoides

265.575, The 419, S Igoumenitsa; 269.581, Eto 903, O Komboti; 271.910, Lef 118, Lazarata; 272.918, Lef 151, S Hortata; 273.223, Art 215, SW Ano Kalendini; 273.290, Art 219, NO Arta; 273.505, Art 227, N Anemorrachi; 273.557, Art 228, N Anemorrachi; 273.577, Art 228, N Anemorrachi; 273.627, Art 230, N Anemorrachi; 273.655, Art 231, S Athamani; 274.051, Art 246, SW Vourgareli; 274.054, Art 247, SW Vourgareli; 274.111, Art 249, SW Vourgareli; 274.155, Art 251, SW Vourgareli; 274.287, Art 255, SW Tetrakomo; 274.419, Art 259, N Ano Kalandini; 275.219, Kar 298, NO Argithea;

275.240, Kar 298, NO Argitheia; 275.376, Ioa 1055, NO Analipsi; 275.438, Lef 151, S Hortata

Lens nigricans

270.654, Art 199, NW Klidi

Leontodon crispus subsp. asper

265.904, Pre 166, N Ammoudia; 266.189, Pre 178, NW Anthousa; 266.269, Pre 181, W Agia; 266.449, Pre 188, NO Kanallaki; 266.629, Pre 191, NW Loutsa; 267.710, Pre 234, Zalongo; 268.399, Pre 259, Vrysoula; 273.255, Art 217, SW Ano Kalendini; 273.319, Art 219, NO Arta; 273.424, Art 223, W Vourgareli; 273.638, Art 230, N Anemorrachi; 273.663, Art 231, S Athamani; 273.792, Art 237, W Mesounda; 273.828, Art 238, W Mesounda; 274.016, Art 245, SW Vourgareli; 274.217, Art 252, SW Tetrakomo; 275.002, Kar 289, SW Platania; 275.294, Tri 452, NW Orthovouni; 275.470, Kar 292, O Argitheia

Leontodon graecus

272.725, Lef 146, NO Komilio

Leontodon hispidus

266.208, Pre 178, NW Anthousa; 268.638, Pre 268, Petra; 270.154, Art 268, O Fotino; 271.383, Lef 103, NO Ag. Nikitas; 271.822, Lef 116, SSW Lefkas; 271.982, Lef 120, W Pigadisani; 272.289, Lef 130, SO Karya; 272.305, Lef 131, W Drymonas; 272.700, Lef 145, O Komilio; 272.858, Lef 150, S Hortata

Leontodon tuberosus

265.672, The 420, Platania; 266.966, Pre 205, SO Skepasti; 268.246, Pre 253, NNW Louros; 268.335, Pre 256, Vrysoula; 268.337, Pre 257, S Vrysoula; 268.907, Pre 278, SO Nikolitsa; 269.734, Eto 908, W Floriada; 272.192, Lef 127, W Nidri; 273.039, Lef 155, SO Nikolis; 273.466, Art 225, O Kypseli; 274.070, Art 247, SW Vourgareli; 274.152, Art 251, SW Vourgareli; 274.321, Art 256, SW Tetrakomo

Lepidium campestre

275.370, Ioa 1054, WSW Votonosi

Lepidium coronopus

270.825, Art 207, NW Alykes

Lepidium didymum

267.935, Pre 243, SW Preveza

Lepidium draba

266.083, Pre 175, Parga; 269.695, Eto 907, W Floriada; 270.599, Art 196, NW Diasello; 274.915, Kar 287, Pllatania; 275.119, Kar 294, O Argitheia

Leptoplax emarginata

275.323, Tri 454, O Trigonas

Limonium narbonense

269.285, Art 191, N Koronisia; 271.545, Lef 110, Lefkas

Limonium virgatum

271.632, Eto 940, Lefkas

Linaria pelisseriana

267.153, Pre 211, NW Preveza; 267.221, Pre 215, Archangelo; 267.507, Pre 224, NO Nikopolis; 269.678, Eto 906, W Floriada; 269.941, Art 260, N Komboti; 273.526, Art 228, N Anemorrachi; 274.649, Kar 278, SW Mouzaki

Linaria simplex

266.271, Pre 181, W Agia; 269.097, Pre 284, Louros; 274.558, Kar 274, N Mouzaki

Linum bienne

265.635, The 419, S Igoumenitsa; 267.334, Pre 219, Kanalli; 267.736, Pre 235, WSW louros; 269.166, Pre 286, W arta; 270.451, Art 194, Petas; 270.988, Eto 931, N Amfilochia; 271.278, Lef 099, W Lefkas; 271.510, Lef 108, Lefkas; 274.009, Art 245, SW Vourgareli; 274.160, Art 251, SW Vourgareli; 275.211, Kar 297, NO Argithea

Linum catharticum

273.780, Art 237, W Mesounda; 273.888, Art 240, W Mesounda

Linum corymbulosum

266.302, Pre 183, ONO Ammoudia; 269.924, Art 260, N Komboti; 270.502, Art 194, Petas; 271.246, Lef 099, W Lefkas; 271.433, Lef 106, SSW Ag. Nikitas; 271.773, Lef 114, S Lefkas; 272.118, Lef 125, S Lygia; 272.298, Lef 131, W Drymonas; 272.711, Lef 146, NO Komilio; 272.982, Lef 152, S Hortata; 274.426, Art 259, N Ano Kalandini; 275.316, Tri 454, O Trigonas

Linum hirsutum

275.317, Tri 454, O Trigonas

Linum hologynum

265.785, Pre 162, Ammoudia; 266.040, Pre 174, O Parga; 266.420, Pre 186, Kastri; 266.561, Pre 191, NW Loutsa; 266.715, Pre 194, SO Loutsa; 267.126, Pre 211, NW Preveza; 267.489, Pre 223, Nikopolis; 267.799, Pre 238, Oropos; 268.592, Pre 266, SO Stefani; 268.920, Pre 278, SO Nikolitsa; 269.306, Art 192, NW Koronisia; 269.527, Eto 900, Komboti; 269.640, Eto 905, W Floriada; 269.777, Eto 909, Floriada; 269.937, Art 260, N Komboti; 270.168, Eto 922, S Menidi; 270.769, Art 205, SO Arta; 271.737, Lef 114, S Lefkas; 271.998, Lef 120, W Pigadisani; 272.978, Lef 152, S Hortata; 273.151, Art 213, NO Arta; 274.691, Kar 278, SW Mouzaki; 275.434, Eto 905, W Floriada

Linum nodiflorum

266.025, Pre 172, OSO Parga

Linum pubescens

265.880, Pre 166, N Ammoudia; 266.677, Pre 194, SO Loutsa; 266.960, Pre 205, SO Skepasti; 268.260, Pre 254, SSO Vrysoula; 268.352, Pre 257, S Vrysoula; 269.668, Eto 906, W Floriada; 270.556, Art 195, NW Diasello; 271.170, Eto 938, SO Drymos; 272.217, Lef 128, WNW Nidri; 273.021, Lef 155, SO Nikolis; 273.117, Art 213, NO Arta

Linum strictum subsp. spicatum

266.630, Pre 191, NW Loutsa; 271.241, Lef 099, W Lefkas; 271.367, Lef 102, NO Ag. Nikitas; 271.553, Lef 110, Lefkas; 271.639, Eto 940, Lefkas; 272.356, Lef 134, SO Exanthia; 272.717, Lef 146, NO Komilio; 272.804, Lef 149, S Athani; 273.054, Lef 156, SO Ag. Petro; 275.432, Pre 232, Kassopi

Linum tenuifolium

271.422, Lef 105, SSW Ag. Nikitas; 272.746, Lef 147, Komilio

Lolium multiflorum

obs., Pre 267, SO Stefani; obs., Eto 947, SSO Preveza; 265.772, The 424, Syvota; 265.968, Pre 169, O Parga; 266.406, Pre 186, Kastri; 266.447, Pre 188, NO Kanallaki; 266.788, Pre 198, N Riza; 267.097, Pre 210, NW Preveza; 267.165, Pre 212, SO Kastrosikia; 267.327, Pre 219, Kanalli; 267.480, Pre 223, Nikopolis; 267.585, Pre 229, NO Preveza; 267.619, Pre 231, SW Kassopi; 267.943, Pre 243, SW Preveza; 268.039, Eto 947, SSO Preveza; 268.586, Pre 266, SO Stefani; 268.752, Pre 272, S Thesprotiko; 268.948, Pre 279, S Assos; 269.175, Pre 286, W arta; 269.186, Art 187, W Arta; 269.315, Art 192, NW Koronisia; 269.473, Eto 899, Komboti; 269.543, Eto 901, SO Komboti; 269.622, Eto 904, W Floriada; 270.195, Eto 922, S Menidi; 270.266, Eto 924, Anixiatiko; 270.328, Eto 926, O Anixiatiko; 270.429, Art 194, Petas; 270.436, Art 194, Petas; 270.719, Art 204, SO Arta; 270.940, Art 212, SW Peranthi; 271.093, Eto 936, SO Sparto; 271.459, Lef 107, S Ag. Nikitas; 271.504, Lef 108, Lefkas; 271.652, Eto 941, SW Peratia; 271.772, Lef 114, S Lefkas; 272.064, Lef 123, S Lefkas; 272.932, Lef 151, S Hortata; 273.331, Art 219, NO Arta; 273.453, Art 225, O Kypseli; 273.580, Art 228, N Anemorrachi; 274.101, Art 249, SW Vourgareli; 274.541, Tri 449, O Pyli; 274.604, Kar 276, SW Mouzaki; 274.799, Kar 281, SW Mouzaki; 274.906, Kar 287, Pllatania

Lolium perenneobs., Art 189, N Koronisia; 266.057, Pre 174, O Parga; 266.753, Pre 196, SO Vrachos; 267.584, Pre 229, NO Preveza; 267.801, Pre 238, Oropos; 267.951, Pre 243, SW Preveza; 268.167, Pre 250, NNW Louros; 268.436, Pre 260, O Louros; 269.076, Pre 282, N Assos; 269.217, Art 188, SW Arta; 270.071, Art 265, Fotino; 270.295, Eto 925, W Anixiatiko; 270.439, Art 194, Petas; 270.838, Art 208, NW Alykes; 270.959, Eto 931, N Amfilochia; 271.263, Lef 099, W Lefkas; 271.360, Lef 102, NO Ag. Nikitas; 271.448, Lef 107, S Ag. Nikitas; 271.486, Lef 108, Lefkas; 271.647, Eto 941, SW Peratia; 271.866, Lef 117, SSW Lefkas; 272.096, Lef 125, S Lygia; 272.423, Lef 135, W Karya; 272.639, Lef 144, S Hortata; 272.785, Lef 148, S Dragano; 273.067, Lef 156, SO Ag. Petro; 273.176, Art 213, NO Arta; 273.254, Art 217, SW Ano Kalendini; 273.880, Art 240, W Mesounda; 273.968, Art 243, SW Vourgareli; 274.134, Art 251, SW Vourgareli; 274.431, Art 259, N Ano Kalandini; 274.462, Tri 447, Pyli; 274.511, Tri 448, Pyli; 274.570, Kar 275, S Mouzaki; 274.644, Kar 278, SW Mouzaki; 275.094, Kar 293, O Argitheia; 275.392, Pre 243, SW Preveza; 275.466, Kar 286, N Platania

Lolium rigidum

266.666, Pre 193, W Loutsa; 267.312, Pre 218, O Nea Sinopi; 267.832, Pre 240, SW Louros; 269.934, Art 260, N Komboti; 273.077, Lef 156, SO Ag. Petro; 274.401, Art 259, N Ano Kalandini; 274.545, Tri 449, O Pyli; 275.281, Tri 451, SO Orthovouni; 275.468, Pre 189, NO Kanallaki

Lolium rigidum subsp. lepturoides

271.527, Lef 109, Lefkas; 272.278, Lef 130, SO Karya; 272.558, Lef 142, N Hortata; 272.805, Lef 149, S Athani; 273.215, Art 214, NO Arta

Lolium temulentum

266.489, Pre 189, NO Kanallaki; 267.047, Pre 208, O Myrsini; 267.850, Pre 241, W Louros; 267.981, Eto 945, S Preveza; 268.272, Pre 254, SSO Vrysoula; 268.284, Pre 254, SSO Vrysoula; 268.413, Pre 260, O Louros; 268.735, Pre 271, S Thesprotiko; 268.880, Pre 277, Platania; 269.106, Pre 285, NW Arta; 269.369, Eto 896, Menidi; 271.195, Eto 939, NW Drymos; 273.307, Art 219, NO Arta; 273.921, Art 242, SW Vourgareli

Lomelosia brachiata

266.072, Pre 174, O Parga; 269.498, Eto 900, Komboti; 271.434, Lef 106, SSW Ag. Nikitas; 273.053, Lef 156, SO Ag. Petro; 274.762, Kar 280, SW Mouzaki; 275.250, Tri 450, W Kalambaka

Lomelosia epirota

267.715, Pre 234, Zalongo

Lonicera implexa

271.427, Lef 105, SSW Ag. Nikitas; 275.326, Tri 454, O Trigonas

Lonicera japonica

270.212, Eto 922, S Menidi; 271.514, Lef 108, Lefkas; 274.456, Tri 447, Pyli

Lotus

267.135, Pre 211, NW Preveza

Lotus angustissimus

271.349, Lef 101, SW Tsoukalades; 271.536, Lef 109, Lefkas; 273.503, Art 227, N Anemorrachi

Lotus conimbricensis

272.253, Lef 129, NNW Nidri; 274.672, Kar 278, SW Mouzaki

Lotus corniculatus

obs., Pre 213, SO Kastrosikia; 265.816, Pre 162, Ammoudia; 266.094, Pre 175, Parga; 266.195, Pre 178, NW Anthousa; 266.586, Pre 191, NW Loutsa; 266.760, Pre 196, SO Vrachos; 267.900, Pre 242, N Mytikas; 268.031, Eto 946, S Preveza; 268.403, Pre 259, Vrysoula; 269.819, Eto 911, NW Patriopoulo; 270.683, Art 201, NW Klidi; 271.290, Lef 100, W Lefkas; 271.408, Lef 104, Paralia Kathisma; 271.761, Lef 114, S Lefkas;

271.931, Lef 118, Lazarata; 271.978, Lef 120, W Pigadisani; 272.102, Lef 125, S Lygia; 272.309, Lef 131, W Drymonas; 272.441, Lef 135, W Karya; 272.650, Lef 144, S Hortata; 272.920, Lef 151, S Hortata; 272.980, Lef 152, S Hortata; 273.636, Art 230, N Anemorrachi; 273.680, Art 232, SO Athamani; 274.801, Kar 281, SW Mouzaki; 275.014, Kar 289, SW Platania; 275.072, Kar 292, O Argithea; 275.386, Pre 211, NW Preveza

Lotus edulis

265.620, The 419, S Igoumenitsa; 266.724, Pre 195, S Vrachos; 266.779, Pre 197, N Riza; 271.404, Lef 104, Paralia Kathisma; 271.582, Lef 111, Lefkas; 271.630, Eto 940, Lefkas; 272.067, Lef 123, S Lefkas

Lotus halophilus

266.663, Pre 193, W Loutsa; 271.576, Lef 111, Lefkas

Lotus ornithopodioides

obs., Pre 254, SSO Vrysoula; obs., Eto 949, WSW Vonitsa; obs., Eto 945, S Preveza; obs., Pre 243, SW Preveza; obs., Pre 170, O Parga; 265.540, The 419, S Igoumenitsa; 265.731, The 423, Syvota; 266.054, Pre 174, O Parga; 266.543, Pre 190, NO Kanallaki; 267.011, Pre 207, N Myrsini; 267.207, Pre 214, SO Kastrosikia; 267.441, Pre 221, N Preveza; 267.623, Pre 231, SW Kassopi; 267.848, Pre 241, W Louros; 268.007, Eto 945, S Preveza; 268.269, Pre 254, SSO Vrysoula; 268.540, Pre 263, S Thesprotiko; 268.782, Pre 273, Thesprotiko; 268.883, Pre 277, Platania; 269.071, Pre 282, N Assos; 269.428, Eto 899, Komboti; 269.619, Eto 904, W Floriada; 269.891, Art 260, N Komboti; 270.189, Eto 922, S Menidi; 270.331, Eto 926, O Anixiatiko; 270.453, Art 194, Petas; 270.613, Art 196, NW Diasello; 270.829, Art 207, NW Alykes; 271.034, Eto 933, NO Amfilochia; 271.073, Eto 935, NO Amfilochia; 271.255, Lef 099, W Lefkas; 271.585, Lef 111, Lefkas; 272.098, Lef 125, S Lygia; 272.183, Lef 127, W Nidri; 272.624, Lef 144, S Hortata; 272.814, Lef 149, S Athani; 272.928, Lef 151, S Hortata; 273.070, Lef 156, SO Ag. Petro; 273.470, Art 225, O Kypseli; 273.954, Art 243, SW Vourgareli; 274.620, Kar 276, SW Mouzaki

Lotus palustris

274.497, Tri 448, Pyli

Lotus preslii

269.716, Eto 908, W Floriada; 270.000, Art 262, W Fotino; 270.571, Art 195, NW Diasello; 273.165, Art 213, NO Arta; 273.529, Art 228, N Anemorrachi; 273.845, Art 238, W Mesounda; 273.937, Art 243, SW Vourgareli; 274.204, Art 252, SW Tetrakomo

Lunaria annua

266.839, Pre 201, SO Kanallaki; 270.069, Art 265, Fotino; 271.131, Eto 937, Loutraki; 271.720, Eto 944, Plagia; 271.844, Lef 116, SSW Lefkas

Lupinus albus subsp. graecus

268.819, Pre 275, N Thesprotiko

Luzula campestris

273.287, Art 218, SW Ano Kalendini

Luzula forsteri

269.720, Eto 908, W Floriada; 273.666, Art 231, S Athamani; 273.753, Art 235, SO Athamani

Luzula multiflora

270.039, Art 263, W Fotino; 273.767, Art 236, W Mesounda; 273.898, Art 240, W Mesounda

Lysimachia atropurpurea

269.416, Eto 898, N Menidi; 269.696, Eto 907, W Floriada; 270.620, Art 197, W Diasello; 274.311, Art 255, SW Tetrakomo; 274.402, Art 259, N Ano Kalandini; 274.560, Kar 274, N Mouzaki; 274.753, Kar 279, SW Mouzaki; 274.969, Kar 288, SW Platania

Lythrum hyssopifolia

268.295, Pre 255, SSO Vrysoula; 269.164, Pre 286, W arta; 270.320, Eto 926, O Anixiatiko; 270.812, Art 207, NW Alykes; 271.444, Lef 106, SSW Ag. Nikitas; 273.025, Lef 155, SO Nikolis; 273.111, Lef 158, Vasiliki

Lythrum junceum

266.060, Pre 174, O Parga; 267.154, Pre 212, SO Kastrosikia; 267.404, Pre 220, N Preveza; 267.579, Pre 229, NO Preveza; 270.819, Art 207, NW Alykes; 271.324, Lef 101, SW Tsoukalades; 271.502, Lef 108, Lefkas; 271.677, Eto 942, SW Peratia; 272.048, Lef 122, S Lefkas; 272.167, Lef 126, W Perigiali; 272.219, Lef 128, WNW Nidri; 272.991, Lef 153, S Manasi; 273.091, Lef 157, N Vasiliki; 273.112, Lef 158, Vasiliki

Malabaila aurea

obs., Pre 282, N Assos; obs., Pre 275, N Thesprotiko; obs., Pre 258, S Vrysoula; obs., Pre 255, SSO Vrysoula; obs., Pre 231, SW Kassopi; obs., Pre 202, SO Kanallaki; obs., Pre 184, OSO Ammoudia; 265.550, The 419, S Igoumenitsa; 265.770, The 424, Syvota; 266.030, Pre 173, O Parga; 266.147, Pre 176, NW Parga; 266.456, Pre 188, NO Kanallaki; 266.707, Pre 194, SO Loutsa; 266.941, Pre 204, SO Skepasti; 268.165, Pre 250, NNW Louros; 268.428, Pre 260, O Louros; 268.777, Pre 273, Thesprotiko; 268.866, Pre 277, Platania; 270.062, Art 265, Fotino; 270.896, Art 210, Peranthi; 271.050, Eto 934, NO Amfilochia; 271.108, Eto 936, SO Sparto; 272.147, Lef 126, W Perigiali; 272.407, Lef 134, SO Exanthia; 274.820, Kar 283, SW Mouzaki; 274.908, Kar 287, Pllatania

Malabaila involucrata

271.430, Lef 105, SSW Ag. Nikitas; 271.789, Lef 114, S Lefkas; 273.893, Art 240, W Mesounda; 275.156, Kar 295, NO Argitheia

Malcolmia graeca subsp. bicolor

275.030, Kar 290, SW Platania; 275.113, Kar 293, O Argitheia

Malcolmia graeca subsp. hydraea

265.543, The 419, S Igoumenitsa; 266.038, Pre 173, O Parga; 266.248, Pre 180, Anthousa; 266.303, Pre 183, ONO Ammoudia; 266.612, Pre 191, NW Loutsa; 266.978, Pre 206, SO Skepasti; 267.071, Pre 209, SO Myrsini; 267.500, Pre 224, NO Nikopolis; 267.648, Pre 231, SW Kassopi; 268.313, Pre 255, SSO Vrysoula; 268.498, Pre 261, ONO Louros; 268.789, Pre 274, N Thesprotiko; 268.928, Pre 279, S Assos; 269.047, Pre 282, N Assos; 269.554, Eto 901, SO Komboti; 269.867, Eto 912, NW Patriopoulo; 270.080, Art 266, O Fotino; 270.657, Art 200, NW Klidi; 270.901, Art 210, Peranthi; 271.029, Eto 933, NO Amfilochia; 271.219, Lef 99, N Lefkas; 271.251, Lef 99, N Lefkas; 271.561, Lef 110, Lefkas; 272.092, Lef 125, S Lygia; 272.151, Lef 126, W Perigiali; 272.247, Lef 128, WNW Nidri; 272.463, Lef 136, SW Karya; 272.537, Lef 141, NO Hortata

Malcolmia maritima

271.249, Lef 99, N Lefkas; 271.398, Lef 103, NO Ag. Nikitas; 271.528, Lef 109, Lefkas; 271.594, Lef 111, Lefkas; 271.637, Eto 940, Lefkas; 271.794, Lef 114, S Lefkas; 271.925, Lef 118, Lazarata; 271.983, Lef 120, W Pigadisani; 272.052, Lef 123, S Lefkas; 272.355, Lef 134, SO Exanthia; 272.603, Lef 144, S Hortata; 272.849, Lef 150, S Hortata; 273.084, Lef 156, SO Ag. Petro

Malcolmia nana

265.809, Pre 162, Ammoudia

Malcolmia orsiniana

273.737, Art 235, SO Athamani; 274.319, Art 256, SW Tetrakomo

Malva multiflora

266.073, Pre 174, O Parga; 266.142, Pre 176, NW Parga; 266.696, Pre 194, SO Loutsa; 267.051, Pre 208, O Myrsini; 267.127, Pre 211, NW Preveza; 267.460, Pre 222, Nikopolis; 267.470, Pre 223, Nikopolis; 267.928, Pre 242, N Mytikas; 268.463, Pre 261, ONO Louros; 269.220, Art 189, N Koronisia; 269.335, Art 193, NW Koronisia; 270.916, Art 210, Peranthi; 271.061, Eto 934, NO Amfilochia; 271.139, Eto 937, Loutraki; 271.825, Lef 116, SSW Lefkas; 271.959, Lef 119, SW Pigadisani; 272.878, Lef 150, S Hortata

Malva nicaeensis

267.145, Pre 211, NW Preveza; 267.310, Pre 218, O Nea Sinopi; 268.583, Pre 265, S Thesprotiko; 269.223, Art 189, N Koronisia; 269.693, Eto 907, W Floriada; 270.802, Art 207, NW Alykes; 271.719, Eto 944, Plagia

Malva sylvestris

obs., Pre 260, O Louros; obs., Pre 254, SSO Vrysoula; obs., Eto 950, WSW Vonitsa; obs., Pre 243, SW Preveza; obs., Pre 242, N Mytikas; obs., Pre 241, W Louros; obs., Pre 231, SW Kassopi; obs., Pre 223, Nikopolis; obs., Pre 163, Ammoudia; 265.652, The 420, Plataria; 265.784, The 424, Syvota; 266.261, Pre 181, W Agia; 266.440, Pre 187, NW Kanallaki; 266.786, Pre 198, N Riza; 267.054, Pre 208, O Myrsini; 267.102, Pre 210, NW Preveza; 267.250, Pre 216, SW Zalongo; 267.427, Pre 221, N Preveza; 267.993, Eto 945, S Preveza; 268.198, Pre 251, NNW Louros; 268.597, Pre 266, SO Stefani; 268.747, Pre 272, S Thesprotiko; 269.235, Art 189, N Koronisia; 269.700, Eto

907, W Floriada; 270.231, Eto 923, S Menidi; 270.536, Art 195, NW Diasello; 270.837, Art 208, NW Alykes; 271.006, Eto 932, Amfilochia; 271.103, Eto 936, SO Sparto; 271.276, Lef 099, W Lefkas; 271.520, Lef 109, Lefkas; 271.682, Eto 942, SW Peratia; 271.919, Lef 118, Lazarata; 272.383, Lef 134, SO Exanthia; 272.887, Lef 150, S Hortata; 273.205, Art 214, NO Arta; 274.129, Art 250, SW Vourgareli; 274.348, Art 258, N Ano Kalandini; 274.452, Tri 447, Pyli; 274.642, Kar 278, SW Mouzaki

Matricaria chamomilla

266.000, Pre 170, O Parga; 266.120, Pre 175, Parga; 266.483, Pre 189, NO Kanallaki; 266.717, Pre 195, S Vrachos; 266.901, Pre 204, SO Skepasti; 267.865, Pre 242, N Mytikas; 268.190, Pre 251, NNW Louros; 268.420, Pre 260, O Louros; 268.678, Pre 271, S Thesprotiko; 268.871, Pre 277, Platania; 269.200, Art 187, W Arta; 269.360, Eto 896, Menidi; 269.706, Eto 907, W Floriada; 269.810, Eto 910, O Floriada; 270.206, Eto 922, S Menidi; 270.327, Eto 926, O Anixiatiko; 270.513, Art 194, Petas; 270.737, Art 204, SO Arta; 270.867, Art 209, Kommeno; 270.974, Eto 931, N Amfilochia; 271.062, Eto 935, NO Amfilochia; 271.668, Eto 941, SW Peratia; 272.068, Lef 123, S Lefkas; 272.699, Lef 145, O Komilio; 273.976, Art 244, SW Vourgareli; 274.338, Art 258, N Ano Kalandini; 274.470, Tri 447, Pyli; 274.603, Kar 276, SW Mouzaki; 274.707, Kar 278, SW Mouzaki; 274.896, Kar 286, N Platania; obs., Eto 899, Komboti; obs., Art 189, N Koronisia; obs., Pre 254, SSO Vrysoula; obs., Eto 948, SSO Preveza; obs., Pre 243, SW Preveza; obs., Pre 241, W Louros; obs., Pre 237, W Louros; obs., Pre 231, SW Kassopi; obs., Pre 229, NO Preveza; obs., Pre 228, NO Preveza; obs., Pre 185, NO Loutsa; obs., Pre 184, OSO Ammoudia; obs., Pre 163, Ammoudia; obs., The 420, Platania; 265.692, The 421, Platania; 267.294, Pre 217, N Nea Sinopi; 267.496, Pre 223, Nikopolis; 273.851, Art 238, W Mesounda

Matthiola tricuspidata

266.658, Pre 193, W Loutsa; 267.118, Pre 210, NW Preveza; 267.183, Pre 213, SO Kastrosikia; 267.378, Pre 220, N Preveza; 267.871, Pre 242, N Mytikas; 268.027, Eto 946, S Preveza; 271.416, Lef 104, Paralia Kathisma; 271.535, Lef 109, Lefkas

Medicago arabica

obs., Pre 285, NW Arta; obs., Pre 281, Assos; obs., Pre 276, N Thesprotiko; obs., Pre 256, Vrysoula; obs., Pre 243, SW Preveza; obs., Pre 241, W Louros; obs., Pre 237, W Louros; obs., Pre 162, Ammoudia; 265.679, The 421, Platania; 265.760, The 424, Syvota; 266.465, Pre 188, NO Kanallaki; 266.763, Pre 197, N Riza; 267.159, Pre 212, SO Kastrosikia; 267.443, Pre 221, N Preveza; 267.886, Pre 242, N Mytikas; 268.253, Pre 253, NNW Louros; 268.439, Pre 260, O Louros; 268.609, Pre 267, SO Stefani; 269.023, Pre 281, Assos; 269.468, Eto 899, Komboti; 269.704, Eto 907, W Floriada; 270.023, Art 263, W Fotino; 270.273, Eto 924, Anixiatiko; 270.357, Eto 927, Loutro; 270.598, Art 196, NW Diasello; 272.514, Lef 139, NO Hortata; 272.687, Lef 145, O Komilio; 272.873, Lef 150, S Hortata; 273.499, Art 227, N Anemorrachi; 274.086, Art 248, SW Vourgareli

Medicago coronata

266.036, Pre 173, O Parga; 270.454, Art 194, Petas; 271.025, Eto 932, Amfilochia; 271.083, Eto 935, NO Amfilochia; 272.714, Lef 146, NO Komilio

Medicago disciformis

obs., Pre 258, S Vrysoula; 265.548, The 419, S Igoumenitsa; 266.196, Pre 178, NW Anthousa; 266.990, Pre 206, SO Skepasti; 267.596, Pre 231, SW Kassopi; 272.448, Lef 135, W Karya; 272.543, Lef 141, NO Hortata; 272.984, Lef 152, S Hortata; 274.589, Kar 275, S Mouzaki

Medicago littoralis

268.024, Eto 946, S Preveza

Medicago lupulina

266.560, Pre 191, NW Loutsa; 267.003, Pre 206, SO Skepasti; 267.089, Pre 210, NW Preveza; 267.681, Pre 232, Kassopi; 268.265, Pre 254, SSO Vrysoula; 269.086, Pre 283, N Assos; 269.258, Art 189, N Koronisia; 269.363, Eto 896, Menidi; 271.202, Eto 939, NW Drymos; 271.912, Lef 118, Lazarata; 271.992, Lef 120, W Pigadisani; 272.299, Lef 131, W Drymonas; 272.544, Lef 141, NO Hortata; 273.002, Lef 153, S Manasi; 273.200, Art 214, NO Arta; 274.092, Art 248, SW Vourgareli; 274.737, Kar 279, SW Mouzaki; 275.011, Kar 289, SW Platania; 275.130, Kar 294, O Argithea

Medicago marina

265.865, Pre 164, Ammoudia; 267.120, Pre 210, NW Preveza; 271.537, Lef 109, Lefkas

Medicago minima

obs., Eto 909, Floriada; obs., Eto 904, W Floriada; obs., Pre 281, Assos; obs., Pre 275, N Thesprotiko; obs., Pre 258, S Vrysoula; obs., Pre 258, S Vrysoula; obs., Eto 947, SSO Preveza; obs., Pre 237, W Louros; obs., Pre 191, NW Loutsa; obs., Pre 183, ONO Ammoudia; obs., Pre 178, NW Anthousa; obs., Pre 167, N Ammoudia; obs., Pre 165, N Ammoudia; obs., Pre 162, Ammoudia; 265.599, The 419, S Igoumenitsa; 265.671, The 420, Platania; 266.186, Pre 178, NW Anthousa; 266.285, Pre 181, W Agia; 266.577, Pre 191, NW Loutsa; 266.914, Pre 204, SO Skepasti; 267.001, Pre 206, SO Skepasti; 267.079, Pre 210, NW Preveza; 267.707, Pre 234, Zalongo; 267.913, Pre 242, N Mytikas; 267.972, Eto 945, S Preveza; 268.166, Pre 250, NNW Louros; 268.529, Pre 263, S Thesprotiko; 269.027, Pre 281, Assos; 269.585, Eto 903, O Komboti; 269.636, Eto 904, W Floriada; 269.890, Art 260, N Komboti; 270.491, Art 194, Petas; 270.543, Art 195, NW Diasello; 270.831, Art 207, NW Alykes; 271.469, Lef 107, S Ag. Nikitas; 271.563, Lef 110, Lefkas; 271.830, Lef 116, SSW Lefkas; 271.899, Lef 118, Lazarata; 271.997, Lef 120, W Pigadisani; 272.240, Lef 128, WNW Nidri; 272.374, Lef 134, SO Exanthia; 272.484, Lef 138, W Enklouvi; 272.641, Lef 144, S Hortata; 272.729, Lef 146, NO Komilio; 272.919, Lef 151, S Hortata; 273.125, Art 213, NO Arta; 273.187, Art 214, NO Arta; 273.357, Art 220, NO Arta; 273.429, Art 224, O Vourgareli; 273.550, Art 228, N Anemorrachi; 273.830, Art 238, W Mesounda; 273.950, Art 243, SW Vourgareli; 274.272, Art 254, SW Tetrakomo; 274.339, Art 258, N Ano Kalandini; 274.423, Art 259, N Ano Kalandini; 275.230, Kar 298, NO Argithea; 275.298, Tri 452, NW Orthovouni

Medicago monspeliaca

265.596, The 419, S Igoumenitsa; 267.702, Pre 234, Zalongo; 268.965, Pre 280, S Assos; 269.784, Eto 909, Floriada; 272.473, Lef 137, Karya; 273.245, Art 216, SW Ano Kalandini; 274.087, Art 248, SW Vourgareli; 274.864, Kar 286, N Platania

Medicago orbicularis

obs., Pre 275, N Thesprotiko; obs., Pre 267, SO Stefani; obs., Pre 259, Vrysoula; obs., Pre 256, Vrysoula; obs., Eto 947, SSO Preveza; obs., Eto 945, S Preveza; obs., Pre 243, SW Preveza; obs., Pre 240, SW Louros; obs., Pre 237, W Louros; obs., Pre 216, SW Zalongo; obs., Pre 189, NO Kanallaki; obs., Pre 178, NW Anthousa; obs., Pre 165, N Ammoudia; obs., Pre 163, Ammoudia; 265.573, The 419, S Igoumenitsa; 265.783, The 424, Syvota; 265.928, Pre 167, N Ammoudia; 266.223, Pre 178, NW Anthousa; 266.322, Pre 183, ONO Ammoudia; 266.609, Pre 191, NW Loutsa; 266.774, Pre 197, N Riza; 266.897, Pre 204, SO Skepasti; 267.028, Pre 207, N Myrsini; 267.122, Pre 210, NW Preveza; 267.442, Pre 221, N Preveza; 267.607, Pre 231, SW Kassopi; 268.013, Eto 945, S Preveza; 268.228, Pre 252, NNW Louros; 268.545, Pre 263, S Thesprotiko; 268.695, Pre 271, S Thesprotiko; 268.888, Pre 277, Platania; 269.054, Pre 282, N Assos; 269.146, Pre 285, NW Arta; 269.489, Eto 899, Komboti; 269.862, Eto 912, NW Patriopoulo; 269.884, Art 260, N Komboti; 270.507, Art 194, Petas; 270.558, Art 195, NW Diasello; 270.927, Art 211, Peranthi; 270.986, Eto 931, N Amfilochia; 271.124, Eto 937, Loutraki; 271.292, Lef 100, W Lefkas; 271.657, Eto 941, SW Peratia; 272.104, Lef 125, S Lygia; 272.494, Lef 138, W Enklouvi; 272.781, Lef 148, S Dragano; 272.891, Lef 150, S Hortata; 273.127, Art 213, NO Arta; 273.330, Art 219, NO Arta; 274.127, Art 250, SW Vourgareli; 274.441, Art 259, N Ano Kalandini; 274.778, Kar 280, SW Mouzaki

Medicago polymorpha

obs., Pre 285, NW Arta; obs., Pre 281, Assos; obs., Pre 275, N Thesprotiko; obs., Pre 259, Vrysoula; obs., Pre 254, SSO Vrysoula; obs., Eto 947, SSO Preveza; obs., Pre 243, SW Preveza; obs., Pre 241, W Louros; obs., Pre 240, SW Louros; obs., Pre 237, W Louros; obs., Pre 224, NO Nikopolis; obs., Pre 163, Ammoudia; 265.663, The 420, Platania; 265.732, The 423, Syvota; 266.116, Pre 175, Parga; 266.400, Pre 185, NO Loutsa; 266.631, Pre 192, SO Loutsa; 266.758, Pre 196, SO Vrachos; 267.034, Pre 207, N Myrsini; 267.107, Pre 210, NW Preveza; 267.301, Pre 217, N Nea Sinopi; 267.305, Pre 218, O Nea Sinopi; 267.391, Pre 220, N Preveza; 267.632, Pre 231, SW Kassopi; 268.000, Eto 945, S Preveza; 268.239, Pre 252, NNW Louros; 268.448, Pre 260, O Louros; 268.637, Pre 268, Petra; 268.691, Pre 271, S Thesprotiko; 268.885, Pre 277, Platania; 269.061, Pre 282, N Assos; 269.279, Art 191, N Koronisia; 269.309, Art 192, NW Koronisia; 269.376, Eto 896, Menidi; 269.419, Eto 899, Komboti; 269.873, Eto 912, NW Patriopoulo; 269.960, Art 260, N Komboti; 270.183, Eto 922, S Menidi; 270.308, Eto 925, W Anixiatiko; 270.508, Art 194, Petas; 270.757, Art 205, SO Arta; 270.868, Art 209, Kommeno; 270.957, Eto 931, N Amfilochia; 271.123, Eto 937, Loutraki; 271.302, Lef 100, W Lefkas; 271.615, Eto 940, Lefkas; 271.728, Eto 944, Plagia; 272.032, Lef 122, S Lefkas; 272.065, Lef 123, S Lefkas; 272.127, Lef 125, S Lygia; 272.889, Lef 150, S Hortata; 273.507, Art 227, N Anemorrachi; 273.563, Art 228, N Anemorrachi; 274.011, Art 245, SW Vourgareli; 274.044, Art 246, SW Vourgareli; 274.457, Tri 447, Pyli; 274.652, Kar 278, SW Mouzaki; 274.736, Kar 279, SW Mouzaki; 274.872, Kar 286, N Platania; 274.897, Kar 286, N Platania

Medicago rigidula

obs., Pre 243, SW Preveza; 266.252, Pre 180, Anthousa; 266.963, Pre 205, SO Skepasti; 267.238, Pre 216, SW Zalongo; 267.616, Pre 231, SW Kassopi; 268.673, Pre 271, S Thesprotiko; 268.963, Pre 280, S Assos; 269.001, Pre 281, Assos; 269.574, Eto 902, O Komboti; 269.781, Eto 909, Floriada; 269.910, Art 260, N Komboti; 270.626, Art 197, W Diasello; 270.903, Art 210, Peranthi; 270.930, Art 211, Peranthi; 271.200, Eto 939, NW Drymos; 272.706, Lef 145, O Komilio; 272.866, Lef 150, S Hortata; 273.178, Art 213, NO Arta; 273.194, Art 214, NO Arta; 273.234, Art 215, SW Ano Kalandini;

273.364, Art 220, NO Arta; 273.558, Art 228, N Anemorrachi; 273.621, Art 229, N Anemorrachi; 274.088, Art 248, SW Vourgareli; 274.857, Kar 286, N Platania; 275.208, Kar 297, NO Argitheia; 275.445, Lef 138, W Enklouvi

Medicago sativa

obs., Eto 909, Floriada; 266.401, Pre 185, NO Loutsa; 266.713, Pre 194, SO Loutsa; 266.769, Pre 197, N Riza; 267.260, Pre 217, N Nea Sinopi; 268.125, Pre 250, NNW Louros; 268.416, Pre 260, O Louros; 268.738, Pre 272, S Thesprotiko; 269.103, Pre 284, Louros; 269.184, Art 187, W Arta; 269.255, Art 189, N Koronisia; 269.400, Eto 898, N Menidi; 270.666, Art 201, NW Klidi; 270.883, Art 209, Kommeno; 270.966, Eto 931, N Amfilochia; 273.114, Art 213, NO Arta; 274.109, Art 249, SW Vourgareli; 274.465, Tri 447, Pyli; 274.782, Kar 280, SW Mouzaki

Medicago truncatula

265.649, The 420, Platania; 266.197, Pre 178, NW Anthousa; 266.647, Pre 192, SO Loutsa; 266.656, Pre 193, W Loutsa; 266.718, Pre 195, S Vrachos; 267.194, Pre 214, SO Kastrosikia; 267.562, Pre 228, NO Preveza; 267.875, Pre 242, N Mytikas; 267.912, Pre 242, N Mytikas; 271.343, Lef 101, SW Tsoukalades; 271.406, Lef 104, Paralia Kathisma

Medicago turbinata

265.820, Pre 162, Ammoudia; 265.831, Pre 162, Ammoudia; 265.858, Pre 164, Ammoudia; 266.756, Pre 196, SO Vrachos; 266.811, Pre 199, W Riza; 267.178, Pre 213, SO Kastrosikia; 270.280, Eto 925, W Anixiatiko; 270.828, Art 207, NW Alykes; 271.538, Lef 109, Lefkas; 273.093, Lef 158, Vasiliki; 275.446, Lef 101, SW Tsoukalades

Melia azedarach 266.516, Pre 189, NO Kanallaki; 268.446, Pre 260, O Louros

Melica ciliata

268.201, Pre 251, NNW Louros; 268.475, Pre 261, ONO Louros; 268.831, Pre 276, N Thesprotiko; 270.076, Art 266, O Fotino; 270.921, Art 211, Peranthi; 271.057, Eto 934, NO Amfilochia; 271.090, Eto 936, SO Sparto; 272.296, Lef 131, W Drymonas; 272.756, Lef 147, Komilio; 274.278, Art 254, SW Tetrakomo; 274.766, Kar 280, SW Mouzaki; 275.012, Kar 289, SW Platania; 275.272, Tri 450, W Kalambaka

Melica minuta

271.394, Lef 103, NO Ag. Nikitas

Melica transsilvanica

270.233, Eto 923, S Menidi; 271.812, Lef 115, S Lefkas; 272.391, Lef 134, SO Exanthia; 273.493, Art 227, N Anemorrachi; 273.581, Art 228, N Anemorrachi; 274.074, Art 247, SW Vourgareli; 274.542, Tri 449, O Pyli

Melica uniflora

269.014, Pre 281, Assos; 269.748, Eto 908, W Floriada; 270.349, Eto 927, Loutro; 273.749, Art 235, SO Athamani; 273.859, Art 239, W Mesounda

Melilotus altissimus

274.099, Art 248, SW Vourgareli

Melilotus elegans

272.415, Lef 135, W Karya; 272.593, Lef 143, Hortata

Melilotus graecus

269.045, Pre 282, N Assos; 269.923, Art 260, N Komboti; 272.373, Lef 134, SO Exanthia; 272.735, Lef 146, NO Komilio; 274.855, Kar 286, N Platania

Melilotus indicus

265.854, Pre 164, Ammoudia; 266.055, Pre 174, O Parga; 266.405, Pre 186, Kastri; 267.375, Pre 220, N Preveza; 267.563, Pre 228, NO Preveza; 267.923, Pre 242, N Mytikas; 267.941, Pre 243, SW Preveza; 268.061, Eto 947, SSO Preveza; 268.414, Pre 260, O Louros; 268.663, Pre 270, Strongyli; 269.104, Pre 284, Louros; 269.213, Art 188, SW Arta; 269.263, Art 190, N Koronisia; 270.074, Art 265, Fotino; 270.210, Eto 922, S Menidi; 270.289, Eto 925, W Anixiatiko; 270.815, Art 207, NW Alykes; 270.879, Art 209, Kommeno; 270.887, Art 209, Kommeno; 271.151, Eto 937, Loutraki; 271.337, Lef 101, SW Tsoukalades; 271.460, Lef 107, S Ag. Nikitas; 271.477, Lef 108, Lefkas; 271.551, Lef 110, Lefkas; 271.640, Eto 940, Lefkas; 271.706, Eto 944, Plagia; 271.873, Lef 117, SSW Lefkas; 272.033, Lef 122, S Lefkas; 272.784, Lef 148, S Dragano; 273.105, Lef 158, Vasiliki; 274.461, Tri 447, Pyli

Melilotus italicus

267.717, Pre 234, Zalongo; 271.127, Eto 937, Loutraki; 271.134, Eto 937, Loutraki; 271.923, Lef 118, Lazarata; 272.347, Lef 133, SW Drymonas; 275.450, Pre 262, S Thesprotiko

Melilotus neapolitanus

269.091, Pre 283, N Assos; 269.438, Eto 899, Komboti; 269.563, Eto 902, O Komboti; 269.624, Eto 904, W Floriada; 269.982, Art 261, N Komboti; 270.133, Art 267, O Fotino; 270.283, Eto 925, W Anixiatiko; 270.609, Art 196, NW Diasello; 270.682, Art 201, NW Klidi; 271.036, Eto 933, NO Amfilochia; 271.624, Eto 940, Lefkas; 273.247, Art 216, SW Ano Kalendini; 273.320, Art 219, NO Arta; 273.456, Art 225, O Kypseli; 273.693, Art 232, SO Athamani; 273.999, Art 245, SW Vourgareli; 274.132, Art 250, SW Vourgareli; 274.251, Art 253, SW Tetrakomo; 274.264, Art 254, SW Tetrakomo; 274.364, Art 258, N Ano Kalandini; 274.473, Tri 447, Pyli

Melilotus officinalis

273.849, Art 238, W Mesounda; 275.371, Ioa 1054, WSW Votonosi

Melilotus segetalis

268.622, Pre 267, SO Stefani; 269.547, Eto 901, SO Komboti; 270.759, Art 205, SO Arta; 270.834, Art 207, NW Alykes

Melittis melissophyllum

273.868, Art 239, W Mesounda

Mentha microphylla

274.513, Tri 448, Pyli

Mentha pulegium

271.701, Eto 943, N Plagia; obs., Eto 899, Komboti; obs., Art 193, NW Koronisia; obs., Pre 258, S Vrysoula; obs., Eto 950, WSW Vonitsa; obs., Eto 947, SSO Preveza; obs., Pre 240, SW Louros; obs., Pre 237, W Louros; obs., Pre 216, SW Zalongo; obs., Pre 213, SO Kastrosikia; obs., Pre 207, N Myrsini; obs., Pre 191, NW Loutsa; obs., Pre 187, NW Kanallaki; obs., Pre 183, ONO Ammoudia; obs., Pre 178, NW Anthousa; obs., Pre 163, Ammoudia; obs., The 423, Syvota; 265.542, The 419, S Igoumenitsa; 266.023, Pre 171, O Parga; 266.115, Pre 175, Parga; 266.512, Pre 189, NO Kanallaki; 266.568, Pre 191, NW Loutsa; 266.927, Pre 204, SO Skepasti; 267.115, Pre 210, NW Preveza; 267.612, Pre 231, SW Kassopi; 267.914, Pre 242, N Mytikas; 268.251, Pre 253, NNW Louros; 268.491, Pre 261, ONO Louros; 268.728, Pre 271, S Thesprotiko; 268.886, Pre 277, Platania; 269.147, Pre 285, NW Arta; 269.148, Pre 285, NW Arta; 269.299, Art 192, NW Koronisia; 269.362, Eto 896, Menidi; 269.996, Art 261, N Komboti; 270.219, Eto 922, S Menidi; 270.493, Art 194, Petas; 270.912, Art 210, Peranthi; 271.000, Eto 932, Amfilochia; 271.059, Eto 934, NO Amfilochia; 271.261, Lef 99, N Lefkas; 271.581, Lef 111, Lefkas; 271.850, Lef 117, SSW Lefkas; 271.961, Lef 119, SW Pigadisani; 272.587, Lef 143, Hortata; 272.808, Lef 149, S Athani; 273.014, Lef 154, SO Nikolis; 273.242, Art 216, SW Ano Kalendini; 274.472, Tri 447, Pyli

Micromeria graeca subsp. graeca

265.614, The 419, S Igoumenitsa; 265.775, The 424, Syvota; 265.936, Pre 167, N Ammoudia; 266.199, Pre 178, NW Anthousa; 266.267, Pre 181, W Agia; 266.318, Pre 183, ONO Ammoudia; 266.714, Pre 194, SO Loutsa; 266.752, Pre 196, SO Vrachos; 267.068, Pre 209, SO Myrsini; 267.197, Pre 214, SO Kastrosikia; 267.351, Pre 219, Kanalli; 268.038, Eto 947, SSO Preveza; 268.103, Eto 950, WSW Vonitsa; 269.565, Eto 902, O Komboti; 269.605, Eto 904, W Floriada; 269.881, Art 260, N Komboti; 270.492, Art 194, Petas; 271.467, Lef 107, S Ag. Nikitas; 272.962, Lef 152, S Hortata

Micromeria juliana

271.033, Eto 933, NO Amfilochia; 271.826, Lef 116, SSW Lefkas; 272.250, Lef 128, WNW Nidri; 274.119, Art 249, SW Vourgareli; 274.798, Kar 281, SW Mouzaki

Microthlaspi perfoliatum

266.925, Pre 204, SO Skepasti; 269.823, Eto 911, NW Patriopoulo; 273.392, Art 221, W Vourgareli; 275.101, Kar 293, O Argithea; 275.241, Kar 298, NO Argithea

Minuartia attica subsp. attica

275.102, Kar 293, O Argithea; 275.180, Kar 296, NO Argithea

Minuartia eurytanica

275.320, Tri 454, O Trigonas

Minuartia hybrida

265.888, Pre 166, N Ammoudia; 266.837, Pre 201, SO Kanallaki; 268.372, Pre 258, S Vrysoula; 268.820, Pre 275, N Thesprotiko; 270.371, Eto 928, O Loutro; 270.605, Art 196, NW Diasello; 271.929, Lef 118, Lazarata; 273.356, Art 220, NO Arta; 274.008, Art

245, SW Vourgareli; 274.370, Art 258, N Ano Kalandini; 274.610, Kar 276, SW Mouzaki; 274.793, Kar 280, SW Mouzaki; 275.017, Kar 289, SW Platania; 275.363, Ioa 1053, W Votonosi; 275.457, Art 220, NO Arta

Minuartia mediterranea

265.606, The 419, S Igoumenitsa; 265.736, The 423, Syvota; 269.641, Eto 905, W Floriada; 270.011, Art 262, W Fotino; 270.627, Art 197, W Diasello; 272.357, Lef 134, SO Exanthia; 272.487, Lef 138, W Enklouvi; 272.596, Lef 143, Hortata; 272.809, Lef 149, S Athani; 275.456, Lef 148, S Dragano

Misopates orontium

265.571, The 419, S Igoumenitsa; 266.259, Pre 181, W Agia; 266.314, Pre 183, ONO Ammoudia; 268.132, Pre 250, NNW Louros; 269.096, Pre 284, Louros; 269.484, Eto 899, Komboti; 269.887, Art 260, N Komboti; 272.221, Lef 128, WNW Nidri; 272.676, Lef 145, O Komilio; 272.807, Lef 149, S Athani; 272.958, Lef 152, S Hortata

Moenchia mantica

267.504, Pre 224, NO Nikopolis; 267.825, Pre 240, SW Louros; 268.243, Pre 253, NNW Louros; 269.761, Eto 909, Floriada; 270.312, Eto 926, O Anixiatiko; 273.619, Art 229, N Anemorrachi; 274.828, Kar 283, SW Mouzaki; 274.965, Kar 288, SW Platania; 275.461, Eto 909, Floriada; 275.462, Art 259, N Ano Kalandini

Muscari comosum

obs., Pre 282, N Assos; obs., Pre 207, N Myrsini; obs., Pre 191, NW Loutsa; 265.953, Pre 168, N Ammoudia; 266.870, Pre 203, SO Kanallaki; 269.680, Eto 906, W Floriada; 270.632, Art 198, WNW Diasello; 271.897, Lef 118, Lazarata; 272.332, Lef 132, SW Drymonas; 274.783, Kar 280, SW Mouzaki

Muscari neglectum

265.903, Pre 166, N Ammoudia

Myosotis arvensis

268.393, Pre 259, Vrysoula; 268.645, Pre 269, S Petra; 270.394, Eto 930, O Loutro; 273.606, Art 229, N Anemorrachi; 273.705, Art 233, SO Athamani; 273.814, Art 237, W Mesounda; 273.974, Art 243, SW Vourgareli; 274.005, Art 245, SW Vourgareli; 274.027, Art 246, SW Vourgareli; 274.186, Art 252, SW Tetrakomo; 274.337, Art 257, NO Ano Kalandini; 274.804, Kar 281, SW Mouzaki; 274.976, Kar 288, SW Platania; 275.224, Kar 298, NO Argitheia; 275.366, Ioa 1053, W Votonosi

Myosotis ramosissima

266.846, Pre 202, SO Kanallaki; 267.664, Pre 232, Kassopi; 270.150, Art 268, O Fotino; 274.230, Art 252, SW Tetrakomo; 274.284, Art 255, SW Tetrakomo; 274.636, Kar 277, SW Mouzaki; 275.022, Kar 290, SW Platania; 275.418, Eto 943, N Plagia

Myosotis sylvatica subsp. cyanea

273.375, Art 221, W Vourgareli; 273.664, Art 231, S Athamani; 273.757, Art 236, W Mesounda; 273.800, Art 237, W Mesounda; 274.992, Kar 289, SW Platania; 275.103, Kar 293, O Argitheia; 275.195, Kar 297, NO Argitheia

Nasturtium officinale

obs., Art 189, N Koronisia; 266.141, Pre 176, NW Parga; 266.375, Pre 185, NO Loutsa; 267.403, Pre 220, N Preveza; 268.302, Pre 255, SSO Vrysoula; 268.348, Pre 257, S Vrysoula; 273.449, Art 225, O Kypseli; 275.028, Kar 290, SW Platania

Neatostema apulum

269.671, Eto 906, W Floriada

Neottia ovata

273.883, Art 240, W Mesounda; 275.025, Kar 290, SW Platania

Nerium oleanderobs., The 419, S Igoumenitsa; 266.316, Pre 183, ONO Ammoudia

Nigella arvensis subsp. aristata

275.302, Tri 453, OSO Trigonas

Nigella damascena

obs., Pre 170, O Parga; 265.983, Pre 169, O Parga; 266.161, Pre 177, Anthousa; 266.304, Pre 183, ONO Ammoudia; 267.338, Pre 219, Kanalli; 267.950, Pre 243, SW Preveza; 268.151, Pre 250, NNW Louros; 268.594, Pre 266, SO Stefani; 269.092, Pre 284, Louros; 269.118, Pre 285, NW Arta; 269.329, Art 193, NW Koronisia; 269.475, Eto 899, Komboti; 269.984, Art 261, N Komboti; 270.174, Eto 922, S Menidi; 270.366, Eto 928, O Loutro; 270.607, Art 196, NW Diasello; 270.902, Art 210, Peranthi; 271.064, Eto 935, NO Amfilochia; 271.099, Eto 936, SO Sparto; 271.158, Eto 938, SO Drymos; 271.212, Lef 99, N Lefkas; 271.371, Lef 102, NO Ag. Nikitas; 271.492, Lef 108, Lefkas; 271.598, Lef 111, Lefkas; 271.760, Lef 114, S Lefkas; 271.900, Lef 118, Lazarata; 272.116, Lef 125, S Lygia; 272.194, Lef 127, W Nidri; 272.232, Lef 128, WNW Nidri; 272.382, Lef 134, SO Exanthia; 272.683, Lef 145, O Komilio; 272.763, Lef 147, Komilio; 272.806, Lef 149, S Athani; 272.905, Lef 151, S Hortata; 273.064, Lef 156, SO Ag. Petro; 274.596, Kar 276, SW Mouzaki; 274.643, Kar 278, SW Mouzaki; 274.895, Kar 286, N Platania; 275.252, Tri 450, W Kalambaka

Notobasis syriaca

271.003, Eto 932, Amfilochia

Oenanthe fistulosa

267.969, Eto 945, S Preveza; 268.535, Pre 263, S Thesprotiko; 268.628, Pre 268, Petra; 269.304, Art 192, NW Koronisia; 269.372, Eto 896, Menidi; 269.412, Eto 898, N Menidi; 270.259, Eto 924, Anixiatiko; 270.878, Art 209, Kommemo

Oenanthe lachenalii

265.846, Pre 163, Ammoudia

Oenanthe pimpinelloides

265.669, The 420, Platania; 266.105, Pre 175, Parga; 266.243, Pre 179, NW Anthousa; 266.773, Pre 197, N Riza; 266.969, Pre 205, SO Skepasti; 267.103, Pre 210, NW Preveza; 267.303, Pre 217, N Nea Sinopi; 267.431, Pre 221, N Preveza; 267.467, Pre

223, Nikopolis; 267.789, Pre 237, W Louros; 267.822, Pre 240, SW Louros; 268.248, Pre 253, NNW Louros; 268.300, Pre 255, SSO Vrysoula; 268.383, Pre 259, Vrysoula; 269.207, Art 188, SW Arta; 270.754, Art 205, SO Arta; 271.511, Lef 108, Lefkas; 272.043, Lef 122, S Lefkas; 272.171, Lef 126, W Perigiali; 272.218, Lef 128, WNW Nidri; 272.614, Lef 144, S Hortata; 272.924, Lef 151, S Hortata; 274.634, Kar 277, SW Mouzaki

Oenanthe silaifolia

267.547, Pre 227, NO Preveza; 268.617, Pre 267, SO Stefani; 270.373, Eto 928, O Loutro; 271.879, Lef 118, Lazarata; 274.632, Kar 277, SW Mouzaki; 274.713, Kar 279, SW Mouzaki

Oenothera speciosa

266.080, Pre 175, Parga

Onobrychis aequidentata

obs., Pre 214, SO Kastrosikia; 266.523, Pre 190, NO Kanallaki; 267.015, Pre 207, N Myrsini; 268.382, Pre 259, Vrysoula; 269.004, Pre 281, Assos; 269.449, Eto 899, Komboti; 269.511, Eto 900, Komboti; 269.930, Art 260, N Komboti; 270.495, Art 194, Petas; 271.748, Lef 114, S Lefkas; 272.244, Lef 128, WNW Nidri; 272.949, Lef 152, S Hortata; 273.123, Art 213, NO Arta; 274.695, Kar 278, SW Mouzaki

Onobrychis alba subsp. alba

270.677, Art 201, NW Klidi; 274.282, Art 255, SW Tetrakomo

Onobrychis caput-galli

266.678, Pre 194, SO Loutsa; 266.807, Pre 199, W Riza; 266.991, Pre 206, SO Skepasti; 267.144, Pre 211, NW Preveza; 267.235, Pre 216, SW Zalongo; 267.720, Pre 235, WSW Louros; 268.087, Eto 949, WSW Vonitsa; 268.266, Pre 254, SSO Vrysoula; 268.823, Pre 275, N Thesprotiko; 269.003, Pre 281, Assos; 269.336, Art 193, NW Koronisia; 269.519, Eto 900, Komboti; 269.602, Eto 904, W Floriada; 269.769, Eto 909, Floriada; 269.913, Art 260, N Komboti; 270.130, Art 267, O Fotino; 270.389, Eto 929, O Loutro; 270.561, Art 195, NW Diasello; 271.009, Eto 932, Amfilochia; 271.689, Eto 942, SW Peratia; 271.803, Lef 115, S Lefkas; 271.986, Lef 120, W Pigadisani; 272.372, Lef 134, SO Exanthia; 272.703, Lef 145, O Komilio; 272.855, Lef 150, S Hortata; 273.189, Art 214, NO Arta; 273.322, Art 219, NO Arta; 273.510, Art 227, N Anemorrachi; 273.541, Art 228, N Anemorrachi; 274.013, Art 245, SW Vourgareli; 274.297, Art 255, SW Tetrakomo; 274.403, Art 259, N Ano Kalandini; 274.581, Kar 275, S Mouzaki; 274.674, Kar 278, SW Mouzaki; 275.260, Tri 450, W Kalambaka

Onobrychis pindicola

266.957, Pre 205, SO Skepasti; 270.630, Art 198, WNW Diasello; 273.141, Art 213, NO Arta; 273.473, Art 225, O Kypseli; 275.097, Kar 293, O Argithea; 275.346, Ioa 1052, WSW Metsovo; 275.381, Ioa 1055, NO Analipsi

Ononis ornithopodioides

265.958, Pre 168, N Ammoudia; 266.035, Pre 173, O Parga; 266.600, Pre 191, NW Loutsa

Ononis pusilla

266.809, Pre 199, W Riza; 273.038, Lef 155, SO Nikolis

Ononis reclinata

266.754, Pre 196, SO Vrachos; 270.425, Eto 930, O Loutro; 271.250; 272.227, Lef 128, WNW Nidri; 272.317, Lef 131, W Drymonas

Onosma heterophylla

274.289, Art 255, SW Tetrakomo; 274.290, Art 255, SW Tetrakomo; 275.378, loa 1055, NO Analipsi

Ophrys apifera

273.935, Art 243, SW Vourgareli; 274.246, Art 253, SW Tetrakomo; 274.803, Kar 281, SW Mouzaki

Ophrys bombyliflora

265.942, Pre 167, N Ammoudia

Ophrys ferrum-equinum

obs., Pre 207, N Myrsini; obs., Pre 167, N Ammoudia; 265.787, Pre 162, Ammoudia; 266.557, Pre 191, NW Loutsa; 266.942, Pre 204, SO Skepasti; 266.996, Pre 206, SO Skepasti; 270.530, Art 195, NW Diasello

Ophrys fusca subsp. fusca

265.705, The 422, Plataria; 272.477, Lef 137, Karya

Ophrys helenae

obs., Pre 207, N Myrsini; 265.796, Pre 162, Ammoudia

Ophrys lutea subsp. galilaea

265.990, Pre 169, O Parga; 266.988, Pre 206, SO Skepasti; 267.791, Pre 237, W Louros

Ophrys lutea subsp. minor

obs., Pre 178, NW Anthousa; obs., Pre 179, NW Anthousa

Ophrys mammosa

obs., Pre 216, SW Zalongo; 266.674, Pre 194, SO Loutsa; 268.336, Pre 257, S Vrysoula

Ophrys scolopax subsp. cornuta

obs., Pre 167, N Ammoudia; 265.909, Pre 166, N Ammoudia; 266.968, Pre 205, SO Skepasti; 268.334, Pre 256, Vrysoula; 269.595, Eto 903, O Komboti; 271.835, Lef 116, SSW Lefkas; 271.905, Lef 118, Lazarata; 272.210, Lef 128, WNW Nidri; 273.000, Lef 153, S Manasi; 273.168, Art 213, NO Arta; 273.369, Art 220, NO Arta; 274.816, Kar 282, SW Mouzaki; 275.006, Kar 289, SW Platania

Ophrys sphegodes subsp. epirotica

265.795, Pre 162, Ammoudia; 266.610, Pre 191, NW Loutsa; 275.328, Tri 455, WNW Koridallou

Ophrys sphegodes* subsp. *sphegodes

273.340, Art 219, NO Arta; 273.474, Art 225, O Kypseli; 275.372, Ioa 1055, NO Analipsi

Ophrys spruneri

266.958, Pre 205, SO Skepasti; 270.077, Art 266, O Fotino

Orchis italica

266.970, Pre 205, SO Skepasti; 268.319, Pre 255, SSO Vrysoula

Orchis mascula

273.718, Art 234, SO Athamani

Orchis quadripunctata

266.865, Pre 202, SO Kanallaki

Orlaya daucoides

266.287, Pre 182, W Agia; 266.832, Pre 201, SO Kanallaki; 267.680, Pre 232, Kassopi; 268.911, Pre 278, SO Nikolitsa; 268.975, Pre 281, Assos; 269.422, Eto 899, Komboti; 269.715, Eto 908, W Floriada; 269.771, Eto 909, Floriada; 269.896, Art 260, N Komboti; 270.110, Art 267, O Fotino; 270.633, Art 198, WNW Diasello; 271.438, Lef 106, SSW Ag. Nikitas; 272.325, Lef 132, SW Drymonas; 272.395, Lef 134, SO Exanthia; 272.670, Lef 145, O Komilio; 272.824, Lef 149, S Athani; 272.907, Lef 151, S Hortata; 273.260, Art 217, SW Ano Kalendini; 273.396, Art 222, W Vourgareli; 273.555, Art 228, N Anemorrachi; 273.571, Art 228, N Anemorrachi; 273.687, Art 232, SO Athamani; 273.804, Art 237, W Mesounda; 273.942, Art 243, SW Vourgareli; 274.149, Art 251, SW Vourgareli; 274.182, Art 252, SW Tetrakomo; 274.433, Art 259, N Ano Kalandini; 274.981, Kar 288, SW Platania; 275.048, Kar 291, SW Platania; 275.178, Kar 296, NO Argitheia

Orlaya daucorlaya

265.712, The 422, Platania; 266.320, Pre 183, ONO Ammoudia; 266.894, Pre 204, SO Skepasti; 270.688, Art 202, SO Klidi; 270.750, Art 204, SO Arta; 271.321, Lef 100, W Lefkas; 271.739, Lef 114, S Lefkas; 271.977, Lef 120, W Pigadisani; 272.152, Lef 126, W Perigiali; 272.201, Lef 127, W Nidri; 273.177, Art 213, NO Arta; 273.222, Art 215, SW Ano Kalendini; 274.105, Art 249, SW Vourgareli; 274.225, Art 252, SW Tetrakomo; 274.768, Kar 280, SW Mouzaki; 274.978, Kar 288, SW Platania; 275.158, Kar 295, NO Argitheia; 275.256, Tri 450, W Kalambaka

Orlaya grandiflora

268.506, Pre 262, S Thesprotiko; 268.828, Pre 276, N Thesprotiko

Ornithogalum exscapum

266.843, Pre 202, SO Kanallaki; 270.587, Art 196, NW Diasello; 273.398, Art 222, W Vourgareli; 275.210, Kar 297, NO Argitheia

Ornithogalum gussonii

265.975, Pre 169, O Parga; 266.160, Pre 177, Anthousa; 266.983, Pre 206, SO Skepasti; 268.376, Pre 259, Vrysoula; 268.981, Pre 281, Assos; 269.048, Pre 282, N Assos; 269.725, Eto 908, W Floriada; 270.152, Art 268, O Fotino; 270.555, Art 195, NW Diasello; 273.706, Art 233, SO Athamani; 273.765, Art 236, W Mesounda; 273.810, Art 237, W Mesounda

Ornithogalum montanum

275.313, Tri 453, OSO Trigonas

Ornithogalum prasinantherum

266.027, Pre 172, OSO Parga; 269.979, Art 261, N Komboti; 270.480, Art 194, Petas; 271.238, Lef 99, N Lefkas; 271.780, Lef 114, S Lefkas; 271.903, Lef 118, Lazarata; 272.211, Lef 128, WNW Nidri; 272.754, Lef 147, Komilio; 274.814, Kar 282, SW Mouzaki

Ornithopus compressus

267.222, Pre 215, Archangelo; 267.929, Pre 242, N Mytikas; 269.990, Art 261, N Komboti; 270.172, Eto 922, S Menidi; 272.254, Lef 129, NNW Nidri; 273.613, Art 229, N Anemorrachi; 274.168, Art 251, SW Vourgareli; 274.191, Art 252, SW Tetrakomo

Orobanche

265.700, The 422, Plataria; 265.828, Pre 162, Ammoudia; 265.892, Pre 166, N Ammoudia; 265.916, Pre 166, N Ammoudia; 266.312, Pre 183, ONO Ammoudia; 266.478, Pre 189, NO Kanallaki; 266.597, Pre 191, NW Loutsa; 266.771, Pre 197, N Riza; 266.848, Pre 202, SO Kanallaki; 266.886, Pre 204, SO Skepasti; 267.022, Pre 207, N Myrsini; 267.026, Pre 207, N Myrsini; 267.052, Pre 208, O Myrsini; 267.053, Pre 208, O Myrsini; 267.219, Pre 214, SO Kastrosikia; 267.251, Pre 216, SW Zalongo; 267.329, Pre 219, Kanalli; 267.414, Pre 221, N Preveza; 267.613, Pre 231, SW Kassopi; 267.674, Pre 232, Kassopi; 267.711, Pre 234, Zalongo; 268.119, Eto 950, WSW Vonitsa; 268.230, Pre 252, NNW Louros; 268.490, Pre 261, ONO Louros; 268.801, Pre 274, N Thesprotiko; 268.959, Pre 280, S Assos; 268.996, Pre 281, Assos; 269.755, Eto 908, W Floriada; 270.073, Art 265, Fotino; 270.360, Eto 927, Loutro; 270.365, Eto 928, O Loutro; 270.797, Art 206, Alykes; 271.168, Eto 938, SO Drymos; 271.497, Lef 108, Lefkas; 271.543, Lef 109, Lefkas; 271.573, Lef 111, Lefkas; 271.613, Eto 940, Lefkas; 271.846, Lef 116, SSW Lefkas; 272.230, Lef 128, WNW Nidri; 272.350, Lef 133, SW Drymonas; 272.712, Lef 146, NO Komilio; 272.769, Lef 147, Komilio; 273.003, Lef 153, S Manasi; 273.502, Art 227, N Anemorrachi; 274.830, Kar 283, SW Mouzaki; 274.934, Kar 287, Pllatania

Ostrya carpinifolia

269.737, Eto 908, W Floriada; 273.695, Art 233, SO Athamani; 274.839, Kar 284, SW Mouzaki

Osyris alba

265.629, The 419, S Igoumenitsa; 266.528, Pre 190, NO Kanallaki; 267.474, Pre 223, Nikopolis; 267.755, Pre 236, W Louros; 268.378, Pre 259, Vrysoula; 269.972, Art 261, N Komboti; 270.339, Eto 926, O Anixiatiko; 270.570, Art 195, NW Diasello; 271.979, Lef 120, W Pigadisani; 272.942, Lef 151, S Hortata

Oxalis articulata

266.237, Pre 179, NW Anthousa; 268.900, Pre 278, SO Nikolitsa

Oxalis corniculata

269.392, Eto 897, NW Menidi; 272.019, Lef 122, S Lefkas

Oxalis pes-caprae

266.670, Pre 193, W Loutsia; 267.576, Pre 229, NO Preveza; 267.944, Pre 243, SW Preveza

Paliurus spina-christi

268.187, Pre 250, NNW Louros; 268.757, Pre 272, S Thesprotiko; 269.140, Pre 285, NW Arta; 269.410, Eto 898, N Menidi; 270.338, Eto 926, O Anixiatiko; 270.780, Art 205, SO Arta; 270.991, Eto 931, N Amfilochia; 271.686, Eto 942, SW Peratia; 272.024, Lef 122, S Lefkas; 274.683, Kar 278, SW Mouzaki

Pallenis spinosa

obs., Pre 275, N Thesprotiko; obs., Pre 196, SO Vrachos; 265.641, The 419, S Igoumenitsa; 265.782, The 424, Syvota; 265.969, Pre 169, O Parga; 266.150, Pre 176, NW Parga; 266.437, Pre 187, NW Kanallaki; 266.530, Pre 190, NO Kanallaki; 267.996, Eto 945, S Preveza; 268.117, Eto 950, WSW Vonitsa; 268.140, Pre 250, NNW Louros; 268.669, Pre 271, S Thesprotiko; 269.338, Art 193, NW Koronisia; 270.061, Art 265, Fotino; 270.176, Eto 922, S Menidi; 270.372, Eto 928, O Loutro; 270.525, Art 194, Petas; 270.689, Art 202, SO Klidi; 270.933, Art 211, Peranthi; 270.982, Eto 931, N Amfilochia; 271.115, Eto 936, SO Sparto; 271.258, Lef 099, W Lefkas; 271.442, Lef 106, SSW Ag. Nikitas; 271.569, Lef 110, Lefkas; 271.741, Lef 114, S Lefkas; 272.580, Lef 142, N Hortata; 272.693, Lef 145, O Komilio; 272.859, Lef 150, S Hortata; 273.051, Lef 156, SO Ag. Petro; 273.956, Art 243, SW Vourgareli; 274.265, Art 254, SW Tetrakomo; 274.614, Kar 276, SW Mouzaki; 274.680, Kar 278, SW Mouzaki; 275.247, Tri 450, W Kalambaka

Papaver apulum

266.857, Pre 202, SO Kanallaki; 266.908, Pre 204, SO Skepasti; 267.276, Pre 217, N Nea Sinopi; 267.429, Pre 221, N Preveza; 267.636, Pre 231, SW Kassopi; 267.920, Pre 242, N Mytikas; 268.235, Pre 252, NNW Louros; 268.571, Pre 264, S Thesprotiko; 268.736, Pre 271, S Thesprotiko; 268.925, Pre 279, S Assos; 268.968, Pre 281, Assos; 269.728, Eto 908, W Floriada; 270.629, Art 198, WNW Diasello; 270.707, Art 203, SO Arta; 270.880, Art 209, Kommeno; 271.299, Lef 100, W Lefkas; 271.432, Lef 105, SSW Ag. Nikitas; 271.633, Eto 940, Lefkas; 271.709, Eto 944, Plagia; 271.860, Lef 117, SSW Lefkas; 271.936, Lef 118, Lazarata; 272.095, Lef 125, S Lygia; 272.362, Lef 134, SO Exanthia; 272.592, Lef 143, Hortata; 272.667, Lef 145, O Komilio; 272.890, Lef 150, S Hortata; 274.882, Kar 286, N Platania

Papaver hybridum

267.138, Pre 211, NW Preveza; 267.839, Pre 240, SW Louros; 268.256, Pre 254, SSO Vrysoula; 268.652, Pre 269, S Petra; 270.739, Art 204, SO Arta; 271.605, Lef 112, Lefkas; 272.306, Lef 131, W Drymonas; 272.899, Lef 150, S Hortata

Papaver lecoqii

275.031, Kar 290, SW Platania; 275.152, Kar 295, NO Argithea

Papaver rhoeas

obs., Pre 275, N Thesprotiko; obs., Eto 947, SSO Preveza; obs., Pre 243, SW Preveza; 265.546, The 419, S Igoumenitsa; 266.262, Pre 181, W Agia; 266.388, Pre 185, NO Loutsas; 267.108, Pre 210, NW Preveza; 267.182, Pre 213, SO Kastrosikia; 267.261, Pre 217, N Nea Sinopi; 267.428, Pre 221, N Preveza; 267.906, Pre 242, N Mytikas; 268.451, Pre 260, O Louros; 268.724, Pre 271, S Thesprotiko; 269.216, Art 188, SW Arta; 269.492, Eto 899, Komboti; 270.051, Art 264, Fotino; 270.229, Eto 923, S Menidi; 270.467, Art 194, Petas; 270.748, Art 204, SO Arta; 270.855, Art 208, NW Alykes; 270.891, Art 210, Peranthi; 270.994, Eto 932, Amfilochia; 271.052, Eto 934, NO Amfilochia; 271.414, Lef 104, Paralia Kathisma; 271.493, Lef 108, Lefkas; 271.532, Lef 109, Lefkas; 271.799, Lef 115, S Lefkas; 272.173, Lef 126, W Perigiali; 272.445, Lef 135, W Karya; 272.601, Lef 143, Hortata; 272.739, Lef 146, NO Komilio; 272.986, Lef 152, S Hortata; 273.243, Art 216, SW Ano Kalendini; 274.100, Art 249, SW Vourgareli; 274.340, Art 258, N Ano Kalandini; 274.454, Tri 447, Pyli; 274.582, Kar 275, S Mouzaki; 275.052, Kar 291, SW Platania

Papaver somniferum

270.512, Art 194, Petas; 272.338, Lef 133, SW Drymonas

Parapholis filiformis

269.178, Pre 286, W arta; 273.103, Lef 158, Vasiliki

Parapholis incurva

265.856, Pre 164, Ammoudia; 266.730, Pre 195, S Vrachos; 270.788, Art 206, Alykes; 271.418, Lef 104, Paralia Kathisma; 272.078, Lef 124, S Lefkas

Parietaria judaica

265.859, Pre 164, Ammoudia; 266.007, Pre 171, O Parga; 266.153, Pre 176, NW Parga; 266.253, Pre 180, Anthousa; 267.422, Pre 221, N Preveza; 267.708, Pre 234, Zalongo; 269.367, Eto 896, Menidi; 269.469, Eto 899, Komboti; 269.710, Eto 907, W Floriada; 270.063, Art 265, Fotino; 270.517, Art 194, Petas; 270.735, Art 204, SO Arta; 270.743, Art 204, SO Arta; 270.861, Art 208, NW Alykes; 271.037, Eto 933, NO Amfilochia; 271.045, Eto 934, NO Amfilochia; 271.714, Eto 944, Plagia; 271.972, Lef 119, SW Pigadisani; 272.318, Lef 132, SW Drymonas; 272.830, Lef 150, S Hortata; 273.900, Art 241, Vourgareli; 274.463, Tri 447, Pyli

Parietaria lusitanica

265.752, The 423, Syvota; 266.214, Pre 178, NW Anthousa; 267.679, Pre 232, Kassopi; 268.773, Pre 273, Thesprotiko; 268.896, Pre 277, Platania; 270.060, Art 265, Fotino; 271.143, Eto 937, Loutraki; 271.389, Lef 103, NO Ag. Nikitas; 271.974, Lef 119, SW Pigadisani; 272.027, Lef 122, S Lefkas; 272.159, Lef 126, W Perigiali; 272.796, Lef 149, S Athani

Persicaria maculosa

Petrorhagia dubia

obs., Pre 275, N Thesprotiko; obs., Pre 256, Vrysoula; obs., Eto 945, S Preveza; obs., Pre 162, Ammoudia; obs., The 423, Syvota; 265.585, The 419, S Igoumenitsa; 265.918, Pre 166, N Ammoudia; 266.179, Pre 178, NW Anthousa; 266.289, Pre 182, W Agia; 266.502, Pre 189, NO Kanallaki; 266.690, Pre 194, SO Loutsa; 266.785, Pre 198, N Riza; 266.946, Pre 204, SO Skepasti; 267.027, Pre 207, N Myrsini; 267.142, Pre 211, NW Preveza; 267.175, Pre 213, SO Kastrosikia; 267.227, Pre 215, Archangelo; 267.432, Pre 221, N Preveza; 267.916, Pre 242, N Mytikas; 268.055, Eto 947, SSO Preveza; 268.088, Eto 949, WSW Vonitsa; 268.163, Pre 250, NNW Louros; 268.577, Pre 265, S Thesprotiko; 268.787, Pre 274, N Thesprotiko; 268.944, Pre 279, S Assos; 268.971, Pre 281, Assos; 269.307, Art 192, NW Koronisia; 269.629, Eto 904, W Floriada; 269.803, Eto 910, O Floriada; 269.856, Eto 912, NW Patriopoulo; 270.290, Eto 925, W Anixiatiko; 270.602, Art 196, NW Diasello; 270.853, Art 208, NW Alykes; 271.197, Eto 939, NW Drymos; 271.319, Lef 100, W Lefkas; 271.392, Lef 103, NO Ag. Nikitas; 271.811, Lef 115, S Lefkas; 271.970, Lef 119, SW Pigadisani; 272.533, Lef 140, NO Hortata; 272.610, Lef 144, S Hortata; 272.847, Lef 150, S Hortata; 273.085, Lef 156, SO Ag. Petro; 273.136, Art 213, NO Arta; 273.221, Art 215, SW Ano Kalendini; 273.318, Art 219, NO Arta; 273.515, Art 227, N Anemorrachi; 273.519, Art 228, N Anemorrachi; 273.881, Art 240, W Mesounda; 273.955, Art 243, SW Vourgareli; 274.113, Art 249, SW Vourgareli; 274.313, Art 255, SW Tetrakomo; 274.388, Art 258, N Ano Kalandini; 274.412, Art 259, N Ano Kalandini; 274.670, Kar 278, SW Mouzaki; 274.827, Kar 283, SW Mouzaki; 274.962, Kar 288, SW Platania

Petrorhagia obcordata

271.010, Eto 932, Amfilochia; 272.079, Lef 124, S Lefkas; 272.388, Lef 134, SO Exanthia

Petrorhagia prolifera

271.094, Eto 936, SO Sparto; 272.093, Lef 125, S Lygia; 272.205, Lef 127, W Nidri; 274.487, Tri 448, Pyli; 274.562, Kar 274, N Mouzaki; 274.802, Kar 281, SW Mouzaki; 275.424, Eto 934, NO Amfilochia

Petrorhagia saxifraga

272.761, Lef 147, Komilio; 272.820, Lef 149, S Athani

Phagnalon rupestre subsp. graecum

265.728, The 423, Syvota; 265.900, Pre 166, N Ammoudia; 266.297, Pre 182, W Agia; 266.636, Pre 192, SO Loutsa; 267.530, Pre 225, SW Nikopolis; 271.031, Eto 933, NO Amfilochia; 271.396, Lef 103, NO Ag. Nikitas; 272.411, Lef 134, SO Exanthia

Phagnalon saxatile

271.439, Lef 106, SSW Ag. Nikitas; 272.816, Lef 149, S Athani

Phalaris coerulescens

267.038, Pre 208, O Myrsini; 267.635, Pre 231, SW Kassopi; 267.797, Pre 238, Oropos; 270.311, Eto 926, O Anixiatiko; 270.756, Art 205, SO Arta; 271.674, Eto 941, SW

Peratia; 272.563, Lef 142, N Hortata; 272.613, Lef 144, S Hortata; 273.018, Lef 154, SO Nikolis

Phalaris minor

266.645, Pre 192, SO Loutsa; 266.700, Pre 194, SO Loutsa; 267.094, Pre 210, NW Preveza; 267.299, Pre 217, N Nea Sinopi; 267.453, Pre 222, Nikopolis; 267.492, Pre 223, Nikopolis; 267.918, Pre 242, N Mytikas; 267.934, Pre 243, SW Preveza; 268.521, Pre 262, S Thesprotiko; 269.158, Pre 286, W arta; 269.344, Eto 896, Menidi; 269.497, Eto 900, Komboti; 269.529, Eto 901, SO Komboti; 271.453, Lef 107, S Ag. Nikitas; 271.470, Lef 108, Lefkas; 272.071, Lef 123, S Lefkas; 272.164, Lef 126, W Perigiali

Phalaris paradoxa

268.461, Pre 260, O Louros; 268.754, Pre 272, S Thesprotiko; 269.542, Eto 901, SO Komboti; 270.860, Art 208, NW Alykes; 271.704, Eto 943, N Plagia

Phedimus stellatus

265.891, Pre 166, N Ammoudia; 266.350, Pre 184, OSO Ammoudia; 266.708, Pre 194, SO Loutsa; 267.064, Pre 209, SO Myrsini; 267.621, Pre 231, SW Kassopi; 268.115, Eto 950, WSW Vonitsa; 268.174, Pre 250, NNW Louros; 268.303, Pre 255, SSO Vrysoula; 268.511, Pre 262, S Thesprotiko; 268.794, Pre 274, N Thesprotiko; 269.149, Pre 285, NW Artas; 269.342, Art 193, NW Koronisia; 270.343, Eto 926, O Anixiatiko; 271.105, Eto 936, SO Sparto; 271.933, Lef 118, Lazarata; 271.948, Lef 118, Lazarata; 272.208, Lef 127, W Nidri; 272.818, Lef 149, S Athani; 275.420, Art 210, Peranthi

Phillyrea latifolia

269.588, Eto 903, O Komboti

Phleum alpinum

275.118, Kar 293, O Argitheia

Phleum echinatum

268.935, Pre 279, S Assos; 272.520, Lef 140, NO Hortata; 275.444, Lef 140, NO Hortata

Phleum exaratum subsp. exaratum

267.111, Pre 210, NW Preveza

Phleum pratense subsp. pratense

274.193, Art 252, SW Tetrakomo; 274.220, Art 252, SW Tetrakomo

Phleum subulatum

267.335, Pre 219, Kanalli; 274.576, Kar 275, S Mouzaki

Phlomis fruticosa

obs., Eto 900, Komboti; obs., Art 193, NW Koronisia; obs., Pre 285, NW Artas; obs., Pre 281, Assos; obs., Pre 275, N Thesprotiko; obs., Pre 256, Vrysoula; obs., Pre 254, SSO Vrysoula; obs., Pre 250, NNW Louros; obs., Eto 950, WSW Vonitsa; obs., Pre 237, W Louros; obs., Pre 231, SW Kassopi; obs., Pre 216, SW Zalongo; obs., Pre 204, SO

Skepasti; obs., Pre 202, SO Kanallaki; obs., Pre 183, ONO Ammoudia; obs., Pre 180, Anthousa; obs., Pre 167, N Ammoudia; obs., The 423, Syvota; 265.985, Pre 169, O Parga; 266.175, Pre 177, Anthousa; 274.838, Kar 284, SW Mouzaki

Phyla canescens

266.661, Pre 193, W Loutsa

Physospermum cornubiense

271.107, Eto 936, SO Sparto

Picris hieracioides

269.319, Art 193, NW Koronisia; 271.053, Eto 934, NO Amfilochia; 274.023, Art 246, SW Vourgareli

Picris pauciflora

271.221, Lef 099, W Lefkas; 272.396, Lef 134, SO Exanthia; 274.285, Art 255, SW Tetrakomo; 274.422, Art 259, N Ano Kalandini; 274.568, Kar 275, S Mouzaki; 274.772, Kar 280, SW Mouzaki; 274.831, Kar 284, SW Mouzaki; 274.986, Kar 288, SW Platania; 275.013, Kar 289, SW Platania; 275.282, Tri 451, SO Orthovouni

Picris rhagadioloides

268.587, Pre 266, SO Stefani; 268.677, Pre 271, S Thesprotiko; 271.019, Eto 932, Amfilochia; 271.096, Eto 936, SO Sparto; 271.616, Eto 940, Lefkas; 271.756, Lef 114, S Lefkas; 272.069, Lef 123, S Lefkas; 272.150, Lef 126, W Perigiali; 272.202, Lef 127, W Nidri; 272.248, Lef 128, WNW Nidri; 272.574, Lef 142, N Hortata; 272.936, Lef 151, S Hortata

Pilosella

269.025, Pre 281, Assos; 269.717, Eto 908, W Floriada; 270.027, Art 263, W Fotino; 270.028, Art 263, W Fotino; 270.663, Art 200, NW Klidi; 270.680, Art 201, NW Klidi; 272.311, Lef 131, W Drymonas; 272.764, Lef 147, Komilio; 273.010, Lef 153, S Manasi; 273.033, Lef 155, SO Nikolis; 273.035, Lef 155, SO Nikolis; 273.121, Art 213, NO Arta; 273.261, Art 218, SW Ano Kalendini; 273.289, Art 218, SW Ano Kalendini; 273.297, Art 219, NO Arta; 273.477, Art 226, W Kypseli; 273.532, Art 228, N Anemorrachi; 273.672, Art 231, S Athamani; 273.795, Art 237, W Mesounda; 273.892, Art 240, W Mesounda; 273.928, Art 243, SW Vourgareli; 274.017, Art 245, SW Vourgareli; 274.093, Art 248, SW Vourgareli; 274.167, Art 251, SW Vourgareli; 274.207, Art 252, SW Tetrakomo; 274.247, Art 253, SW Tetrakomo; 274.280, Art 255, SW Tetrakomo; 274.710, Kar 279, SW Mouzaki; 274.999, Kar 289, SW Platania; 275.003, Kar 289, SW Platania; 275.089, Kar 292, O Argithea; 275.177, Kar 296, NO Argithea; 275.193, Kar 297, NO Argithea; 275.194, Kar 297, NO Argithea; 275.227, Kar 298, NO Argithea; 275.264, Tri 450, W Kalambaka

Pimpinella saxifraga

265.944, Pre 168, N Ammoudia

Pinus halepensis

266.641, Pre 192, SO Loutsa; 275.472, Lef 103, NO Ag. Nikitas

Piptatherum coerulescens

266.174, Pre 177, Anthousa; 266.307, Pre 183, ONO Ammoudia; 266.604, Pre 191, NW Loutsa; 267.049, Pre 208, O Myrsini; 268.553, Pre 263, S Thesprotiko; 269.981, Art 261, N Komboti; 275.464, Pre 177, Anthousa

Piptatherum holciforme

266.887, Pre 204, SO Skepasti

Piptatherum miliaceum

265.778, The 424, Syvota; 266.064, Pre 174, O Parga; 266.343, Pre 184, OSO Ammoudia; 266.487, Pre 189, NO Kanallaki; 267.345, Pre 219, Kanalli; 267.804, Pre 239, SW Louros; 268.210, Pre 251, NNW Louros; 269.528, Eto 900, Komboti; 269.879, Art 260, N Komboti; 270.177, Eto 922, S Menidi; 270.236, Eto 923, S Menidi; 271.032, Eto 933, NO Amfilochia; 271.098, Eto 936, SO Sparto; 271.247, Lef 99, N Lefkas; 271.248; 271.397, Lef 103, NO Ag. Nikitas; 271.654, Eto 941, SW Peratia; 271.800, Lef 115, S Lefkas; 271.845, Lef 116, SSW Lefkas; 272.144, Lef 125, S Lygia; 272.197, Lef 127, W Nidri; 272.398, Lef 134, SO Exanthia; 272.578, Lef 142, N Hortata; 272.994, Lef 153, S Manasi; 274.253, Art 253, SW Tetrakomo; 274.585, Kar 275, S Mouzaki

Pistacia lentiscus

266.672, Pre 193, W Loutsa

Pistacia terebinthus

270.089, Art 267, O Fotino; 272.349, Lef 133, SW Drymonas; 272.748, Lef 147, Komilio

Pisum sativum

265.758, The 424, Syvota

Pisum sativum subsp. sativum var. arvense

272.397, Lef 134, SO Exanthia

Pittosporum tobira

269.353, Eto 896, Menidi

Plantago afra

obs., Eto 904, W Floriada; obs., Pre 275, N Thesprotiko; obs., Pre 267, SO Stefani; obs., Pre 258, S Vrysoula; obs., Pre 254, SSO Vrysoula; obs., Eto 950, WSW Vonitsa; obs., Pre 243, SW Preveza; obs., Pre 231, SW Kassopi; obs., Pre 224, NO Nikopolis; obs., Pre 223, Nikopolis; obs., Pre 216, SW Zalongo; obs., Pre 191, NW Loutsa; obs., Pre 178, NW Anthousa; obs., Pre 169, O Parga; obs., Pre 167, N Ammoudia; obs., The 424, Syvota; 265.610, The 419, S Igoumenitsa; 265.735, The 423, Syvota; 265.898, Pre 166, N Ammoudia; 266.132, Pre 176, NW Parga; 266.374, Pre 185, NO Loutsa; 266.474, Pre 188, NO Kanallaki; 266.585, Pre 191, NW Loutsa; 267.076, Pre 210, NW Preveza; 267.275, Pre 217, N Nea Sinopi; 267.426, Pre 221, N Preveza; 267.854, Pre 241, W Louros; 268.172, Pre 250, NNW Louros; 268.477, Pre 261, ONO Louros; 268.690, Pre 271, S Thesprotiko; 268.870, Pre 277, Platania; 269.133, Pre 285, NW

Arta; 269.208, Art 188, SW Arta; 269.439, Eto 899, Komboti; 269.775, Eto 909, Floriada; 269.889, Art 260, N Komboti; 270.376, Eto 928, O Loutro; 270.485, Art 194, Petas; 270.790, Art 206, Alykes; 270.935, Art 211, Peranthi; 270.971, Eto 931, N Amfilochia; 271.048, Eto 934, NO Amfilochia; 271.245, Lef 099, W Lefkas; 271.518, Lef 109, Lefkas; 271.661, Eto 941, SW Peratia; 271.745, Lef 114, S Lefkas; 272.550, Lef 142, N Hortata; 272.843, Lef 150, S Hortata; 273.157, Art 213, NO Arta; 273.454, Art 225, O Kypseli; 274.106, Art 249, SW Vourgareli

Plantago bellardii

265.808, Pre 162, Ammoudia; 267.133, Pre 211, NW Preveza; 269.606, Eto 904, W Floriada; 269.945, Art 260, N Komboti; 270.484, Art 194, Petas; 271.557, Lef 110, Lefkas; 272.264, Lef 129, NNW Nidri; 272.618, Lef 144, S Hortata; 273.063, Lef 156, SO Ag. Petro; 273.166, Art 213, NO Arta; 273.562, Art 228, N Anemorrachi; 273.632, Art 230, N Anemorrachi

Plantago coronopus

obs., Pre 257, S Vrysoula; obs., Eto 948, SSO Preveza; obs., Eto 946, S Preveza; obs., Pre 237, W Louros; obs., Pre 223, Nikopolis; obs., Pre 167, N Ammoudia; obs., Pre 164, Ammoudia; obs., The 424, Syvota; 265.650, The 420, Plataria; 267.308, Pre 218, O Nea Sinopi; 267.369, Pre 220, N Preveza; 267.564, Pre 228, NO Preveza; 267.945, Pre 243, SW Preveza; 268.549, Pre 263, S Thesprotiko; 269.948, Art 260, N Komboti; 270.197, Eto 922, S Menidi; 270.623, Art 197, W Diasello; 270.763, Art 205, SO Arta; 270.836, Art 208, NW Alykes; 270.987, Eto 931, N Amfilochia; 271.345, Lef 101, SW Tsoukalades; 271.522, Lef 109, Lefkas; 271.869, Lef 117, SSW Lefkas; 272.077, Lef 124, S Lefkas; 273.332, Art 219, NO Arta; 274.084, Art 248, SW Vourgareli; 274.381, Art 258, N Ano Kalandini; 274.553, Kar 274, N Mouzaki; 274.647, Kar 278, SW Mouzaki

Plantago lagopus

obs., Eto 904, W Floriada; obs., Pre 275, N Thesprotiko; obs., Pre 260, O Louros; obs., Eto 948, SSO Preveza; obs., Eto 945, S Preveza; obs., Pre 243, SW Preveza; obs., Pre 223, Nikopolis; obs., Pre 191, NW Loutsa; obs., Pre 183, ONO Ammoudia; obs., Pre 167, N Ammoudia; obs., Pre 162, Ammoudia; obs., The 423, Syvota; 265.579, The 419, S Igoumenitsa; 266.366, Pre 185, NO Loutsa; 266.616, Pre 191, NW Loutsa; 267.090, Pre 210, NW Preveza; 267.869, Pre 242, N Mytikas; 268.425, Pre 260, O Louros; 269.201, Art 187, W Arta; 269.380, Eto 896, Menidi; 269.460, Eto 899, Komboti; 270.190, Eto 922, S Menidi; 270.391, Eto 930, O Loutro; 270.458, Art 194, Petas; 270.936, Art 211, Peranthi; 270.970, Eto 931, N Amfilochia; 271.260, Lef 099, W Lefkas; 271.417, Lef 104, Paralia Kathisma; 271.512, Lef 108, Lefkas; 271.786, Lef 114, S Lefkas; 272.132, Lef 125, S Lygia; 274.648, Kar 278, SW Mouzaki

Plantago lanceolata

obs., Eto 904, W Floriada; obs., Pre 275, N Thesprotiko; obs., Pre 260, O Louros; obs., Eto 945, S Preveza; obs., Pre 237, W Louros; obs., Pre 231, SW Kassopi; obs., Pre 223, Nikopolis; obs., Pre 191, NW Loutsa; obs., Pre 163, Ammoudia; 265.762, The 424, Syvota; 266.125, Pre 175, Parga; 266.435, Pre 187, NW Kanallaki; 266.635, Pre 192, SO Loutsa; 266.930, Pre 204, SO Skepasti; 267.214, Pre 214, SO Kastrosikia; 267.731, Pre 235, WSW Louros; 268.209, Pre 251, NNW Louros; 268.377, Pre 259, Vrysoula; 268.602, Pre 267, SO Stefani; 268.784, Pre 273, Thesprotiko; 268.873, Pre

277, Platania; 269.073, Pre 282, N Assos; 270.034, Art 263, W Fotino; 271.722, Eto 944, Plagia; 272.030, Lef 122, S Lefkas; 272.459, Lef 136, SW Karya; 272.622, Lef 144, S Hortata; 273.180, Art 213, NO Arta; 273.316, Art 219, NO Arta; 273.518, Art 228, N Anemorrachi; 273.630, Art 230, N Anemorrachi; 273.730, Art 234, SO Athamani; 273.841, Art 238, W Mesounda; 273.920, Art 242, SW Vourgareli; 274.233, Art 252, SW Tetrakomo; 274.443, Art 259, N Ano Kalandini; 274.641, Kar 277, SW Mouzaki; 274.667, Kar 278, SW Mouzaki; 274.770, Kar 280, SW Mouzaki; 274.889, Kar 286, N Platania; 275.084, Kar 292, O Argitheia

Plantago major* subsp. *major

274.468, Tri 447, Pyli

Plantago serraria

267.174, Pre 213, SO Kastrosikia; 272.129, Lef 125, S Lygia; 273.049, Lef 156, SO Ag. Petro

Plantago weldenii

266.638, Pre 192, SO Loutsa; 266.733, Pre 195, S Vrachos; 266.899, Pre 204, SO Skepasti; 267.143, Pre 211, NW Preveza; 267.633, Pre 231, SW Kassopi; 268.184, Pre 250, NNW Louros; 268.684, Pre 271, S Thesprotiko; 268.949, Pre 279, S Assos; 269.204, Art 188, SW Arta; 269.337, Art 193, NW Koronisia; 269.740, Eto 908, W Floriada; 270.799, Art 206, Alykes; 271.420, Lef 104, Paralia Kathisma; 272.582, Lef 142, N Hortata; 272.941, Lef 151, S Hortata; 273.213, Art 214, NO Arta; 273.631, Art 230, N Anemorrachi

Platanthera chlorantha

273.886, Art 240, W Mesounda

Platanus orientalis

obs., Eto 901, SO Komboti; obs., Pre 283, N Assos; obs., Pre 281, Assos; 266.417, Pre 186, Kastri; 266.784, Pre 198, N Riza; 267.594, Pre 231, SW Kassopi; 268.345, Pre 257, S Vrysoula; 269.649, Eto 905, W Floriada; 273.419, Art 223, W Vourgareli; 273.874, Art 239, W Mesounda; 274.837, Kar 284, SW Mouzaki

Plocama calabrica

obs., Pre 181, W Agia; 271.339, Lef 101, SW Tsoukalades; 272.571, Lef 142, N Hortata; 272.826, Lef 149, S Athani

Poa angustifolia

268.614, Pre 267, SO Stefani; 273.358, Art 220, NO Arta; 273.756, Art 236, W Mesounda; 273.760, Art 236, W Mesounda; 273.831, Art 238, W Mesounda; 275.073, Kar 292, O Argitheia

Poa annua

obs., Pre 256, Vrysoula; obs., Pre 243, SW Preveza; 265.699, The 421, Platania; 266.009, Pre 171, O Parga; 266.279, Pre 181, W Agia; 266.364, Pre 184, OSO Ammoudia; 266.470, Pre 188, NO Kanallaki; 266.783, Pre 198, N Riza; 266.859, Pre 202, SO Kanallaki; 266.907, Pre 204, SO Skepasti; 267.556, Pre 227, NO Preveza;

268.218, Pre 251, NNW Louros; 268.835, Pre 276, N Thesprotiko; 269.359, Eto 896, Menidi; 269.403, Eto 898, N Menidi; 269.435, Eto 899, Komboti; 270.321, Eto 926, O Anixiatiko; 270.817, Art 207, NW Alykes; 270.980, Eto 931, N Amfilochia; 271.141, Eto 937, Loutraki; 273.219, Art 215, SW Ano Kalendini; 273.713, Art 233, SO Athamani; 273.983, Art 244, SW Vourgareli; 274.510, Tri 448, Pyli; 274.819, Kar 282, SW Mouzaki; 275.150, Kar 295, NO Argithea

Poa bulbosa

272.413, Lef 135, W Karya; 272.555, Lef 142, N Hortata; 273.665, Art 231, S Athamani; 273.789, Art 237, W Mesounda; 275.146, Kar 294, O Argithea; 275.198, Kar 297, NO Argithea; 275.202, Kar 297, NO Argithea

Poa cephalonica

266.815, Pre 200, Ammoudia; 273.447, Art 225, O Kypseli

Poa compressa

267.780, Pre 237, W Louros

Poa infirma

265.949, Pre 168, N Ammoudia; 266.058, Pre 174, O Parga; 266.383, Pre 185, NO Loutsa; 267.309, Pre 218, O Nea Sinopi; 267.366, Pre 220, N Preveza; 267.807, Pre 239, SW Louros; 267.921, Pre 242, N Mytikas; 268.123, Eto 950, WSW Vonitsa; 268.170, Pre 250, NNW Louros; 268.570, Pre 264, S Thesprotiko; 268.578, Pre 265, S Thesprotiko; 268.753, Pre 272, S Thesprotiko; 269.544, Eto 901, SO Komboti; 270.161, Art 268, O Fotino; 271.138, Eto 937, Loutraki; 271.817, Lef 115, S Lefkas; 272.026, Lef 122, S Lefkas; 272.273, Lef 130, SO Karya; 272.516, Lef 139, NO Hortata; 273.107, Lef 158, Vasiliki; 273.608, Art 229, N Anemorrachi; 273.985, Art 244, SW Vourgareli; 274.382, Art 258, N Ano Kalandini; 274.759, Kar 279, SW Mouzaki; 275.126, Kar 294, O Argithea

Poa palustris

275.479, Tri 447, Pyli

Poa pratensis

267.271, Pre 217, N Nea Sinopi; 273.688, Art 232, SO Athamani; 273.720, Art 234, SO Athamani; 273.815, Art 237, W Mesounda; 275.050, Kar 291, SW Platania

Poa timoleontis

266.878, Pre 203, SO Kanallaki; 267.654, Pre 232, Kassopi; 268.955, Pre 280, S Assos; 268.958, Pre 280, S Assos; 269.044, Pre 282, N Assos; 269.647, Eto 905, W Floriada; 269.722, Eto 908, W Floriada; 269.802, Eto 910, O Floriada; 269.938, Art 260, N Komboti; 270.647, Art 198, WNW Diasello; 272.006, Lef 121, W Pigadisani; 275.090, Kar 292, O Argithea

Poa trivialis subsp. sylvicola

265.667, The 420, Platania; 266.074, Pre 174, O Parga; 266.122, Pre 175, Parga; 266.381, Pre 185, NO Loutsa; 266.789, Pre 198, N Riza; 267.018, Pre 207, N Myrsini; 267.406, Pre 220, N Preveza; 267.476, Pre 223, Nikopolis; 267.559, Pre 227, NO

Preveza; 267.749, Pre 235, WSW louros; 267.831, Pre 240, SW Louros; 268.002, Eto 945, S Preveza; 268.197, Pre 251, NNW Louros; 268.222, Pre 252, NNW Louros; 268.281, Pre 254, SSO Vrysoula; 268.427, Pre 260, O Louros; 268.514, Pre 262, S Thesprotiko; 268.518, Pre 262, S Thesprotiko; 268.632, Pre 268, Petra; 268.746, Pre 272, S Thesprotiko; 268.945, Pre 279, S Assos; 269.192, Art 187, W Arta; 269.222, Art 189, N Koronisia; 269.485, Eto 899, Komboti; 269.691, Eto 907, W Floriada; 269.786, Eto 910, O Floriada; 270.261, Eto 924, Anixiatiko; 270.363, Eto 927, Loutro; 270.704, Art 203, SO Arta; 270.711, Art 203, SO Arta; 270.721, Art 204, SO Arta; 270.943, Art 212, SW Peranthi; 270.975, Eto 931, N Amfilochia; 271.851, Lef 117, SSW Lefkas; 272.189, Lef 127, W Nidri; 272.290, Lef 130, SO Karya; 272.672, Lef 145, O Komilio; 273.004, Lef 153, S Manasi; 273.152, Art 213, NO Arta; 273.485, Art 226, W Kypseli; 273.945, Art 243, SW Vourgareli; 274.141, Art 251, SW Vourgareli; 274.359, Art 258, N Ano Kalandini; 274.597, Kar 276, SW Mouzaki; 274.743, Kar 279, SW Mouzaki; 274.904, Kar 287, Platania; 274.931, Kar 287, Platania; 275.347, Ioa 1053, W Votonosi; 275.477, Eto 901, SO Komboti

Poa trivialis subsp. trivialis

265.825, Pre 162, Ammoudia; 266.508, Pre 189, NO Kanallaki; 267.095, Pre 210, NW Preveza; 267.163, Pre 212, SO Kastrosikia; 267.359, Pre 220, N Preveza; 267.495, Pre 223, Nikopolis; 267.640, Pre 231, SW Kassopi; 267.718, Pre 235, WSW louros; 267.933, Pre 243, SW Preveza; 267.974, Eto 945, S Preveza; 268.050, Eto 947, SSO Preveza; 268.323, Pre 256, Vrysoula; 268.732, Pre 271, S Thesprotiko; 268.821, Pre 275, N Thesprotiko; 268.865, Pre 277, Platania; 269.135, Pre 285, NW Arta; 269.176, Pre 286, W arta; 269.370, Eto 896, Menidi; 269.532, Eto 901, SO Komboti; 269.712, Eto 908, W Floriada; 269.854, Eto 912, NW Patriopoulo; 270.143, Art 268, O Fotino; 270.218, Eto 922, S Menidi; 270.844, Art 208, NW Alykes; 271.171, Eto 938, SO Drymos; 271.480, Lef 108, Lefkas; 271.885, Lef 118, Lazarata; 272.039, Lef 122, S Lefkas; 272.295, Lef 131, W Drymonas; 272.612, Lef 144, S Hortata; 272.792, Lef 149, S Athani; 273.275, Art 218, SW Ano Kalendini; 273.378, Art 221, W Vourgareli; 274.095, Art 248, SW Vourgareli; 274.195, Art 252, SW Tetrakomo; 274.308, Art 255, SW Tetrakomo; 274.797, Kar 281, SW Mouzaki; 274.918, Kar 287, Platania; 275.095, Kar 293, O Argitheia

Poaceae

268.612, Pre 267, SO Stefani

Podospermum canum

270.054, Art 265, Fotino; 270.547, Art 195, NW Diasello; 272.447, Lef 135, W Karya; 272.495, Lef 138, W Enklouvi; 273.159, Art 213, NO Arta; 273.246, Art 216, SW Ano Kalendini; 274.288, Art 255, SW Tetrakomo; 275.300, Tri 452, NW Orthovouni

Polycarpon tetraphyllum

265.577, The 419, S Igoumenitsa; 267.786, Pre 237, W Louros; 268.513, Pre 262, S Thesprotiko; 268.706, Pre 271, S Thesprotiko; 269.361, Eto 896, Menidi; 269.404, Eto 898, N Menidi; 270.803, Art 207, NW Alykes; 270.937, Art 211, Peranthi; 271.104, Eto 936, SO Sparto; 272.207, Lef 127, W Nidri; 272.810, Lef 149, S Athani; 273.097, Lef 158, Vasiliki; 274.503, Tri 448, Pyli; 274.552, Kar 274, N Mouzaki

Polygala comosa

266.300, Pre 182, W Agia

Polygala monspeliaca

265.925, Pre 167, N Ammoudia; 266.680, Pre 194, SO Loutsa; 270.574, Art 195, NW Diasello; 272.224, Lef 128, WNW Nidri; 272.542, Lef 141, NO Hortata; 272.718, Lef 146, NO Komilio; 272.981, Lef 152, S Hortata; 273.137, Art 213, NO Arta; 273.931, Art 243, SW Vourgareli; 275.289, Tri 452, NW Orthovouni; 275.433, Art 195, NW Diasello

Polygala nicaeensis subsp. mediterranea

267.010, Pre 207, N Myrsini; 268.379, Pre 259, Vrysoula; 275.312, Tri 453, OSO Trigonas

Polygonum

270.160, Art 268, O Fotino

Polygonum arenarium

269.494, Eto 900, Komboti; 270.318, Eto 926, O Anixiatiko

Polygonum aviculare subsp. neglectum

267.932, Pre 243, SW Preveza; 269.546, Eto 901, SO Komboti; 270.703, Art 203, SO Arta; 272.176, Lef 126, W Perigiali; 274.501, Tri 448, Pyli

Polypodium vulgare

266.452, Pre 188, NO Kanallaki; 267.692, Pre 232, Kassopi

Polypogon maritimus

267.376, Pre 220, N Preveza; 268.096, Eto 949, WSW Vonitsa; 270.256, Eto 924, Anixiatiko; 270.835, Art 207, NW Alykes; 271.330, Lef 101, SW Tsoukalades; 271.642, Eto 940, Lefkas; 272.063, Lef 123, S Lefkas; 273.006, Lef 153, S Manasi; 273.360, Art 220, NO Arta

Polypogon monspeliensis

267.580, Pre 229, NO Preveza; 269.181, Pre 286, W arta; 269.343, Eto 896, Menidi; 270.762, Art 205, SO Arta; 270.841, Art 208, NW Alykes; 271.478, Lef 108, Lefkas; 271.546, Lef 110, Lefkas; 272.900, Lef 150, S Hortata; 273.094, Lef 158, Vasiliki; 275.389, Pre 256, Vrysoula

Polypogon viridis

273.445, Art 225, O Kypseli; 274.469, Tri 447, Pyli; 274.935, Kar 287, Pllatania; 275.354, loa 1053, W Votonosi

Populus alba

267.523, Pre 225, SW Nikopolis; 268.644, Pre 269, S Petra; 273.271, Art 218, SW Ano Kalendini; 274.021, Art 245, SW Vourgareli

Populus tremula

268.354, Pre 258, S Vrysoula

Potentilla laciniosa

270.026, Art 263, W Fotino; 270.643, Art 198, WNW Diasello; 273.156, Art 213, NO Arta; 273.559, Art 228, N Anemorrachi; 274.310, Art 255, SW Tetrakomo; 274.335, Art 257, NO Ano Kalandini; 274.625, Kar 277, SW Mouzaki; 274.631, Kar 277, SW Mouzaki; 274.792, Kar 280, SW Mouzaki; 274.957, Kar 288, SW Platania; 275.213, Kar 297, NO Argitheia; 275.261, Tri 450, W Kalambaka; 275.334, Tri 455, WNW Koridallios

Potentilla pedata

274.764, Kar 280, SW Mouzaki; 275.129, Kar 294, O Argitheia

Potentilla reptans

obs., Pre 202, SO Kanallaki; 265.873, Pre 165, N Ammoudia; 266.378, Pre 185, NO Loutsas; 267.032, Pre 207, N Myrsini; 270.258, Eto 924, Anixiatiko; 273.494, Art 227, N Anemorrachi; 274.880, Kar 286, N Platania; 275.410, Pre 219, Kanalli

Prunella laciniata

271.834, Lef 116, SSW Lefkas; 274.609, Kar 276, SW Mouzaki; 275.332, Tri 455, WNW Koridallios

Prunella vulgaris

266.834, Pre 201, SO Kanallaki; 269.749, Eto 908, W Floriada; 270.151, Art 268, O Fotino; 270.402, Eto 930, O Loutros; 271.172, Eto 938, SO Drymos; 273.089, Lef 157, N Vasiliki; 273.483, Art 226, W Kypseli; 273.586, Art 229, N Anemorrachi; 273.694, Art 232, SO Athamani; 273.948, Art 243, SW Vourgareli; 274.069, Art 247, SW Vourgareli; 274.214, Art 252, SW Tetrakomo; 274.391, Art 259, N Ano Kalandini; 274.523, Tri 449, O Pyli; 274.901, Kar 287, Platania

Prunella x intermedia

274.728, Kar 279, SW Mouzaki

Prunus

273.758, Art 236, W Mesounda

Psilurus incurvus

266.272, Pre 181, W Agia; 266.328, Pre 183, ONO Ammoudia; 268.181, Pre 250, NNW Louros; 268.960, Pre 280, S Assos; 269.270, Art 191, N Koronisia; 269.834, Eto 911, NW Patriopoulou; 269.950, Art 260, N Komboti; 270.344, Eto 926, O Anixiatiko; 271.035, Eto 933, NO Amfilochia; 272.316, Lef 131, W Drymonas; 272.789, Lef 148, S Dragano; 272.985, Lef 152, S Hortata; 273.087, Lef 156, SO Ag. Petro; 273.350, Art 219, NO Arta; 273.457, Art 225, O Kypseli; 273.624, Art 229, N Anemorrachi; 274.015, Art 245, SW Vourgareli; 274.258, Art 254, SW Tetrakomo; 274.428, Art 259, N Ano Kalandini; 274.489, Tri 448, Pyli

Pteridium aquilinum

obs., Pre 230, NO Preveza; 266.980, Pre 206, SO Skepasti; 267.985, Eto 945, S Preveza; 268.988, Pre 281, Assos; 271.887, Lef 118, Lazarata; 273.282, Art 218, SW

Ano Kalendini; 273.377, Art 221, W Vourgareli; 273.748, Art 235, SO Athamani; 275.000, Kar 289, SW Platania; 275.443, Eto 908, W Floriada

Ptilostemon gnaphaloides

271.239, Lef 99, N Lefkas

Puccinellia festuciformis subsp. festuciformis

271.548, Lef 110, Lefkas

Puccinellia festuciformis subsp. lagascana

270.785, Art 206, Alykes; 271.627, Eto 940, Lefkas; 271.643, Eto 940, Lefkas; 272.088, Lef 124, S Lefkas

Puccinellia maritima

269.278, Art 191, N Koronisia

Pulicaria odora

266.524, Pre 190, NO Kanallaki; 269.978, Art 261, N Komboti; 275.442, Lef 155, SO Nikolis

Punica granatum

266.551, Pre 190, NO Kanallaki

Pyracantha coccinea

266.705, Pre 194, SO Loutsa; 267.468, Pre 223, Nikopolis; 268.601, Pre 266, SO Stefani; 269.121, Pre 285, NW Arta; 274.003, Art 245, SW Vourgareli; 275.377, loa 1055, NO Analipsi

Quercus cerris

266.975, Pre 205, SO Skepasti; 267.012, Pre 207, N Myrsini; 267.593, Pre 231, SW Kassopi; 268.144, Pre 250, NNW Louros; 268.146, Pre 250, NNW Louros; 274.599, Kar 276, SW Mouzaki; 274.739, Kar 279, SW Mouzaki; 275.218, Kar 298, NO Argitheia

Quercus coccifera

obs., Pre 285, NW Arta; obs., Pre 281, Assos; obs., Pre 178, NW Anthousa; obs., The 419, S Igoumenitsa; 272.453, Lef 136, SW Karya

Quercus frainetto

269.724, Eto 908, W Floriada; 273.553, Art 228, N Anemorachi; 273.676, Art 231, S Athamani; 274.732, Kar 279, SW Mouzaki

Quercus ilex 270.651, Art 199, NW Klidi; 274.320, Art 256, SW Tetrakomo

Quercus ithaburensis subsp. macrolepis

265.733, The 423, Syvota; 266.943, Pre 204, SO Skepasti; 268.143, Pre 250, NNW Louros; 268.501, Pre 262, S Thesprotiko

Quercus pubescens

268.767, Pre 272, S Thesprotiko; 270.091, Art 267, O Fotino; 272.255, Lef 129, NNW Nidri; 274.984, Kar 288, SW Platania

Quercus trojana

270.087, Art 267, O Fotino; 270.415, Eto 930, O Loutro

Ranunculus arvensis

267.323, Pre 218, O Nea Sinopi; 268.455, Pre 260, O Louros; 270.635, Art 198, WNW Diasello; 272.485, Lef 138, W Enklouvi; 273.203, Art 214, NO Arta; 274.499, Tri 448, Pyli

Ranunculus garganicus

269.939, Art 260, N Komboti

Ranunculus marginatus

obs., Pre 281, Assos; obs., Pre 267, SO Stefani; obs., Pre 258, S Vrysoula; obs., Pre 255, SSO Vrysoula; obs., Eto 945, S Preveza; obs., Pre 237, W Louros; obs., Pre 229, NO Preveza; obs., Pre 227, NO Preveza; obs., Pre 223, Nikopolis; obs., Pre 189, NO Kanallaki; obs., Pre 167, N Ammoudia; obs., Pre 165, N Ammoudia; 265.761, The 424, Syvota; 265.806, Pre 162, Ammoudia; 266.340, Pre 183, ONO Ammoudia; 267.023, Pre 207, N Myrsini; 267.096, Pre 210, NW Preveza; 267.409, Pre 220, N Preveza; 267.767, Pre 237, W Louros; 268.547, Pre 263, S Thesprotiko; 268.744, Pre 272, S Thesprotiko; 269.227, Art 189, N Koronisia; 269.462, Eto 899, Komboti; 269.698, Eto 907, W Floriada; 270.850, Art 208, NW Alykes; 272.034, Lef 122, S Lefkas; 273.113, Lef 158, Vasiliki; 273.143, Art 213, NO Arta; 273.940, Art 243, SW Vourgareli; 274.328, Art 256, SW Tetrakomo; 274.349, Art 258, N Ano Kalandini; 274.754, Kar 279, SW Mouzaki

Ranunculus muricatus

obs., Pre 227, NO Preveza; obs., Pre 189, NO Kanallaki; 265.684, The 421, Platania; 266.013, Pre 171, O Parga; 266.118, Pre 175, Parga; 266.207, Pre 178, NW Anthousa; 266.397, Pre 185, NO Loutsa; 266.410, Pre 186, Kastri; 266.787, Pre 198, N Riza; 267.533, Pre 226, N Preveza; 267.775, Pre 237, W Louros; 267.846, Pre 241, W Louros; 267.931, Pre 242, N Mytikas; 268.294, Pre 255, SSO Vrysoula; 268.780, Pre 273, Thesprotiko; 269.355, Eto 896, Menidi; 269.536, Eto 901, SO Komboti; 270.324, Eto 926, O Anixiatiko; 270.387, Eto 929, O Loutro; 270.807, Art 207, NW Alykes; 271.726, Eto 944, Plagia; 271.857, Lef 117, SSW Lefkas; 271.942, Lef 118, Lazarata; 272.182, Lef 127, W Nidri; 274.010, Art 245, SW Vourgareli

Ranunculus neapolitanus

265.759, The 424, Syvota; 265.834, Pre 162, Ammoudia; 265.973, Pre 169, O Parga; 266.219, Pre 178, NW Anthousa; 266.231, Pre 179, NW Anthousa; 266.547, Pre 190, NO Kanallaki; 266.744, Pre 196, SO Vrachos; 266.823, Pre 201, SO Kanallaki; 266.858, Pre 202, SO Kanallaki; 266.986, Pre 206, SO Skepasti; 267.256, Pre 216, SW Zalongo; 267.545, Pre 226, N Preveza; 267.590, Pre 230, NO Preveza; 267.627, Pre 231, SW Kassopi; 267.687, Pre 232, Kassopi; 267.790, Pre 237, W Louros; 268.307, Pre 255, SSO Vrysoula; 268.343, Pre 257, S Vrysoula; 268.387, Pre 259, Vrysoula;

268.557, Pre 264, S Thesprotiko; 268.636, Pre 268, Petra; 268.909, Pre 278, SO Nikolitsa; 269.012, Pre 281, Assos; 269.079, Pre 283, N Assos; 269.741, Eto 908, W Floriada; 269.853, Eto 912, NW Patriopoulo; 270.147, Art 268, O Fotino; 270.395, Eto 930, O Loutro; 270.528, Art 195, NW Diasello; 271.832, Lef 116, SSW Lefkas; 271.881, Lef 118, Lazarata; 272.041, Lef 122, S Lefkas; 272.281, Lef 130, SO Karya; 272.512, Lef 139, NO Hortata; 272.605, Lef 144, S Hortata; 272.671, Lef 145, O Komilio; 272.865, Lef 150, S Hortata; 273.013, Lef 154, SO Nikolis; 273.198, Art 214, NO Arta; 273.403, Art 222, W Vourgareli; 273.487, Art 226, W Kypseli; 273.618, Art 229, N Anemorrachi; 273.686, Art 232, SO Athamani; 273.783, Art 237, W Mesounda; 273.865, Art 239, W Mesounda; 273.926, Art 242, SW Vourgareli; 273.938, Art 243, SW Vourgareli; 273.994, Art 244, SW Vourgareli; 274.143, Art 251, SW Vourgareli; 274.237, Art 253, SW Tetrakomo; 274.327, Art 256, SW Tetrakomo; 274.883, Kar 286, N Platania; 275.167, Kar 296, NO Argitheia

Ranunculus ophioglossifolius

266.818, Pre 200, Ammoudia; 266.819, Pre 200, Ammoudia

Ranunculus psilostachys

272.504, Lef 139, NO Hortata; 275.045, Kar 291, SW Platania; 275.128, Kar 294, O Argitheia

Ranunculus repens

265.670, The 420, Platania

Ranunculus sardous

266.107, Pre 175, Parga; 266.481, Pre 189, NO Kanallaki; 266.772, Pre 197, N Riza; 266.902, Pre 204, SO Skepasti; 267.503, Pre 224, NO Nikopolis; 267.940, Pre 243, SW Preveza; 268.236, Pre 252, NNW Louros; 268.245, Pre 253, NNW Louros; 268.443, Pre 260, O Louros; 268.918, Pre 278, SO Nikolitsa; 269.163, Pre 286, W arta; 270.162, Art 268, O Fotino; 270.618, Art 197, W Diasello; 270.755, Art 205, SO Arta; 275.115, Kar 293, O Argitheia

Raphanus raphanistrum

obs., Pre 243, SW Preveza; obs., Pre 224, NO Nikopolis; obs., Pre 172, OSO Parga

Raphanus raphanistrum subsp. raphanistrum

265.847, Pre 163, Ammoudia; 266.433, Pre 187, NW Kanallaki; 266.921, Pre 204, SO Skepasti; 267.110, Pre 210, NW Preveza; 267.298, Pre 217, N Nea Sinopi; 267.357, Pre 220, N Preveza; 267.472, Pre 223, Nikopolis; 267.582, Pre 229, NO Preveza; 267.885, Pre 242, N Mytikas; 267.982, Eto 945, S Preveza; 269.151, Pre 286, W arta; 269.687, Eto 906, W Floriada; 269.959, Art 260, N Komboti; 270.600, Art 196, NW Diasello; 270.716, Art 204, SO Arta; 270.949, Art 212, SW Peranthi; 270.963, Eto 931, N Amfilochia; 271.144, Eto 937, Loutraki; 271.390, Lef 103, NO Ag. Nikitas; 271.600, Lef 111, Lefkas; 271.707, Eto 944, Plagia; 272.993, Lef 153, S Manasi; 273.941, Art 243, SW Vourgareli; 274.343, Art 258, N Ano Kalandini

Rapistrum rugosum

obs., Eto 949, WSW Vonitsa; obs., Pre 240, SW Louros; obs., Pre 231, SW Kassopi; obs., Pre 229, NO Preveza; obs., Pre 224, NO Nikopolis; obs., Pre 223, Nikopolis; obs., Pre 191, NW Loutsa; obs., Pre 187, NW Kanallaki; obs., Pre 183, ONO Ammoudia; 265.656, The 420, Platania; 266.069, Pre 174, O Parga; 266.479, Pre 189, NO Kanallaki; 266.646, Pre 192, SO Loutsa; 266.728, Pre 195, S Vrachos; 267.198, Pre 214, SO Kastrosikia; 267.282, Pre 217, N Nea Sinopi; 267.372, Pre 220, N Preveza; 267.411, Pre 220, N Preveza; 267.800, Pre 238, Oropos; 267.956, Pre 243, SW Preveza; 268.325, Pre 256, Vrysoula; 268.409, Pre 260, O Louros; 268.662, Pre 270, Strongyli; 268.899, Pre 277, Platania; 269.053, Pre 282, N Assos; 269.116, Pre 285, NW Arta; 269.212, Art 188, SW Arta; 269.500, Eto 900, Komboti; 270.033, Art 263, W Fotino; 270.123, Art 267, O Fotino; 270.191, Eto 922, S Menidi; 270.478, Art 194, Petas; 270.593, Art 196, NW Diasello; 270.714, Art 204, SO Arta; 270.715, Art 204, SO Arta; 270.882, Art 209, Kommeno; 270.911, Art 210, Peranthi; 270.956, Eto 931, N Amfilochia; 271.155, Eto 937, Loutraki; 271.207, Eto 939, NW Drymos; 271.441, Lef 106, SSW Ag. Nikitas; 271.688, Eto 942, SW Peratia; 271.740, Lef 114, S Lefkas; 273.140, Art 213, NO Arta; 273.202, Art 214, NO Arta; 273.949, Art 243, SW Vourgareli; 274.447, Tri 447, Pyli; 274.704, Kar 278, SW Mouzaki; 274.907, Kar 287, Pllatania; 274.922, Kar 287, Pllatania; 275.009, Kar 289, SW Platania

Reichardia picroides

obs., Eto 909, Floriada; obs., Pre 281, Assos; obs., Pre 258, S Vrysoula; obs., Eto 949, WSW Vonitsa; obs., Pre 231, SW Kassopi; obs., Pre 229, NO Preveza; obs., Pre 223, Nikopolis; obs., Pre 216, SW Zalongo; obs., Pre 207, N Myrsini; obs., Pre 191, NW Loutsa; obs., Pre 183, ONO Ammoudia; obs., Pre 167, N Ammoudia; 265.627, The 419, S Igoumenitsa; 265.729, The 423, Syvota; 265.883, Pre 166, N Ammoudia; 266.239, Pre 179, NW Anthousa; 266.450, Pre 188, NO Kanallaki; 266.540, Pre 190, NO Kanallaki; 266.608, Pre 191, NW Loutsa; 266.938, Pre 204, SO Skepasti; 267.113, Pre 210, NW Preveza; 267.396, Pre 220, N Preveza; 267.872, Pre 242, N Mytikas; 268.168, Pre 250, NNW Louros; 268.489, Pre 261, ONO Louros; 268.792, Pre 274, N Thesprotiko; 268.868, Pre 277, Platania; 269.042, Pre 282, N Assos; 269.443, Eto 899, Komboti; 269.871, Eto 912, NW Patriopoulo; 269.909, Art 260, N Komboti; 270.334, Eto 926, O Anixiatiko; 270.640, Art 198, WNW Diasello; 271.040, Eto 933, NO Amfilochia; 271.233, Lef 099, W Lefkas; 271.501, Lef 108, Lefkas; 271.540, Lef 109, Lefkas; 271.791, Lef 114, S Lefkas; 272.054, Lef 123, S Lefkas; 272.635, Lef 144, S Hortata; 272.954, Lef 152, S Hortata; 273.129, Art 213, NO Arta; 273.575, Art 228, N Anemorrachi; 273.916, Art 242, SW Vourgareli

Reseda alba

271.530, Lef 109, Lefkas; 271.588, Lef 111, Lefkas; 271.638, Eto 940, Lefkas

Reseda tymphaea

275.284, Tri 451, SO Orthovouni

Rhagadiolus stellatus

obs., Pre 255, SSO Vrysoula; obs., Pre 224, NO Nikopolis; obs., Pre 191, NW Loutsa; 265.638, The 419, S Igoumenitsa; 266.098, Pre 175, Parga; 266.238, Pre 179, NW Anthousa; 266.442, Pre 188, NO Kanallaki; 266.554, Pre 191, NW Loutsa; 266.762, Pre 197, N Riza; 267.446, Pre 221, N Preveza; 267.606, Pre 231, SW Kassopi; 268.315, Pre 255, SSO Vrysoula; 268.646, Pre 269, S Petra; 268.912, Pre 278, SO

Nikolitsa; 269.009, Pre 281, Assos; 269.429, Eto 899, Komboti; 269.644, Eto 905, W Floriada; 269.776, Eto 909, Floriada; 269.833, Eto 911, NW Patriopoulo; 269.893, Art 260, N Komboti; 270.103, Art 267, O Fotino; 270.251, Eto 924, Anixiatiko; 270.356, Eto 927, Loutro; 270.487, Art 194, Petas; 270.611, Art 196, NW Diasello; 270.840, Art 208, NW Alykes; 271.295, Lef 100, W Lefkas; 272.277, Lef 130, SO Karya; 272.330, Lef 132, SW Drymonas; 272.531, Lef 140, NO Hortata; 272.674, Lef 145, O Komilio; 273.183, Art 214, NO Arta; 273.432, Art 224, O Vourgareli; 273.593, Art 229, N Anemorrachi; 273.993, Art 244, SW Vourgareli; 274.386, Art 258, N Ano Kalandini; 274.639, Kar 277, SW Mouzaki; 274.777, Kar 280, SW Mouzaki; 274.867, Kar 286, N Platania; 275.042, Kar 291, SW Platania

Robinia pseudoacacia

266.689, Pre 194, SO Loutsa; 267.200, Pre 214, SO Kastrosikia; 268.758, Pre 272, S Thesprotiko

Rorippa pyrenaica

269.745, Eto 908, W Floriada; 273.383, Art 221, W Vourgareli

Rorippa sylvestris

270.594, Art 196, NW Diasello

Rosa

269.869, Eto 912, NW Patriopoulo; 272.449, Lef 136, SW Karya; 272.583, Lef 142, N Hortata; 273.252, Art 216, SW Ano Kalandini; 273.878, Art 239, W Mesounda

Rosa agrestis

268.793, Pre 274, N Thesprotiko

Rosa canina

268.715, Pre 271, S Thesprotiko; 269.757, Eto 909, Floriada; 274.834, Kar 284, SW Mouzaki; 275.186, Kar 296, NO Argithea

Rosa gallica

273.366, Art 220, NO Arta

Rosa pulverulenta

274.833, Kar 284, SW Mouzaki

Rosa sempervirens

268.487, Pre 261, ONO Louros; 268.665, Pre 270, Strongyli; 269.321, Art 193, NW Koronisia; 270.384, Eto 929, O Loutro; 270.953, Art 212, SW Peranthi; 272.901, Lef 151, S Hortata; 273.263, Art 218, SW Ano Kalandini; 274.049, Art 246, SW Vourgareli

Rostraria cristata

obs., Pre 254, SSO Vrysoula; obs., Eto 948, SSO Preveza; obs., Eto 945, S Preveza; obs., Pre 238, Oropos; obs., Pre 191, NW Loutsa; obs., Pre 185, NO Loutsa; 265.544, The 419, S Igoumenitsa; 265.781, The 424, Syvota; 265.933, Pre 167, N Ammoudia;

266.500, Pre 189, NO Kanallaki; 266.617, Pre 191, NW Loutsa; 266.731, Pre 195, S Vrachos; 266.917, Pre 204, SO Skepasti; 267.513, Pre 224, NO Nikopolis; 267.646, Pre 231, SW Kassopi; 267.746, Pre 235, WSW Louros; 267.757, Pre 236, W Louros; 267.926, Pre 242, N Mytikas; 268.180, Pre 250, NNW Louros; 268.509, Pre 262, S Thesprotiko; 268.672, Pre 271, S Thesprotiko; 268.951, Pre 279, S Assos; 269.105, Pre 284, Louros; 269.141, Pre 285, NW Arta; 269.327, Art 193, NW Koronisia; 269.358, Eto 896, Menidi; 269.496, Eto 900, Komboti; 269.513, Eto 900, Komboti; 269.723, Eto 908, W Floriada; 270.020, Art 262, W Fotino; 270.141, Art 267, O Fotino; 270.192, Eto 922, S Menidi; 270.399, Eto 930, O Loutro; 270.479, Art 194, Petas; 270.723, Art 204, SO Arta; 270.885, Art 209, Kommeno; 270.905, Art 210, Peranthi; 271.005, Eto 932, Amfilochia; 271.304, Lef 100, W Lefkas; 271.409, Lef 104, Paralia Kathisma; 271.718, Eto 944, Plagia; 271.787, Lef 114, S Lefkas; 271.994, Lef 120, W Pigadisani; 272.105, Lef 125, S Lygia; 272.359, Lef 134, SO Exanthia; 272.579, Lef 142, N Hortata; 272.911, Lef 151, S Hortata; 273.326, Art 219, NO Arta; 274.062, Art 247, SW Vourgareli; 274.344, Art 258, N Ano Kalandini; 274.432, Art 259, N Ano Kalandini; 274.533, Tri 449, O Pyli; 274.569, Kar 275, S Mouzaki; 274.687, Kar 278, SW Mouzaki; 274.946, Kar 287, Pllatania

Rostraria hispida

266.324, Pre 183, ONO Ammoudia; 269.604, Eto 904, W Floriada

Rubia peregrina

266.671, Pre 193, W Loutsa; 266.778, Pre 197, N Riza; 269.346, Eto 896, Menidi; 270.024, Art 263, W Fotino; 272.025, Lef 122, S Lefkas; 273.020, Lef 154, SO Nikolis

Rubus caesius

268.064, Eto 948, SSO Preveza; 269.584, Eto 903, O Komboti; 269.882, Art 260, N Komboti; 270.116, Art 267, O Fotino; 273.259, Art 217, SW Ano Kalendini; 273.302, Art 219, NO Arta; 273.476, Art 226, W Kypseli; 273.539, Art 228, N Anemorachi; 274.091, Art 248, SW Vourgareli; 274.153, Art 251, SW Vourgareli; 274.720, Kar 279, SW Mouzaki; 275.242, Tri 450, W Kalambaka

Rubus sanctus

268.072, Eto 948, SSO Preveza; 271.378, Lef 103, NO Ag. Nikitas; 271.437, Lef 106, SSW Ag. Nikitas; 271.516, Lef 109, Lefkas; 271.699, Eto 943, N Plagia; 271.770, Lef 114, S Lefkas; 274.449, Tri 447, Pyli; 274.738, Kar 279, SW Mouzaki

Rumex 269.214, Art 188, SW Arta; 273.216, Art 215, SW Ano Kalendini; 273.930, Art 243, SW Vourgareli; 275.125, Kar 294, O Argithea

Rumex acetosella

273.288, Art 218, SW Ano Kalendini; 273.683, Art 232, SO Athamani; 273.820, Art 237, W Mesounda; 274.490, Tri 448, Pyli; 274.972, Kar 288, SW Platania; 275.209, Kar 297, NO Argithea

Rumex arifolius

274.811, Kar 281, SW Mouzaki

Rumex bucephalophorus subsp. aegaeus

267.116, Pre 210, NW Preveza; 269.553, Eto 901, SO Komboti; 270.284, Eto 925, W Anixiatiko

Rumex bucephalophorus subsp. gallicus

268.022, Eto 946, S Preveza; 269.968, Art 261, N Komboti; 270.696, Art 203, SO Arta

Rumex patientia

266.413, Pre 186, Kastri; 267.358, Pre 220, N Preveza; 267.954, Pre 243, SW Preveza; 268.052, Eto 947, SSO Preveza; 269.247, Art 189, N Koronisia; 269.490, Eto 899, Komboti; 274.131, Art 250, SW Vourgareli; 274.745, Kar 279, SW Mouzaki

Rumex pulcher subsp. anodontus

271.696, Eto 943, N Plagia; 272.066, Lef 123, S Lefkas; 273.099, Lef 158, Vasiliki

Rumex pulcher subsp. pulcher

267.044, Pre 208, O Myrsini; 267.155, Pre 212, SO Kastrosikia; 267.307, Pre 218, O Nea Sinopi; 267.698, Pre 234, Zalongo; 267.884, Pre 242, N Mytikas; 267.973, Eto 945, S Preveza; 268.092, Eto 949, WSW Vonitsa; 268.229, Pre 252, NNW Louros; 268.603, Pre 267, SO Stefani; 269.215, Art 188, SW Arta; 269.381, Eto 896, Menidi; 269.452, Eto 899, Komboti; 270.257, Eto 924, Anixiatiko; 273.984, Art 244, SW Vourgareli; 274.322, Art 256, SW Tetrakomo; 274.657, Kar 278, SW Mouzaki; 274.744, Kar 279, SW Mouzaki; 274.947, Kar 288, SW Platania; 275.290, Tri 452, NW Orthovouni

Rumex pulcher subsp. woodsii

265.677, The 420, Platania; 267.459, Pre 222, Nikopolis; 267.548, Pre 227, NO Preveza; 268.562, Pre 264, S Thesprotiko; 268.737, Pre 272, S Thesprotiko; 269.692, Eto 907, W Floriada; 270.100, Art 267, O Fotino; 270.808, Art 207, NW Alykes; 271.012, Eto 932, Amfilochia; 271.666, Eto 941, SW Peratia; 273.497, Art 227, N Anemorrachi

Rumex tuberosus

275.043, Kar 291, SW Platania

Sagina apetala

266.019, Pre 171, O Parga; 268.519, Pre 262, S Thesprotiko; 268.709, Pre 271, S Thesprotiko; 270.811, Art 207, NW Alykes; 272.206, Lef 127, W Nidri; 275.454, Pre 271, S Thesprotiko

Sagina maritima

268.076, Eto 948, SSO Preveza

Salix elaeagnos

273.755, Art 235, SO Athamani

Salvia candidissima

275.153, Kar 295, NO Argithea

Salvia fruticosa

270.665, Art 201, NW Klidi

Salvia officinalis obs., Pre 193, W Loutsa; 265.623, The 419, S Igoumenitsa; 265.955, Pre 168, N Ammoudia; 266.136, Pre 176, NW Parga; 269.980, Art 261, N Komboti; 271.318, Lef 100, W Lefkas; 272.249, Lef 128, WNW Nidri; 273.031, Lef 155, SO Nikolis

Salvia sclarea

274.479, Tri 447, Pyli

Salvia verbenaca

265.934, Pre 167, N Ammoudia; 265.970, Pre 169, O Parga; 266.611, Pre 191, NW Loutsa; 266.727, Pre 195, S Vrachos; 267.148, Pre 211, NW Preveza; 267.641, Pre 231, SW Kassopi; 267.864, Pre 242, N Mytikas; 268.599, Pre 266, SO Stefani; 269.036, Pre 282, N Assos; 269.310, Art 192, NW Koronisia; 270.615, Art 196, NW Diasello; 271.369, Lef 102, NO Ag. Nikitas; 272.692, Lef 145, O Komilio; 273.514, Art 227, N Anemorrachi

Salvia virgata

267.845, Pre 241, W Louros; 268.467, Pre 261, ONO Louros; 268.670, Pre 271, S Thesprotiko; 271.021, Eto 932, Amfilochia; 274.615, Kar 276, SW Mouzaki

Salvia viridis

268.584, Pre 266, SO Stefani; 269.442, Eto 899, Komboti; 269.613, Eto 904, W Floriada; 269.794, Eto 910, O Floriada; 270.126, Art 267, O Fotino; 270.477, Art 194, Petas; 273.512, Art 227, N Anemorrachi; 273.569, Art 228, N Anemorrachi; 274.767, Kar 280, SW Mouzaki; 275.380, Ioa 1055, NO Analipsi

Sambucus nigra

268.528, Pre 263, S Thesprotiko; 274.455, Tri 447, Pyli

Samolus valerandi

273.009, Lef 153, S Manasi

Sanguisorba minor subsp. balearica

265.559, The 419, S Igoumenitsa; 267.520, Pre 224, NO Nikopolis; 271.807, Lef 115, S Lefkas; 272.312, Lef 131, W Drymonas; 273.312, Art 219, NO Arta; 273.832, Art 238, W Mesounda; 274.968, Kar 288, SW Platania; 275.293, Tri 452, NW Orthovouni

Sanguisorba minor subsp. minor

265.718, The 423, Syvota; 266.123, Pre 175, Parga; 266.288, Pre 182, W Agia; 266.623, Pre 191, NW Loutsa; 266.954, Pre 205, SO Skepasti; 267.073, Pre 210, NW Preveza; 267.216, Pre 214, SO Kastrosikia; 267.609, Pre 231, SW Kassopi; 267.819, Pre 240, SW Louros; 268.011, Eto 945, S Preveza; 268.160, Pre 250, NNW Louros; 268.478, Pre 261, ONO Louros; 268.791, Pre 274, N Thesprotiko; 268.853, Pre 277, Platania; 269.481, Eto 899, Komboti; 269.872, Eto 912, NW Patriopoulo; 269.912, Art 260, N Komboti; 270.463, Art 194, Petas; 270.551, Art 195, NW Diasello; 270.888, Art 209, Kommeno; 271.230, Lef 99, N Lefkas; 271.443, Lef 106, SSW Ag. Nikitas; 271.952, Lef 118, Lazarata; 272.380, Lef 134, SO Exanthia; 272.482, Lef 138, W

Enklouvi; 272.702, Lef 145, O Komilio; 272.906, Lef 151, S Hortata; 273.179, Art 213, NO Arta; 273.548, Art 228, N Anemorrachi; 273.957, Art 243, SW Vourgareli; 274.181, Art 252, SW Tetrakomo; 274.435, Art 259, N Ano Kalandini; 274.493, Tri 448, Pyli; 274.668, Kar 278, SW Mouzaki; 275.068, Kar 292, O Argithea; obs., Eto 909, Floriada; obs., Pre 281, Assos; obs., Pre 275, N Thesprotiko; obs., Pre 259, Vrysoula; obs., Pre 258, S Vrysoula; obs., Pre 254, SSO Vrysoula; obs., Pre 204, SO Skepasti; obs., Pre 191, NW Loutsa; obs., Pre 169, O Parga; obs., Pre 167, N Ammoudia

Sanicula europaea

273.747, Art 235, SO Athamani; 273.807, Art 237, W Mesounda

Saponaria calabrica

265.567, The 419, S Igoumenitsa; 266.256, Pre 181, W Agia; 266.881, Pre 204, SO Skepasti; 268.189, Pre 251, NNW Louros; 268.550, Pre 263, S Thesprotiko; 268.933, Pre 279, S Assos; 269.041, Pre 282, N Assos; 269.559, Eto 902, O Komboti; 269.785, Eto 910, O Floriada; 269.988, Art 261, N Komboti; 270.603, Art 196, NW Diasello; 270.692, Art 202, SO Klidi; 272.462, Lef 136, SW Karya; 273.404, Art 222, W Vourgareli; 273.615, Art 229, N Anemorrachi; 274.179, Art 252, SW Tetrakomo

Saponaria intermedia

275.309, Tri 453, OSO Trigonas

Sarcocornia perennis

269.281, Art 191, N Koronisia

Sarcopoterium spinosum

271.559, Lef 110, Lefkas; 271.580, Lef 111, Lefkas

Saxifraga graeca

273.768, Art 236, W Mesounda

Saxifraga tridactylites

275.100, Kar 293, O Argithea

Scabiosa atropurpurea

266.372, Pre 185, NO Loutsa; 271.348, Lef 101, SW Tsoukalades; 271.842, Lef 116, SSW Lefkas; 272.141, Lef 125, S Lygia; 272.386, Lef 134, SO Exanthia; 272.576, Lef 142, N Hortata

Scabiosa tenuis

271.018, Eto 932, Amfilochia; 271.315, Lef 100, W Lefkas; 274.474, Tri 447, Pyli; 274.578, Kar 275, S Mouzaki

Scaligeria moreana

270.351, Eto 927, Loutro; 271.911, Lef 118, Lazarata; 272.342, Lef 133, SW Drymonas; 272.943, Lef 151, S Hortata; 274.773, Kar 280, SW Mouzaki

Scaligeria napiformis

265.706, The 422, Plataria; 267.057, Pre 209, SO Myrsini; 269.502, Eto 900, Komboti; 270.460, Art 194, Petas; 271.072, Eto 935, NO Amfilochia; 271.187, Eto 938, SO Drymos; 271.235, Lef 99, N Lefkas; 271.375, Lef 103, NO Ag. Nikitas; 271.762, Lef 114, S Lefkas; 271.980, Lef 120, W Pigadisani; 272.120, Lef 125, S Lygia; 272.234, Lef 128, WNW Nidri; 272.640, Lef 144, S Hortata; 272.853, Lef 150, S Hortata; 275.191, Kar 297, NO Argitheia

Scandix australis subsp. grandiflora

obs., The 423, Syvota; 265.702, The 422, Plataria; 266.446, Pre 188, NO Kanallaki; 266.849, Pre 202, SO Kanallaki; 269.046, Pre 282, N Assos; 272.499, Lef 139, NO Hortata; 275.422, Pre 188, NO Kanallaki; 275.423, Pre 202, SO Kanallaki

Scandix macrorhyncha

269.379, Eto 896, Menidi; 272.433, Lef 135, W Karya; 274.858, Kar 286, N Platania; 275.061, Kar 292, O Argitheia

Scandix pecten-veneris

obs., Eto 909, Floriada; obs., Pre 267, SO Stefani; obs., Pre 258, S Vrysoula; obs., Eto 950, WSW Vonitsa; obs., Pre 237, W Louros; obs., Pre 223, Nikopolis; obs., The 423, Syvota; 265.639, The 419, S Igoumenitsa; 266.215, Pre 178, NW Anthousa; 266.349, Pre 184, OSO Ammoudia; 266.486, Pre 189, NO Kanallaki; 266.555, Pre 191, NW Loutsa; 266.767, Pre 197, N Riza; 266.833, Pre 201, SO Kanallaki; 266.891, Pre 204, SO Skepasti; 267.021, Pre 207, N Myrsini; 267.203, Pre 214, SO Kastrosikia; 267.232, Pre 216, SW Zalongo; 267.290, Pre 217, N Nea Sinopi; 267.457, Pre 222, Nikopolis; 267.670, Pre 232, Kassopi; 267.841, Pre 240, SW Louros; 268.060, Eto 947, SSO Preveza; 268.124, Pre 250, NNW Louros; 268.432, Pre 260, O Louros; 268.653, Pre 269, S Petra; 268.817, Pre 275, N Thesprotiko; 268.836, Pre 277, Platania; 269.010, Pre 281, Assos; 269.236, Art 189, N Koronisia; 269.325, Art 193, NW Koronisia; 269.430, Eto 899, Komboti; 269.699, Eto 907, W Floriada; 269.864, Eto 912, NW Patriopoulo; 269.895, Art 260, N Komboti; 270.129, Art 267, O Fotino; 270.489, Art 194, Petas; 270.614, Art 196, NW Diasello; 270.871, Art 209, Kommeno; 271.088, Eto 936, SO Sparto; 271.298, Lef 100, W Lefkas; 271.354, Lef 101, SW Tsoukalades; 271.610, Lef 112, Lefkas; 272.044, Lef 122, S Lefkas; 272.501, Lef 139, NO Hortata; 272.697, Lef 145, O Komilio; 272.801, Lef 149, S Athani; 273.162, Art 213, NO Arta; 273.471, Art 225, O Kypseli; 273.919, Art 242, SW Vourgareli; 273.944, Art 243, SW Vourgareli; 274.371, Art 258, N Ano Kalandini; 274.617, Kar 276, SW Mouzaki; 274.873, Kar 286, N Platania; 274.910, Kar 287, Pllatania

Schoenus nigricans

265.823, Pre 162, Ammoudia; 267.581, Pre 229, NO Preveza; 271.565, Lef 110, Lefkas; 275.412, Pre 162, Ammoudia

Scirpoides holoschoenus

265.824, Pre 162, Ammoudia; 266.139, Pre 176, NW Parga; 268.063, Eto 948, SSO Preveza; 268.219, Pre 251, NNW Louros; 269.756, Eto 908, W Floriada; 270.299, Eto 925, W Anixiatiko; 272.625, Lef 144, S Hortata; 272.838, Lef 150, S Hortata; 274.002,

Art 245, SW Vourgareli; 274.252, Art 253, SW Tetrakomo; 274.413, Art 259, N Ano Kalandini; 274.464, Tri 447, Pyli; 275.007, Kar 289, SW Platania

Scirpus cernuus

265.827, Pre 162, Ammoudia

Scolymus hispanicus

271.698, Eto 943, N Plagia; 265.805, Pre 162, Ammoudia; 265.926, Pre 167, N Ammoudia; 266.082, Pre 175, Parga; 266.640, Pre 192, SO Loutsa; 266.723, Pre 195, S Vrachos; 266.989, Pre 206, SO Skepasti; 267.215, Pre 214, SO Kastrosikia; 267.737, Pre 235, WSW Iouros; 268.085, Eto 949, WSW Vonitsa; 268.318, Pre 255, SSO Vrysoula; 268.391, Pre 259, Vrysoula; 268.559, Pre 264, S Thesprotiko; 268.812, Pre 275, N Thesprotiko; 268.990, Pre 281, Assos; 269.331, Art 193, NW Koronisia; 269.478, Eto 899, Komboti; 269.635, Eto 904, W Floriada; 269.928, Art 260, N Komboti; 270.136, Art 267, O Fotino; 270.337, Eto 926, O Anixiatiko; 270.420, Eto 930, O Loutro; 270.503, Art 194, Petas; 270.669, Art 201, NW Klidi; 270.918, Art 211, Peranthi; 271.145, Eto 937, Loutraki; 271.317, Lef 100, W Lefkas; 271.505, Lef 108, Lefkas; 271.591, Lef 111, Lefkas; 272.238, Lef 128, WNW Nidri; 272.548, Lef 141, NO Hortata; 272.629, Lef 144, S Hortata; 272.857, Lef 150, S Hortata; 273.068, Lef 156, SO Ag. Petro; 273.233, Art 215, SW Ano Kalendini; 273.336, Art 219, NO Arta; 273.542, Art 228, N Anemorrachi; 274.031, Art 246, SW Vourgareli

Scorzoneroideis cichoriacea

273.678, Art 231, S Athamani; 273.890, Art 240, W Mesounda

Scrophularia canina subsp. bicolor

266.257, Pre 181, W Agia; 267.240, Pre 216, SW Zalongo; 267.696, Pre 233, Kassopi; 268.375, Pre 259, Vrysoula; 268.848, Pre 277, Platania; 269.002, Pre 281, Assos; 269.660, Eto 905, W Floriada; 269.848, Eto 912, NW Patriopoulo; 269.985, Art 261, N Komboti; 270.624, Art 197, W Diasello; 271.810, Lef 115, S Lefkas; 271.917, Lef 118, Lazarata; 272.314, Lef 131, W Drymonas; 272.399, Lef 134, SO Exanthia; 272.595, Lef 143, Hortata; 272.679, Lef 145, O Komilio; 272.947, Lef 152, S Hortata; 273.734, Art 235, SO Athamani; 273.907, Art 242, SW Vourgareli; 274.243, Art 253, SW Tetrakomo; 274.563, Kar 274, N Mouzaki; 274.860, Kar 286, N Platania; 275.066, Kar 292, O Argitheia

Scrophularia peregrina

265.634, The 419, S Igoumenitsa; 265.755, The 424, Syvota; 266.016, Pre 171, O Parga; 266.145, Pre 176, NW Parga; 266.247, Pre 180, Anthousa; 266.895, Pre 204, SO Skepasti; 268.650, Pre 269, S Petra; 268.768, Pre 273, Thesprotiko; 269.348, Eto 896, Menidi; 269.537, Eto 901, SO Komboti; 270.742, Art 204, SO Arta; 270.950, Art 212, SW Peranthi; 271.126, Eto 937, Loutraki; 272.035, Lef 122, S Lefkas; 272.666, Lef 145, O Komilio; 272.886, Lef 150, S Hortata

Securigera cretica

obs., Pre 281, Assos; obs., Pre 207, N Myrsini; obs., Pre 173, O Parga; 265.604, The 419, S Igoumenitsa; 265.959, Pre 168, N Ammoudia; 266.313, Pre 183, ONO Ammoudia; 266.979, Pre 206, SO Skepasti; 267.599, Pre 231, SW Kassopi; 268.605,

Pre 267, SO Stefani; 268.840, Pre 277, Platania; 269.391, Eto 897, NW Menidi; 270.169, Eto 922, S Menidi; 270.385, Eto 929, O Loutro; 271.044, Eto 934, NO Amfilochia; 272.042, Lef 122, S Lefkas; 274.595, Kar 275, S Mouzaki

Securigera securidaca

obs., Eto 902, O Komboti; obs., Pre 281, Assos; obs., Pre 275, N Thesprotiko; obs., Pre 256, Vrysoula; obs., Pre 255, SSO Vrysoula; obs., Pre 254, SSO Vrysoula; obs., Eto 950, WSW Vonitsa; obs., Eto 948, SSO Preveza; obs., Eto 945, S Preveza; obs., Pre 243, SW Preveza; obs., Pre 240, SW Louros; obs., Pre 231, SW Kassopi; obs., Pre 229, NO Preveza; obs., Pre 228, NO Preveza; obs., Pre 223, Nikopolis; obs., Pre 207, N Myrsini; obs., Pre 191, NW Loutsa; obs., Pre 187, NW Kanallaki; obs., Pre 183, ONO Ammoudia; obs., Pre 169, O Parga; obs., Pre 167, N Ammoudia; obs., Pre 163, Ammoudia; obs., The 423, Syvota; 265.608, The 419, S Igoumenitsa; 266.119, Pre 175, Parga; 266.592, Pre 191, NW Loutsa; 266.945, Pre 204, SO Skepasti; 267.104, Pre 210, NW Preveza; 267.236, Pre 216, SW Zalongo; 267.382, Pre 220, N Preveza; 267.880, Pre 242, N Mytikas; 268.161, Pre 250, NNW Louros; 268.429, Pre 260, O Louros; 268.604, Pre 267, SO Stefani; 268.714, Pre 271, S Thesprotiko; 268.864, Pre 277, Platania; 269.136, Pre 285, NW Arta; 269.332, Art 193, NW Koronisia; 269.345, Eto 896, Menidi; 270.182, Eto 922, S Menidi; 270.518, Art 194, Petas; 270.786, Art 206, Alykes; 271.015, Eto 932, Amfilochia; 271.125, Eto 937, Loutraki; 271.232, Lef 099, W Lefkas; 271.458, Lef 107, S Ag. Nikitas; 271.587, Lef 111, Lefkas; 271.692, Eto 942, SW Peratia; 271.746, Lef 114, S Lefkas; 271.892, Lef 118, Lazarata; 272.130, Lef 125, S Lygia; 272.556, Lef 142, N Hortata; 272.619, Lef 144, S Hortata; 272.856, Lef 150, S Hortata

Sedum

272.333, Lef 132, SW Drymonas; 274.866, Kar 286, N Platania

Sedum apoleipon

266.227, Pre 178, NW Anthousa

Sedum caespitosum

266.421, Pre 186, Kastri; 267.522, Pre 224, NO Nikopolis; 268.176, Pre 250, NNW Louros; 268.734, Pre 271, S Thesprotiko; 270.658, Art 200, NW Klidi; 271.735, Lef 113, Tsoukalades; 272.819, Lef 149, S Athani; 274.482, Tri 447, Pyli; 274.549, Tri 449, O Pyli; 274.618, Kar 276, SW Mouzaki

Sedum dasyphyllum

273.904, Art 241, Vourgareli

Sedum hispanicum

272.465, Lef 136, SW Karya; 274.036, Art 246, SW Vourgareli; 274.862, Kar 286, N Platania

Sedum rubens

269.598, Eto 903, O Komboti; 270.198, Eto 922, S Menidi; 270.907, Art 210, Peranthi; 272.160, Lef 126, W Perigiali; 272.209, Lef 127, W Nidri; 275.419, Eto 903, O Komboti

Sedum sexangulare

266.416, Pre 186, Kastri

Senecio rupestris

273.927, Art 242, SW Vourgareli

Senecio vernalis

266.864, Pre 202, SO Kanallaki; 266.906, Pre 204, SO Skepasti; 267.713, Pre 234, Zalongo; 268.373, Pre 258, S Vrysoula; 268.952, Pre 280, S Assos; 269.205, Art 188, SW Arta; 269.811, Eto 910, O Floriada; 271.179, Eto 938, SO Drymos; 271.307, Lef 100, W Lefkas; 271.597, Lef 111, Lefkas; 271.804, Lef 115, S Lefkas; 271.954, Lef 118, Lazarata; 272.479, Lef 138, W Enklouvi; 272.662, Lef 145, O Komilio; 273.736, Art 235, SO Athamani; 274.281, Art 255, SW Tetrakomo; 274.974, Kar 288, SW Platania; 275.160, Kar 296, NO Argitheia

Senecio vulgaris

obs., Eto 901, SO Komboti; obs., Art 189, N Koronisia; obs., Pre 243, SW Preveza; obs., Pre 213, SO Kastrosikia; obs., Pre 189, NO Kanallaki; obs., Pre 171, O Parga; obs., Pre 162, Ammoudia; 265.647, The 420, Platania; 266.427, Pre 187, NW Kanallaki; 266.792, Pre 198, N Riza; 267.267, Pre 217, N Nea Sinopi; 267.908, Pre 242, N Mytikas; 268.322, Pre 256, Vrysoula; 268.786, Pre 273, Thesprotiko; 269.189, Art 187, W Arta; 269.301, Art 192, NW Koronisia; 269.375, Eto 896, Menidi; 270.738, Art 204, SO Arta; 270.824, Art 207, NW Alykes; 271.320, Lef 100, W Lefkas; 271.708, Eto 944, Plagia; 272.696, Lef 145, O Komilio; 272.965, Lef 152, S Hortata; 273.106, Lef 158, Vasiliki; 273.185, Art 214, NO Arta; 274.030, Art 246, SW Vourgareli; 274.295, Art 255, SW Tetrakomo; 274.361, Art 258, N Ano Kalandini; 274.448, Tri 447, Pyli

Serapias bergonii

obs., Pre 207, N Myrsini; obs., Pre 167, N Ammoudia; 265.792, Pre 162, Ammoudia; 266.501, Pre 189, NO Kanallaki; 266.676, Pre 194, SO Loutsa; 266.879, Pre 203, SO Kanallaki; 267.192, Pre 214, SO Kastrosikia; 268.381, Pre 259, Vrysoula; 268.624, Pre 268, Petra; 269.000, Pre 281, Assos; 269.577, Eto 902, O Komboti; 269.657, Eto 905, W Floriada; 270.302, Eto 925, W Anixiatiko; 270.472, Art 194, Petas; 270.494, Art 194, Petas; 270.539, Art 195, NW Diasello; 270.678, Art 201, NW Klidi; 271.177, Eto 938, SO Drymos; 273.155, Art 213, NO Arta; 273.521, Art 228, N Anemorachi; 273.932, Art 243, SW Vourgareli; 274.139, Art 251, SW Vourgareli; 274.249, Art 253, SW Tetrakomo; 274.384, Art 258, N Ano Kalandini; 274.622, Kar 277, SW Mouzaki; 274.726, Kar 279, SW Mouzaki; 275.205, Kar 297, NO Argitheia

Serapias lingua

266.041, Pre 174, O Parga; 272.628, Lef 144, S Hortata

Serapias parviflora

265.807, Pre 162, Ammoudia; 266.627, Pre 191, NW Loutsa

Serapias vomeracea

265.643, The 419, S Igoumenitsa; 265.923, Pre 167, N Ammoudia; 266.176, Pre 178, NW Anthousa; 266.624, Pre 191, NW Loutsa; 266.967, Pre 205, SO Skepasti; 267.650, Pre 231, SW Kassopi; 268.832, Pre 276, N Thesprotiko; 269.977, Art 261, N Komboti; 270.109, Art 267, O Fotino; 270.923, Art 211, Peranthi; 273.459, Art 225, O Kypseli; obs., Pre 169, O Parga

Setaria viridis

274.516, Tri 448, Pyli

Sherardia arvensis

obs., Eto 904, W Floriada; obs., Pre 281, Assos; obs., Pre 254, SSO Vrysoula; obs., Eto 945, S Preveza; obs., Pre 243, SW Preveza; obs., Pre 207, N Myrsini; obs., Pre 191, NW Loutsa; obs., Pre 178, NW Anthousa; obs., Pre 163, Ammoudia; obs., The 423, Syvota; 265.565, The 419, S Igoumenitsa; 266.099, Pre 175, Parga; 266.232, Pre 179, NW Anthousa; 266.482, Pre 189, NO Kanallaki; 266.579, Pre 191, NW Loutsa; 266.912, Pre 204, SO Skepasti; 267.212, Pre 214, SO Kastrosikia; 267.324, Pre 218, O Nea Sinopi; 267.482, Pre 223, Nikopolis; 267.625, Pre 231, SW Kassopi; 267.771, Pre 237, W Louros; 267.893, Pre 242, N Mytikas; 268.238, Pre 252, NNW Louros; 268.494, Pre 261, ONO Louros; 268.779, Pre 273, Thesprotiko; 269.521, Eto 900, Komboti; 269.765, Eto 909, Floriada; 269.877, Eto 912, NW Patriopoulo; 269.883, Art 260, N Komboti; 270.595, Art 196, NW Diasello; 270.862, Art 208, NW Alykes; 271.294, Lef 100, W Lefkas; 271.452, Lef 107, S Ag. Nikitas; 271.716, Eto 944, Plagia; 271.836, Lef 116, SSW Lefkas; 272.174, Lef 126, W Perigiali; 272.604, Lef 144, S Hortata; 272.884, Lef 150, S Hortata; 273.161, Art 213, NO Arta; 273.652, Art 231, S Athamani; 273.781, Art 237, W Mesounda; 273.852, Art 238, W Mesounda; 273.960, Art 243, SW Vourgareli; 274.823, Kar 283, SW Mouzaki; 275.199, Kar 297, NO Argithea; 275.401, Art 196, NW Diasello

Sideritis purpurea

267.761, Pre 237, W Louros; 268.588, Pre 266, SO Stefani; 268.671, Pre 271, S Thesprotiko; 270.691, Art 202, SO Klidi; 273.186, Art 214, NO Arta; 274.409, Art 259, N Ano Kalandini

Silene bellidifolia

267.364, Pre 220, N Preveza; 267.719, Pre 235, WSW Louros; 268.045, Eto 947, SSO Preveza; 268.507, Pre 262, S Thesprotiko; 271.482, Lef 108, Lefkas; 271.685, Eto 942, SW Peratia; 272.086, Lef 124, S Lefkas; 273.100, Lef 158, Vasiliki

Silene colorata

265.818, Pre 162, Ammoudia; 265.867, Pre 164, Ammoudia; 266.719, Pre 195, S Vrachos; 267.137, Pre 211, NW Preveza; 267.936, Pre 243, SW Preveza; 271.403, Lef 104, Paralia Kathisma; 271.539, Lef 109, Lefkas

Silene fabaria

273.908, Art 242, SW Vourgareli; 274.315, Art 256, SW Tetrakomo; 275.077, Kar 292, O Argithea; 275.159, Kar 296, NO Argithea; 275.232, Kar 298, NO Argithea

Silene fabarioides

273.743, Art 235, SO Athamani; 273.871, Art 239, W Mesounda

Silene gallica

obs., Eto 949, WSW Vonitsa; obs., Eto 947, SSO Preveza; obs., Eto 945, S Preveza; obs., Pre 237, W Louros; obs., Pre 224, NO Nikopolis; obs., Pre 216, SW Zalongo; 267.152, Pre 211, NW Preveza; 267.220, Pre 215, Archangelo; 267.319, Pre 218, O Nea Sinopi; 267.392, Pre 220, N Preveza; 267.587, Pre 229, NO Preveza; 267.750, Pre 235, WSW Louros; 267.826, Pre 240, SW Louros; 267.898, Pre 242, N Mytikas; 268.164, Pre 250, NNW Louros; 268.331, Pre 256, Vrysoula; 268.408, Pre 260, O Louros; 268.510, Pre 262, S Thesprotiko; 269.170, Pre 286, W arta; 269.407, Eto 898, N Menidi; 269.633, Eto 904, W Floriada; 270.314, Eto 926, O Anixiatiko; 270.781, Art 206, Alykes; 271.691, Eto 942, SW Peratia; 271.859, Lef 117, SSW Lefkas; 273.353, Art 220, NO Arta; 274.124, Art 250, SW Vourgareli; 274.138, Art 251, SW Vourgareli; 274.346, Art 258, N Ano Kalandini

Silene gigantea subsp. gigantea

265.952, Pre 168, N Ammoudia; 271.421, Lef 105, SSW Ag. Nikitas; 272.562, Lef 142, N Hortata

Silene graeca

266.868, Pre 203, SO Kanallaki; 267.005, Pre 206, SO Skepasti; 267.179, Pre 213, SO Kastrosikia; 267.231, Pre 216, SW Zalongo; 267.328, Pre 219, Kanalli; 267.644, Pre 231, SW Kassopi; 268.525, Pre 263, S Thesprotiko; 268.964, Pre 280, S Assos; 269.100, Pre 284, Louros; 269.433, Eto 899, Komboti; 269.599, Eto 903, O Komboti; 269.886, Art 260, N Komboti; 270.132, Art 267, O Fotino; 270.497, Art 194, Petas; 272.337, Lef 133, SW Drymonas; 272.365, Lef 134, SO Exanthia; 272.535, Lef 141, NO Hortata; 272.568, Lef 142, N Hortata; 272.730, Lef 146, NO Komilio; 273.355, Art 220, NO Arta; 274.048, Art 246, SW Vourgareli; 274.556, Kar 274, N Mouzaki; 274.567, Kar 275, S Mouzaki; 275.304, Tri 453, OSO Trigonas

Silene italica subsp. italica

266.828, Pre 201, SO Kanallaki; 267.131, Pre 211, NW Preveza; 268.308, Pre 255, SSO Vrysoula; 269.069, Pre 282, N Assos; 269.838, Eto 911, NW Patriopoulo; 271.215, Lef 99, N Lefkas; 271.953, Lef 118, Lazarata; 272.010, Lef 121, W Pigadisani; 272.346, Lef 133, SW Drymonas; 272.727, Lef 146, NO Komilio; 272.963, Lef 152, S Hortata; 273.399, Art 222, W Vourgareli; 273.671, Art 231, S Athamani; 273.897, Art 240, W Mesounda; 274.205, Art 252, SW Tetrakomo; 274.990, Kar 289, SW Platania; 275.069, Kar 292, O Argitheia; 275.138, Kar 294, O Argitheia; 275.342, loa 1052, WSW Metsovo

Silene latifolia

267.106, Pre 210, NW Preveza; 267.450, Pre 222, Nikopolis; 268.417, Pre 260, O Louros; 269.153, Pre 286, W arta; 269.778, Eto 909, Floriada; 270.948, Art 212, SW Peranthi

Silene multicaulis

275.307, Tri 453, OSO Trigonas

Silene nocturna

265.600, The 419, S Igoumenitsa; 266.260, Pre 181, W Agia; 266.570, Pre 191, NW Loutsa; 267.630, Pre 231, SW Kassopi; 267.773, Pre 237, W Louros; 267.862, Pre 242, N Mytikas; 268.010, Eto 945, S Preveza; 268.574, Pre 265, S Thesprotiko; 269.797, Eto 910, O Floriada; 270.055, Art 265, Fotino; 270.111, Art 267, O Fotino; 270.450, Art 194, Petas; 270.801, Art 207, NW Alykes; 271.198, Eto 939, NW Drymos; 271.370, Lef 102, NO Ag. Nikitas; 272.990, Lef 152, S Hortata; 274.476, Tri 447, Pyli; 275.425, Pre 181, W Agia

Silene ungeri

265.745, The 423, Syvota; 265.971, Pre 169, O Parga; 266.110, Pre 175, Parga; 266.454, Pre 188, NO Kanallaki; 266.916, Pre 204, SO Skepasti; 267.331, Pre 219, Kanalli; 268.356, Pre 258, S Vrysoula; 268.804, Pre 275, N Thesprotiko; 268.858, Pre 277, Platania; 269.548, Eto 901, SO Komboti; 269.654, Eto 905, W Floriada; 269.999, Art 262, W Fotino; 270.099, Art 267, O Fotino; 270.649, Art 199, NW Klidi; 270.899, Art 210, Peranthi; 271.913, Lef 118, Lazarata; 272.275, Lef 130, SO Karya; 272.326, Lef 132, SW Drymonas; 272.361, Lef 134, SO Exanthia; 272.740, Lef 146, NO Komilio; 274.104, Art 249, SW Vourgareli; 274.579, Kar 275, S Mouzaki; 274.817, Kar 282, SW Mouzaki; 275.303, Tri 453, OSO Trigonas

Silene vulgaris subsp. macrocarpa

266.871, Pre 203, SO Kanallaki; 267.451, Pre 222, Nikopolis; 271.732, Lef 113, Tsoukalades; 272.324, Lef 132, SW Drymonas; 272.904, Lef 151, S Hortata; 273.206, Art 214, NO Arta; 274.018, Art 245, SW Vourgareli

Silybum marianum obs., Art 189, N Koronisia; obs., Pre 275, N Thesprotiko; obs., Pre 250, NNW Louros; obs., Eto 946, S Preveza; obs., Pre 242, N Mytikas; obs., Pre 237, W Louros; obs., Pre 225, SW Nikopolis; obs., Pre 184, OSO Ammoudia; obs., Pre 162, Ammoudia; 266.167, Pre 177, Anthousa; 266.651, Pre 192, SO Loutsa; 267.291, Pre 217, N Nea Sinopi; 267.572, Pre 229, NO Preveza; 268.556, Pre 263, S Thesprotiko; 268.710, Pre 271, S Thesprotiko; 269.259, Art 190, N Koronisia; 270.794, Art 206, Alykes; 271.004, Eto 932, Amfilochia

Sinapis alba subsp. mairei

268.581, Pre 265, S Thesprotiko; 272.505, Lef 139, NO Hortata; 274.439, Art 259, N Ano Kalandini

Sinapis arvensis

268.053, Eto 947, SSO Preveza; 269.313, Art 192, NW Koronisia; 270.616, Art 196, NW Diasello; 271.135, Eto 937, Loutraki; 271.703, Eto 943, N Plagia; 272.513, Lef 139, NO Hortata

Sisymbrium officinale

obs., Eto 899, Komboti; obs., Pre 256, Vrysoula; obs., Pre 254, SSO Vrysoula; obs., Pre 243, SW Preveza; obs., Pre 240, SW Louros; obs., Pre 237, W Louros; obs., Pre 229, NO Preveza; obs., Pre 227, NO Preveza; obs., Pre 224, NO Nikopolis; obs., Pre 191, NW Loutsa; obs., Pre 186, Kastri; obs., Pre 162, Ammoudia; 265.547, The 419, S Igoumenitsa; 266.004, Pre 170, O Parga; 266.070, Pre 174, O Parga; 266.244, Pre 180, Anthousa; 266.567, Pre 191, NW Loutsa; 267.065, Pre 209, SO Myrsini; 267.185, Pre 213, SO Kastrosikia; 267.234, Pre 216, SW Zalongo; 267.420, Pre 221, N Preveza;

267.892, Pre 242, N Mytikas; 268.205, Pre 251, NNW Louros; 268.431, Pre 260, O Louros; 268.648, Pre 269, S Petra; 268.676, Pre 271, S Thesprotiko; 268.914, Pre 278, SO Nikolitsa; 269.129, Pre 285, NW Arta; 269.185, Art 187, W Arta; 269.228, Art 189, N Koronisia; 269.349, Eto 896, Menidi; 269.386, Eto 897, NW Menidi; 269.721, Eto 908, W Floriada; 269.861, Eto 912, NW Patriopoulo; 270.042, Art 264, Fotino; 270.203, Eto 922, S Menidi; 270.511, Art 194, Petas; 270.604, Art 196, NW Diasello; 270.727, Art 204, SO Arta; 270.968, Eto 931, N Amfilochia; 271.023, Eto 932, Amfilochia; 271.306, Lef 100, W Lefkas; 271.712, Eto 944, Plagia; 272.175, Lef 126, W Perigiali; 272.428, Lef 135, W Karya; 272.663, Lef 145, O Komilio; 272.872, Lef 150, S Hortata; 273.212, Art 214, NO Arta; 273.827, Art 238, W Mesounda; 274.102, Art 249, SW Vourgareli; 274.198, Art 252, SW Tetrakomo; 274.356, Art 258, N Ano Kalandini; 274.913, Kar 287, Pllatania; 275.359, Ioa 1053, W Votonosi

Sisymbrium orientale

268.771, Pre 273, Thesprotiko; 275.333, Tri 455, WNW Koridallos

Smilax aspera

266.768, Pre 197, N Riza; 266.781, Pre 198, N Riza

Smyrniium olusatrum

267.333, Pre 219, Kanalli; 271.662, Eto 941, SW Peratia

Smyrniium perfoliatum subsp. rotundifolium

266.317, Pre 183, ONO Ammoudia; 267.433, Pre 221, N Preveza; 267.588, Pre 230, NO Preveza; 267.595, Pre 231, SW Kassopi; 267.891, Pre 242, N Mytikas; 268.104, Eto 950, WSW Vonitsa; 270.238, Eto 923, S Menidi; 271.669, Eto 941, SW Peratia; 271.847, Lef 117, SSW Lefkas; 271.883, Lef 118, Lazarata; 272.191, Lef 127, W Nidri; 272.469, Lef 137, Karya; 272.646, Lef 144, S Hortata

Solanum decipiens

270.700, Art 203, SO Arta

Solanum elaeagnifolium

270.278, Eto 925, W Anixiatiko; 270.969, Eto 931, N Amfilochia

Solanum nigrum

266.117, Pre 175, Parga; 266.644, Pre 192, SO Loutsa; 269.347, Eto 896, Menidi; 270.204, Eto 922, S Menidi; 274.347, Art 258, N Ano Kalandini

Solenopsis laurentia

270.877, Art 209, Kommeno

Sonchus asper subsp. asper

obs., Eto 909, Floriada; obs., Pre 281, Assos; obs., Pre 260, O Louros; obs., Eto 947, SSO Preveza; obs., Eto 945, S Preveza; obs., Pre 243, SW Preveza; obs., Pre 223, Nikopolis; obs., Pre 214, SO Kastrosikia; obs., Pre 191, NW Loutsa; obs., Pre 187, NW Kanallaki; obs., Pre 167, N Ammoudia; 265.802, Pre 162, Ammoudia; 266.042, Pre

174, O Parga; 266.126, Pre 175, Parga; 266.241, Pre 179, NW Anthousa; 266.376, Pre 185, NO Loutsa; 266.759, Pre 196, SO Vrachos; 267.374, Pre 220, N Preveza; 267.629, Pre 231, SW Kassopi; 267.723, Pre 235, WSW Iouros; 267.903, Pre 242, N Mytikas; 268.153, Pre 250, NNW Louros; 269.032, Pre 281, Assos; 269.169, Pre 286, W Arta; 269.389, Eto 897, NW Menidi; 269.441, Eto 899, Komboti; 269.499, Eto 900, Komboti; 269.648, Eto 905, W Floriada; 269.899, Art 260, N Komboti; 270.438, Art 194, Petas; 270.740, Art 204, SO Arta; 270.981, Eto 931, N Amfilochia; 271.342, Lef 101, SW Tsoukalades; 271.356, Lef 102, NO Ag. Nikitas; 271.436, Lef 106, SSW Ag. Nikitas; 271.596, Lef 111, Lefkas; 271.790, Lef 114, S Lefkas; 272.561, Lef 142, N Hortata; 272.570, Lef 142, N Hortata; 272.922, Lef 151, S Hortata; 273.241, Art 216, SW Ano Kalandini; 273.681, Art 232, SO Athamani; 273.969, Art 243, SW Vourgareli; 274.203, Art 252, SW Tetrakomo; 274.341, Art 258, N Ano Kalandini; 274.748, Kar 279, SW Mouzaki; 274.808, Kar 281, SW Mouzaki; 274.914, Kar 287, Pllatania; 274.933, Kar 287, Pllatania; 275.067, Kar 292, O Argitheia

Sonchus oleraceus

265.551, The 419, S Igoumenitsa; 265.662, The 420, Plataria; 265.862, Pre 164, Ammoudia; 266.103, Pre 175, Parga; 266.301, Pre 182, W Agia; 266.667, Pre 193, W Loutsa; 267.078, Pre 210, NW Preveza; 267.798, Pre 238, Oropos; 269.108, Pre 285, NW Arta; 269.195, Art 187, W Arta; 270.180, Eto 922, S Menidi; 271.702, Eto 943, N Plagia; 272.082, Lef 124, S Lefkas; 273.362, Art 220, NO Arta; 273.415, Art 223, W Vourgareli; 275.155, Kar 295, NO Argitheia

Sonchus tenerrimus

266.327, Pre 183, ONO Ammoudia; 267.086, Pre 210, NW Preveza; 268.470, Pre 261, ONO Louros; 268.712, Pre 271, S Thesprotiko; 274.554, Kar 274, N Mouzaki

Sorghum halepense

269.480, Eto 899, Komboti; 269.932, Art 260, N Komboti; 270.486, Art 194, Petas; 271.156, Eto 937, Loutraki

Spartium junceum

obs., Eto 909, Floriada; obs., Eto 900, Komboti; obs., Pre 285, NW Arta; obs., Pre 283, N Assos; obs., Pre 281, Assos; obs., Pre 258, S Vrysoula; obs., Pre 256, Vrysoula; obs., Pre 250, NNW Louros; obs., Pre 231, SW Kassopi; obs., Pre 223, Nikopolis; obs., Pre 222, Nikopolis; obs., Pre 216, SW Zalongo; obs., Pre 212, SO Kastrosikia; obs., Pre 204, SO Skepasti; obs., Pre 191, NW Loutsa; obs., Pre 180, Anthousa; obs., Pre 167, N Ammoudia; 265.584, The 419, S Igoumenitsa; 270.002, Art 262, W Fotino; 270.522, Art 194, Petas; 271.608, Lef 112, Lefkas; 274.635, Kar 277, SW Mouzaki

Spergularia bocconeii

265.857, Pre 164, Ammoudia; 267.395, Pre 220, N Preveza; 267.937, Pre 243, SW Preveza; 268.005, Eto 945, S Preveza; 268.077, Eto 948, SSO Preveza; 268.634, Pre 268, Petra; 269.303, Art 192, NW Koronisia; 269.334, Art 193, NW Koronisia; 270.814, Art 207, NW Alykes; 270.997, Eto 932, Amfilochia; 272.051, Lef 123, S Lefkas; 272.168, Lef 126, W Perigiali

Spergularia rubra

268.692, Pre 271, S Thesprotiko; 270.588, Art 196, NW Diasello; 271.038, Eto 933, NO Amfilochia; 273.110, Lef 158, Vasiliki

Spergularia salina

265.674, The 420, Platania; 267.946, Pre 243, SW Preveza; 270.291, Eto 925, W Anixiatiko; 275.455, Pre 164, Ammoudia

Stachys acutifolia

275.245, Tri 450, W Kalambaka

Stachys annua

267.551, Pre 227, NO Preveza

Stachys cretica

265.917, Pre 166, N Ammoudia; 267.063, Pre 209, SO Myrsini; 268.142, Pre 250, NNW Louros; 268.795, Pre 274, N Thesprotiko; 268.850, Pre 277, Platania; 269.115, Pre 285, NW Arta; 269.459, Eto 899, Komboti; 269.817, Eto 911, NW Patriopoulo; 269.925, Art 260, N Komboti; 270.079, Art 266, O Fotino; 270.664, Art 200, NW Klidi; 271.070, Eto 935, NO Amfilochia; 271.091, Eto 936, SO Sparto; 271.461, Lef 107, S Ag. Nikitas; 271.678, Eto 942, SW Peratia; 271.738, Lef 114, S Lefkas; 272.012, Lef 121, W Pigadisani; 272.163, Lef 126, W Perigiali; 272.193, Lef 127, W Nidri; 272.292, Lef 131, W Drymonas; 272.573, Lef 142, N Hortata; 272.732, Lef 146, NO Komilio; 272.844, Lef 150, S Hortata; 273.238, Art 215, SW Ano Kalendini; 274.037, Art 246, SW Vourgareli; 275.226, Kar 298, NO Argitheia

Stachys germanica

265.636, The 419, S Igoumenitsa; 266.251, Pre 180, Anthousa; 266.311, Pre 183, ONO Ammoudia; 266.829, Pre 201, SO Kanallaki; 267.202, Pre 214, SO Kastrosikia; 267.471, Pre 223, Nikopolis; 267.536, Pre 226, N Preveza; 267.759, Pre 237, W Louros; 268.277, Pre 254, SSO Vrysoula; 268.524, Pre 263, S Thesprotiko; 269.057, Pre 282, N Assos; 269.589, Eto 903, O Komboti; 270.124, Art 267, O Fotino; 270.255, Eto 924, Anixiatiko; 270.469, Art 194, Petas; 270.900, Art 210, Peranthi; 273.640, Art 231, S Athamani; 273.923, Art 242, SW Vourgareli; 274.254, Art 253, SW Tetrakomo; 274.303, Art 255, SW Tetrakomo; 274.411, Art 259, N Ano Kalandini; 274.787, Kar 280, SW Mouzaki; 274.836, Kar 284, SW Mouzaki; 274.878, Kar 286, N Platania; 274.955, Kar 288, SW Platania

Stachys plumosa

266.163, Pre 177, Anthousa; 274.623, Kar 277, SW Mouzaki

Stachys recta subsp. baldaccii

273.732, Art 234, SO Athamani

Stachys recta subsp. recta

273.872, Art 239, W Mesounda; 275.064, Kar 292, O Argitheia

Stachys spinulosa

265.919, Pre 166, N Ammoudia; 266.203, Pre 178, NW Anthousa; 266.355, Pre 184, OSO Ammoudia; 266.598, Pre 191, NW Loutsa; 267.037, Pre 208, O Myrsini; 267.610, Pre 231, SW Kassopi; 267.783, Pre 237, W Louros; 267.858, Pre 241, W Louros; 268.199, Pre 251, NNW Louros; 268.314, Pre 255, SSO Vrysoula; 268.426, Pre 260, O Louros; 268.681, Pre 271, S Thesprotiko; 268.806, Pre 275, N Thesprotiko; 268.842, Pre 277, Platania; 269.317, Art 193, NW Koronisia; 269.466, Eto 899, Komboti; 270.008, Art 262, W Fotino; 270.322, Eto 926, O Anixiatiko; 270.939, Art 211, Peranthi; 271.086, Eto 936, SO Sparto; 271.322, Lef 100, W Lefkas; 271.513, Lef 108, Lefkas; 271.651, Eto 941, SW Peratia; 272.945, Lef 152, S Hortata

Stellaria cupaniana

22.328, Lef 132, SW Drymonas; 265.696, The 421, Plataria; 265.768, The 424, Syvota; 266.014, Pre 171, O Parga; 266.146, Pre 176, NW Parga; 266.844, Pre 202, SO Kanallaki; 266.904, Pre 204, SO Skepasti; 267.622, Pre 231, SW Kassopi; 267.842, Pre 240, SW Louros; 268.221, Pre 252, NNW Louros; 268.496, Pre 261, ONO Louros; 268.759, Pre 272, S Thesprotiko; 269.018, Pre 281, Assos; 269.357, Eto 896, Menidi; 269.597, Eto 903, O Komboti; 270.352, Eto 927, Loutro; 272.188, Lef 127, W Nidri; 272.794, Lef 149, S Athani; 273.280, Art 218, SW Ano Kalendini; 273.397, Art 222, W Vourgareli; 273.698, Art 233, SO Athamani; 275.459, Pre 232, Kassopi; 275.460, Art 222, W Vourgareli

Stellaria media

obs., Pre 275, N Thesprotiko; obs., Pre 256, Vrysoula; obs., Pre 254, SSO Vrysoula; 265.651, The 420, Plataria; 265.835, Pre 162, Ammoudia; 266.411, Pre 186, Kastri; 266.429, Pre 187, NW Kanallaki; 266.488, Pre 189, NO Kanallaki; 266.681, Pre 194, SO Loutsa; 266.793, Pre 198, N Riza; 267.295, Pre 217, N Nea Sinopi; 267.662, Pre 232, Kassopi; 267.808, Pre 239, SW Louros; 269.249, Art 189, N Koronisia; 270.044, Art 264, Fotino; 271.140, Eto 937, Loutraki; 271.602, Lef 111, Lefkas; 272.870, Lef 150, S Hortata; 273.775, Art 237, W Mesounda; 275.112, Kar 293, O Argithea; 275.458, Eto 947, SSO Preveza

Stellaria neglecta

268.310, Pre 255, SSO Vrysoula

Stellaria nemorum

267.416, Pre 221, N Preveza; 270.221, Eto 922, S Menidi

Stellaria pallida

267.483, Pre 223, Nikopolis; 267.907, Pre 242, N Mytikas; 268.934, Pre 279, S Assos; 269.296, Art 192, NW Koronisia; 270.142, Art 268, O Fotino; 270.806, Art 207, NW Alykes; 270.851, Art 208, NW Alykes

Stipa capensis

265.616, The 419, S Igoumenitsa; 265.753, The 423, Syvota; 265.931, Pre 167, N Ammoudia; 266.331, Pre 183, ONO Ammoudia; 266.463, Pre 188, NO Kanallaki; 266.578, Pre 191, NW Loutsa; 266.755, Pre 196, SO Vrachos; 267.030, Pre 207, N Myrsini; 267.196, Pre 214, SO Kastrosikia; 267.247, Pre 216, SW Zalongo; 267.924, Pre 242, N Mytikas; 268.136, Pre 250, NNW Louros; 268.589, Pre 266, SO Stefani;

268.687, Pre 271, S Thesprotiko; 268.807, Pre 275, N Thesprotiko; 268.859, Pre 277, Platania; 269.308, Art 192, NW Koronisia; 269.571, Eto 902, O Komboti; 270.456, Art 194, Petas; 271.014, Eto 932, Amfilochia; 271.065, Eto 935, NO Amfilochia; 271.100, Eto 936, SO Sparto; 271.291, Lef 100, W Lefkas; 271.783, Lef 114, S Lefkas; 272.381, Lef 134, SO Exanthia; 272.766, Lef 147, Komilio; 272.812, Lef 149, S Athani; 274.332, Art 256, SW Tetrakomo

Symphytum bulbosum

268.311, Pre 255, SSO Vrysoula; 269.016, Pre 281, Assos; 269.843, Eto 911, NW Patriopoulo; 272.508, Lef 139, NO Hortata; 273.707, Art 233, SO Athamani; 273.894, Art 240, W Mesounda

Symphytum ottomanum

270.350, Eto 927, Loutro

Tamarix dalmatica

267.728, Pre 235, WSW Iouros

Tamarix tetrandra

266.735, Pre 196, SO Vrachos

Tamus communis

266.087, Pre 175, Parga; 270.056, Art 265, Fotino

Taraxacum

273.855, Art 238, W Mesounda; 273.856, Art 238, W Mesounda; 273.857, Art 238, W Mesounda; 274.161, Art 251, SW Vourgareli; 275.105, Kar 293, O Argitheia; 275.106, Kar 293, O Argitheia

Tetragonolobus purpureus

266.048, Pre 174, O Parga; 271.473, Lef 108, Lefkas; 272.921, Lef 151, S Hortata

Teucrium chamaedrys

274.740, Kar 279, SW Mouzaki

Theligonum cynocrambe

266.086, Pre 175, Parga; 266.212, Pre 178, NW Anthousa; 266.841, Pre 202, SO Kanallaki; 267.518, Pre 224, NO Nikopolis; 267.673, Pre 232, Kassopi; 268.196, Pre 251, NNW Louros; 268.368, Pre 258, S Vrysoula; 268.887, Pre 277, Platania; 269.005, Pre 281, Assos; 269.875, Eto 912, NW Patriopoulo; 269.995, Art 261, N Komboti; 270.237, Eto 923, S Menidi; 270.424, Eto 930, O Loutro; 270.628, Art 197, W Diasello; 271.188, Eto 938, SO Drymos; 271.391, Lef 103, NO Ag. Nikitas; 271.733, Lef 113, Tsoukalades; 271.960, Lef 119, SW Pigadisani; 272.329, Lef 132, SW Drymonas; 272.421, Lef 135, W Karya; 272.681, Lef 145, O Komilio; 273.225, Art 215, SW Ano Kalendini; 273.561, Art 228, N Anemorrachi

Thesium humile

267.346, Pre 219, Kanalli

Thymbra capitata

271.431, Lef 105, SSW Ag. Nikitas; 273.071, Lef 156, SO Ag. Petro; 275.421, Lef 101, SW Tsoukalades

Thymus comptus

268.305, Pre 255, SSO Vrysoula

Thymus longicaulis

274.055, Art 247, SW Vourgareli

Thymus longicaulis subsp. chaubardii

268.982, Pre 281, Assos; 269.801, Eto 910, O Floriada; 273.389, Art 221, W Vourgareli

Thymus longicaulis subsp. longicaulis

269.820, Eto 911, NW Patriopoulo; 270.031, Art 263, W Fotino; 273.617, Art 229, N Anemorrachi; 273.659, Art 231, S Athamani; 273.801, Art 237, W Mesounda; 274.236, Art 253, SW Tetrakomo; 274.390, Art 259, N Ano Kalandini; 275.096, Kar 293, O Argithea; 275.344, Ioa 1052, WSW Metsovo

Thymus teucrioides

275.275, Tri 451, SO Orthovouni; 275.311, Tri 453, OSO Trigonas

Tolpis virgata

274.662, Kar 278, SW Mouzaki

Tordylium apulum

obs., Eto 909, Floriada; obs., Eto 902, O Komboti; obs., Pre 275, N Thesprotiko; obs., Pre 258, S Vrysoula; obs., Pre 256, Vrysoula; obs., Pre 254, SSO Vrysoula; obs., Pre 241, W Louros; obs., Pre 237, W Louros; obs., Pre 231, SW Kassopi; obs., Pre 224, NO Nikopolis; obs., Pre 223, Nikopolis; obs., Pre 207, N Myrsini; obs., Pre 167, N Ammoudia; 265.589, The 419, S Igoumenitsa; 265.621, The 419, S Igoumenitsa; 265.746, The 423, Syvota; 265.899, Pre 166, N Ammoudia; 266.154, Pre 176, NW Parga; 266.229, Pre 178, NW Anthousa; 266.315, Pre 183, ONO Ammoudia; 266.373, Pre 185, NO Loutsa; 266.511, Pre 189, NO Kanallaki; 266.613, Pre 191, NW Loutsa; 266.900, Pre 204, SO Skepasti; 267.204, Pre 214, SO Kastrosikia; 267.246, Pre 216, SW Zalongo; 268.130, Pre 250, NNW Louros; 268.442, Pre 260, O Louros; 268.680, Pre 271, S Thesprotiko; 268.884, Pre 277, Platania; 268.970, Pre 281, Assos; 269.341, Art 193, NW Koronisia; 269.683, Eto 906, W Floriada; 269.685, Eto 906, W Floriada; 269.860, Eto 912, NW Patriopoulo; 269.991, Art 261, N Komboti; 270.107, Art 267, O Fotino; 270.545, Art 195, NW Diasello; 271.956, Lef 119, SW Pigadisani; 272.335, Lef 132, SW Drymonas; 272.664, Lef 145, O Komilio; 273.217, Art 215, SW Ano Kalandini; 273.324, Art 219, NO Arta; 273.413, Art 223, W Vourgareli; 273.545, Art 228, N Anemorrachi; 273.641, Art 231, S Athamani; 273.972, Art 243, SW Vourgareli; 274.200, Art 252, SW Tetrakomo; 274.434, Art 259, N Ano Kalandini; 274.765, Kar 280, SW Mouzaki; 274.869, Kar 286, N Platania

Tordylium maximum

274.450, Tri 447, Pyli; 274.923, Kar 287, Pllatania

Tordylium officinale

265.707, The 422, Platania; 266.351, Pre 184, OSO Ammoudia; 266.497, Pre 189, NO Kanallaki; 267.056, Pre 209, SO Myrsini; 268.106, Eto 950, WSW Vonitsa; 268.593, Pre 266, SO Stefani; 268.962, Pre 280, S Assos; 269.458, Eto 899, Komboti; 270.070, Art 265, Fotino; 270.482, Art 194, Petas; 270.592, Art 196, NW Diasello; 270.904, Art 210, Peranthi; 271.002, Eto 932, Amfilochia; 271.043, Eto 934, NO Amfilochia; 271.102, Eto 936, SO Sparto; 271.296, Lef 100, W Lefkas; 271.564, Lef 110, Lefkas; 271.579, Lef 111, Lefkas; 271.641, Eto 940, Lefkas; 272.061, Lef 123, S Lefkas; 272.827, Lef 149, S Athani; 272.868, Lef 150, S Hortata; 274.354, Art 258, N Ano Kalandini

Torilis africana

265.553, The 419, S Igoumenitsa; 266.084, Pre 175, Parga; 266.835, Pre 201, SO Kanallaki; 267.199, Pre 214, SO Kastrosikia; 267.851, Pre 241, W Louros; 268.607, Pre 267, SO Stefani; 269.318, Art 193, NW Koronisia; 269.393, Eto 897, NW Menidi; 269.596, Eto 903, O Komboti; 269.673, Eto 906, W Floriada; 270.403, Eto 930, O Loutro; 271.081, Eto 935, NO Amfilochia; 271.119, Eto 936, SO Sparto; 271.285, Lef 99, N Lefkas; 271.757, Lef 114, S Lefkas; 271.888, Lef 118, Lazarata; 272.157, Lef 126, W Perigiali; 272.245, Lef 128, WNW Nidri; 272.343, Lef 133, SW Drymonas; 272.780, Lef 148, S Dragano; 272.917, Lef 151, S Hortata; 272.934, Lef 151, S Hortata; 273.090, Lef 157, N Vasiliki; 273.584, Art 228, N Anemorrachi; 274.056, Art 247, SW Vourgareli; 274.307, Art 255, SW Tetrakomo; 274.612, Kar 276, SW Mouzaki; 274.694, Kar 278, SW Mouzaki; 274.749, Kar 279, SW Mouzaki; 274.859, Kar 286, N Platania; 274.941, Kar 287, Pllatania; 275.257, Tri 450, W Kalambaka; 275.291, Tri 452, NW Orthovouni

Torilis arvensis subsp. neglecta

271.695, Eto 943, N Plagia

Torilis arvensis subsp. recta

270.235, Eto 923, S Menidi

Torilis leptophylla

266.144, Pre 176, NW Parga; 266.842, Pre 202, SO Kanallaki; 267.367, Pre 220, N Preveza; 267.902, Pre 242, N Mytikas; 269.591, Eto 903, O Komboti; 274.863, Kar 286, N Platania; 274.973, Kar 288, SW Platania

Torilis nodosa

266.505, Pre 189, NO Kanallaki; 267.592, Pre 230, NO Preveza; 267.785, Pre 237, W Louros; 268.043, Eto 947, SSO Preveza; 268.781, Pre 273, Thesprotiko; 268.833, Pre 276, N Thesprotiko; 269.246, Art 189, N Koronisia; 269.283, Art 191, N Koronisia; 269.703, Eto 907, W Floriada; 269.812, Eto 910, O Floriada; 270.253, Eto 924, Anixiatiko; 270.863, Art 208, NW Alykes; 270.995, Eto 932, Amfilochia; 272.684, Lef 145, O Komilio; 272.795, Lef 149, S Athani; 272.894, Lef 150, S Hortata; 273.975, Art 243, SW Vourgareli; 274.041, Art 246, SW Vourgareli; 274.162, Art 251, SW Vourgareli; 274.170, Art 251, SW Vourgareli; 275.297, Tri 452, NW Orthovouni

Torilis pseudonodosa

265.853, Pre 163, Ammoudia; 266.918, Pre 204, SO Skepasti; 267.747, Pre 235, WSW Louros; 267.899, Pre 242, N Mytikas; 268.440, Pre 260, O Louros; 268.611, Pre 267, SO Stefani; 268.639, Pre 268, Petra; 268.969, Pre 281, Assos; 269.055, Pre 282, N Assos; 269.286, Art 191, N Koronisia; 269.533, Eto 901, SO Komboti; 270.081, Art 266, O Fotino; 270.155, Art 268, O Fotino; 270.404, Eto 930, O Loutro; 270.496, Art 194, Petas; 270.777, Art 205, SO Arta; 270.897, Art 210, Peranthi; 271.080, Eto 935, NO Amfilochia; 271.153, Eto 937, Loutraki; 271.612, Eto 940, Lefkas; 272.184, Lef 127, W Nidri; 272.186, Lef 127, W Nidri; 273.236, Art 215, SW Ano Kalandini

Tragopogon balcanicus

274.430, Art 259, N Ano Kalandini; 275.063, Kar 292, O Argitheia

Tragopogon hybridus

266.626, Pre 191, NW Loutsa; 272.565, Lef 142, N Hortata

Tragopogon porrifolius

obs., Pre 187, NW Kanallaki; obs., Pre 185, NO Loutsa; 266.325, Pre 183, ONO Ammoudia; 266.548, Pre 190, NO Kanallaki; 266.602, Pre 191, NW Loutsa; 266.845, Pre 202, SO Kanallaki; 267.452, Pre 222, Nikopolis; 267.598, Pre 231, SW Kassopi; 268.482, Pre 261, ONO Louros; 268.874, Pre 277, Platania; 269.125, Pre 285, NW Arta; 269.503, Eto 900, Komboti; 269.615, Eto 904, W Floriada; 269.916, Art 260, N Komboti; 270.470, Art 194, Petas; 270.989, Eto 931, N Amfilochia; 271.259, Lef 99, N Lefkas; 271.611, Lef 112, Lefkas; 271.750, Lef 114, S Lefkas; 271.891, Lef 118, Lazarata; 272.320, Lef 132, SW Drymonas; 272.401, Lef 134, SO Exanthia; 272.964, Lef 152, S Hortata; 273.153, Art 213, NO Arta; 273.461, Art 225, O Kypseli; 274.019, Art 245, SW Vourgareli; 274.367, Art 258, N Ano Kalandini; 274.709, Kar 279, SW Mouzaki

Tragopogon pratensis subsp. pratensis

267.512, Pre 224, NO Nikopolis; 268.034, Eto 947, SSO Preveza; 268.633, Pre 268, Petra; 269.161, Pre 286, W arta; 273.759, Art 236, W Mesounda; 274.248, Art 253, SW Tetrakomo; 274.861, Kar 286, N Platania; 274.989, Kar 289, SW Platania; 275.143, Kar 294, O Argitheia

Tragopogon samaritani

271.373, Lef 103, NO Ag. Nikitas; 274.022, Art 245, SW Vourgareli; 274.796, Kar 280, SW Mouzaki; 275.039, Kar 291, SW Platania

Tragus racemosus

274.705, Kar 278, SW Mouzaki

Trifolium angustifolium

265.536, The 419, S Igoumenitsa; 265.774, The 424, Syvota; 266.688, Pre 194, SO Loutsa; 267.853, Pre 241, W Louros; 267.997, Eto 945, S Preveza; 268.094, Eto 949, WSW Vonitsa; 269.305, Art 192, NW Koronisia; 269.504, Eto 900, Komboti; 269.516, Eto 900, Komboti; 269.679, Eto 906, W Floriada; 269.969, Art 261, N Komboti; 270.306, Eto 925, W Anixiatiko; 270.396, Eto 930, O Loutro; 270.447, Art 194, Petas;

270.673, Art 201, NW Klidi; 271.203, Eto 939, NW Drymos; 271.218, Lef 099, W Lefkas; 271.423, Lef 105, SSW Ag. Nikitas; 271.552, Lef 110, Lefkas; 271.827, Lef 116, SSW Lefkas; 271.987, Lef 120, W Pigadisani; 271.989, Lef 120, W Pigadisani; 272.103, Lef 125, S Lygia; 272.226, Lef 128, WNW Nidri; 272.266, Lef 129, NNW Nidri; 272.557, Lef 142, N Hortata; 272.728, Lef 146, NO Komilio; 272.821, Lef 149, S Athani; 272.933, Lef 151, S Hortata; 273.074, Lef 156, SO Ag. Petro; 273.170, Art 213, NO Arta; 273.218, Art 215, SW Ano Kalendini; 273.338, Art 219, NO Arta; 273.508, Art 227, N Anemorrachi; 274.025, Art 246, SW Vourgareli; 274.115, Art 249, SW Vourgareli; 274.169, Art 251, SW Vourgareli; 274.216, Art 252, SW Tetrakomo; 274.530, Tri 449, O Pyli; 274.605, Kar 276, SW Mouzaki; 274.673, Kar 278, SW Mouzaki; 275.266, Tri 450, W Kalambaka; 275.383, Eto 939, NW Drymos

Trifolium arvense

267.925, Pre 242, N Mytikas; 268.084, Eto 949, WSW Vonitsa; 269.582, Eto 903, O Komboti; 269.618, Eto 904, W Floriada; 269.942, Art 260, N Komboti; 270.444, Art 194, Petas; 272.260, Lef 129, NNW Nidri; 273.335, Art 219, NO Arta; 274.060, Art 247, SW Vourgareli; 274.269, Art 254, SW Tetrakomo; 274.932, Kar 287, Platanina; 275.005, Kar 289, SW Platanina; 275.135, Kar 294, O Argitheia; 275.265, Tri 450, W Kalambaka

Trifolium aureum

268.244, Pre 253, NNW Louros; 271.771, Lef 114, S Lefkas

Trifolium campestre

obs., Pre 281, Assos; obs., Pre 275, N Thesprotiko; obs., Pre 259, Vrysoula; obs., Pre 254, SSO Vrysoula; obs., Eto 950, WSW Vonitsa; obs., Eto 947, SSO Preveza; obs., Eto 945, S Preveza; obs., Pre 243, SW Preveza; obs., Pre 237, W Louros; obs., Pre 228, NO Preveza; obs., Pre 206, SO Skepasti; obs., Pre 191, NW Loutsa; obs., Pre 183, ONO Ammoudia; obs., Pre 167, N Ammoudia; obs., Pre 162, Ammoudia; 265.557, The 419, S Igoumenitsa; 265.725, The 423, Syvota; 265.981, Pre 169, O Parga; 266.249, Pre 180, Anthousa; 266.333, Pre 183, ONO Ammoudia; 266.472, Pre 188, NO Kanallaki; 266.620, Pre 191, NW Loutsa; 266.780, Pre 198, N Riza; 266.806, Pre 199, W Riza; 267.109, Pre 210, NW Preveza; 267.362, Pre 220, N Preveza; 267.689, Pre 232, Kassopi; 267.725, Pre 235, WSW Louros; 267.895, Pre 242, N Mytikas; 268.457, Pre 260, O Louros; 268.743, Pre 272, S Thesprotiko; 268.930, Pre 279, S Assos; 269.059, Pre 282, N Assos; 269.256, Art 189, N Koronisia; 269.440, Eto 899, Komboti; 269.612, Eto 904, W Floriada; 269.917, Art 260, N Komboti; 270.170, Eto 922, S Menidi; 270.505, Art 194, Petas; 270.746, Art 204, SO Arta; 271.007, Eto 932, Amfilochia; 271.063, Eto 935, NO Amfilochia; 271.210, Eto 939, NW Drymos; 271.270, Lef 099, W Lefkas; 271.352, Lef 101, SW Tsoukalades; 271.631, Eto 940, Lefkas; 271.705, Eto 944, Plagia; 271.805, Lef 115, S Lefkas; 271.909, Lef 118, Lazarata; 272.123, Lef 125, S Lygia; 272.203, Lef 127, W Nidri; 272.400, Lef 134, SO Exanthia; 272.651, Lef 144, S Hortata; 272.867, Lef 150, S Hortata; 273.062, Lef 156, SO Ag. Petro; 273.134, Art 213, NO Arta; 273.315, Art 219, NO Arta; 273.552, Art 228, N Anemorrachi; 273.811, Art 237, W Mesounda; 274.001, Art 245, SW Vourgareli; 274.360, Art 258, N Ano Kalandini; 274.420, Art 259, N Ano Kalandini; 274.660, Kar 278, SW Mouzaki; 274.879, Kar 286, N Platanina; 275.098, Kar 293, O Argitheia; 275.189, Kar 297, NO Argitheia

Trifolium cherleri

obs., Eto 909, Floriada; 265.592, The 419, S Igoumenitsa; 266.664, Pre 193, W Loutsas; 266.995, Pre 206, SO Skepasti; 267.093, Pre 210, NW Preveza; 267.181, Pre 213, SO Kastrosikia; 267.922, Pre 242, N Mytikas; 268.083, Eto 949, WSW Vonitsa; 268.400, Pre 259, Vrysoula; 269.564, Eto 902, O Komboti; 269.906, Art 260, N Komboti; 270.193, Eto 922, S Menidi; 270.490, Art 194, Petas; 272.259, Lef 129, NNW Nidri; 272.492, Lef 138, W Enklouvi; 272.701, Lef 145, O Komilio; 272.999, Lef 153, S Manasi; 273.135, Art 213, NO Arta; 273.346, Art 219, NO Arta; 273.511, Art 227, N Anemorrachi; 273.540, Art 228, N Anemorrachi; 274.116, Art 249, SW Vourgareli; 274.128, Art 250, SW Vourgareli; 274.299, Art 255, SW Tetrakomo; 274.362, Art 258, N Ano Kalandini; 274.682, Kar 278, SW Mouzaki; 274.785, Kar 280, SW Mouzaki; 275.248, Tri 450, W Kalambaka

Trifolium dalmaticum

265.609, The 419, S Igoumenitsa; 265.720, The 423, Syvota; 265.910, Pre 166, N Ammoudia; 265.972, Pre 169, O Parga; 266.178, Pre 178, NW Anthousa; 266.309, Pre 183, ONO Ammoudia; 266.526, Pre 190, NO Kanallaki; 266.687, Pre 194, SO Loutsas; 266.704, Pre 194, SO Loutsas; 266.831, Pre 201, SO Kanallaki; 266.939, Pre 204, SO Skepasti; 267.243, Pre 216, SW Zalongo; 267.597, Pre 231, SW Kassopi; 267.766, Pre 237, W Louros; 268.139, Pre 250, NNW Louros; 268.169, Pre 250, NNW Louros; 268.329, Pre 256, Vrysoula; 268.406, Pre 259, Vrysoula; 268.435, Pre 260, O Louros; 268.515, Pre 262, S Thesprotiko; 268.683, Pre 271, S Thesprotiko; 268.816, Pre 275, N Thesprotiko; 268.851, Pre 277, Platania; 269.043, Pre 282, N Assos; 269.456, Eto 899, Komboti; 269.515, Eto 900, Komboti; 269.610, Eto 904, W Floriada; 269.632, Eto 904, W Floriada; 269.780, Eto 909, Floriada; 269.876, Eto 912, NW Patriopoulo; 269.915, Art 260, N Komboti; 270.013, Art 262, W Fotino; 270.138, Art 267, O Fotino; 270.158, Art 268, O Fotino; 270.369, Eto 928, O Loutro; 270.416, Eto 930, O Loutro; 270.462, Art 194, Petas; 270.572, Art 195, NW Diasello; 270.893, Art 210, Peranthi; 271.024, Eto 932, Amfilochia; 271.074, Eto 935, NO Amfilochia; 271.112, Eto 936, SO Sparto; 271.784, Lef 114, S Lefkas; 271.889, Lef 118, Lazarata; 272.100, Lef 125, S Lygia; 272.109, Lef 125, S Lygia; 272.252, Lef 129, NNW Nidri; 272.378, Lef 134, SO Exanthia; 272.435, Lef 135, W Karya; 272.626, Lef 144, S Hortata; 272.705, Lef 145, O Komilio; 272.861, Lef 150, S Hortata; 272.952, Lef 152, S Hortata; 273.190, Art 214, NO Arta; 273.235, Art 215, SW Ano Kalandini; 273.317, Art 219, NO Arta; 273.436, Art 224, O Vourgareli; 273.549, Art 228, N Anemorrachi; 273.951, Art 243, SW Vourgareli; 274.026, Art 246, SW Vourgareli; 274.064, Art 247, SW Vourgareli; 274.150, Art 251, SW Vourgareli; 274.270, Art 254, SW Tetrakomo; 274.363, Art 258, N Ano Kalandini; 274.577, Kar 275, S Mouzaki; 274.593, Kar 275, S Mouzaki; 274.788, Kar 280, SW Mouzaki; 274.964, Kar 288, SW Platania; 275.222, Kar 298, NO Argitheia; 275.471, Art 224, O Vourgareli

Trifolium echinatum

270.164, Art 268, O Fotino; 274.645, Kar 278, SW Mouzaki; 275.255, Tri 450, W Kalambaka; 275.476, Tri 450, W Kalambaka

Trifolium glomeratum

274.502, Tri 448, Pyli; 274.967, Kar 288, SW Platania

Trifolium grandiflorum

274.805, Kar 281, SW Mouzaki; 274.888, Kar 286, N Platania

Trifolium hirtum

271.274, Lef 99, N Lefkas; 273.195, Art 214, NO Arta; 274.159, Art 251, SW Vourgareli; 274.333, Art 257, NO Ano Kalandini; 274.425, Art 259, N Ano Kalandini; 275.288, Tri 452, NW Orthovouni

Trifolium incarnatum subsp. incarnatum

266.553, Pre 190, NO Kanallaki

Trifolium infamia-ponertii

265.791, Pre 162, Ammoudia; 265.948, Pre 168, N Ammoudia; 268.097, Eto 949, WSW Vonitsa; 270.685, Art 201, NW Klidi; 271.013, Eto 932, Amfilochia; 271.325, Lef 101, SW Tsoukalades; 271.749, Lef 114, S Lefkas; 272.081, Lef 124, S Lefkas; 272.231, Lef 128, WNW Nidri; 272.961, Lef 152, S Hortata; 273.059, Lef 156, SO Ag. Petro; 275.384, Art 228, N Anemorrachi

Trifolium lappaceum

266.066, Pre 174, O Parga; 266.529, Pre 190, NO Kanallaki; 266.653, Pre 192, SO Loutsa; 267.741, Pre 235, WSW Iouros; 268.261, Pre 254, SSO Vrysoula; 269.177, Pre 286, W Arta; 269.262, Art 190, N Koronisia; 269.275, Art 191, N Koronisia; 270.305, Eto 925, W Anixiatiko; 270.789, Art 206, Alykes; 270.985, Eto 931, N Amfilochia; 271.205, Eto 939, NW Drymos; 271.362, Lef 102, NO Ag. Nikitas; 271.463, Lef 107, S Ag. Nikitas; 271.858, Lef 117, SSW Lefkas; 272.111, Lef 125, S Lygia; 272.237, Lef 128, WNW Nidri; 272.257, Lef 129, NNW Nidri; 273.026, Lef 155, SO Nikolis; 273.329, Art 219, NO Arta; 273.337, Art 219, NO Arta; 274.498, Tri 448, Pyli; 274.758, Kar 279, SW Mouzaki; 275.448, Art 219, NO Arta

Trifolium leucanthum

266.068, Pre 174, O Parga; 269.555, Eto 901, SO Komboti

Trifolium lucanicum

265.855, Pre 164, Ammoudia; 266.742, Pre 196, SO Vrachos; 267.114, Pre 210, NW Preveza; 269.750, Eto 908, W Floriada; 269.787, Eto 910, O Floriada; 270.832, Art 207, NW Alykes; 271.985, Lef 120, W Pigadisani; 273.248, Art 216, SW Ano Kalandini; 274.689, Kar 278, SW Mouzaki; 274.852, Kar 286, N Platania; 275.058, Kar 291, SW Platania

Trifolium medium subsp. balcanicum

273.409, Art 222, W Vourgareli

Trifolium nigrescens

obs., Eto 901, SO Komboti; obs., Pre 275, N Thesprotiko; obs., Pre 258, S Vrysoula; obs., Pre 256, Vrysoula; obs., Pre 254, SSO Vrysoula; obs., Eto 950, WSW Vonitsa; obs., Eto 947, SSO Preveza; obs., Eto 945, S Preveza; obs., Pre 243, SW Preveza; obs., Pre 240, SW Louros; obs., Pre 237, W Louros; obs., Pre 227, NO Preveza; obs., Pre 207, N Myrsini; obs., Pre 185, NO Loutsa; obs., Pre 183, ONO Ammoudia; obs., Pre 167, N Ammoudia; obs., Pre 162, Ammoudia; 265.538, The 419, S Igoumenitsa; 265.726, The 423, Syvota; 266.168, Pre 177, Anthousa; 266.475, Pre 188, NO Kanallaki;

266.607, Pre 191, NW Loutsa; 266.745, Pre 196, SO Vrachos; 266.919, Pre 204, SO Skepasti; 267.157, Pre 212, SO Kastrosikia; 267.285, Pre 217, N Nea Sinopi; 267.407, Pre 220, N Preveza; 267.740, Pre 235, WSW Louros; 267.877, Pre 242, N Mytikas; 268.179, Pre 250, NNW Louros; 268.447, Pre 260, O Louros; 268.703, Pre 271, S Thesprotiko; 268.895, Pre 277, Platania; 268.977, Pre 281, Assos; 269.063, Pre 282, N Assos; 269.139, Pre 285, NW Arta; 269.221, Art 189, N Koronisia; 269.312, Art 192, NW Koronisia; 269.350, Eto 896, Menidi; 270.159, Art 268, O Fotino; 270.228, Eto 923, S Menidi; 270.380, Eto 929, O Loutro; 270.437, Art 194, Petas; 270.725, Art 204, SO Arta; 270.820, Art 207, NW Alykes; 270.872, Art 209, Kommeno; 270.958, Eto 931, N Amfilochia; 271.173, Eto 938, SO Drymos; 271.358, Lef 102, NO Ag. Nikitas; 271.658, Eto 941, SW Peratia; 272.022, Lef 122, S Lefkas; 272.172, Lef 126, W Perigiali; 272.436, Lef 135, W Karya; 272.515, Lef 139, NO Hortata; 272.688, Lef 145, O Komilio; 272.892, Lef 150, S Hortata; 273.373, Art 220, NO Arta; 273.711, Art 233, SO Athamani; 273.867, Art 239, W Mesounda; 274.098, Art 248, SW Vourgareli; 274.298, Art 255, SW Tetrakomo; 274.442, Art 259, N Ano Kalandini; 274.477, Tri 447, Pyli; 274.937, Kar 287, Pllatania; 275.121, Kar 294, O Argitheia; 275.190, Kar 297, NO Argitheia

Trifolium ochroleucon

266.392, Pre 185, NO Loutsa; 274.600, Kar 276, SW Mouzaki; 274.712, Kar 279, SW Mouzaki

Trifolium pallidum

265.771, The 424, Syvota; 267.806, Pre 239, SW Louros; 271.184, Eto 938, SO Drymos; 271.267, Lef 99, N Lefkas; 271.507, Lef 108, Lefkas; 271.683, Eto 942, SW Peratia; 271.813, Lef 115, S Lefkas; 271.937, Lef 118, Lazarata; 272.031, Lef 122, S Lefkas; 272.137, Lef 125, S Lygia; 272.199, Lef 127, W Nidri; 272.909, Lef 151, S Hortata; 273.015, Lef 154, SO Nikolis; 273.055, Lef 156, SO Ag. Petro; 274.467, Tri 447, Pyli; 274.571, Kar 275, S Mouzaki; 274.730, Kar 279, SW Mouzaki

Trifolium pannonicum

268.081, Eto 949, WSW Vonitsa

Trifolium patens

267.123, Pre 210, NW Preveza; 267.302, Pre 217, N Nea Sinopi; 267.506, Pre 224, NO Nikopolis; 267.811, Pre 239, SW Louros; 267.824, Pre 240, SW Louros; 268.021, Eto 946, S Preveza; 268.046, Eto 947, SSO Preveza; 268.533, Pre 263, S Thesprotiko; 269.689, Eto 906, W Floriada; 270.275, Eto 924, Anixiatiko; 270.758, Art 205, SO Arta; 270.874, Art 209, Kommeno; 270.947, Art 212, SW Peranthi; 271.508, Lef 108, Lefkas; 273.005, Lef 153, S Manasi; 275.449, Pre 224, NO Nikopolis

Trifolium patulum

274.529, Tri 449, O Pyli; 275.059, Kar 291, SW Platania

Trifolium physodes

266.217, Pre 178, NW Anthousa; 266.605, Pre 191, NW Loutsa; 266.951, Pre 205, SO Skepasti; 267.033, Pre 207, N Myrsini; 267.248, Pre 216, SW Zalongo; 267.684, Pre 232, Kassopi; 268.339, Pre 257, S Vrysoula; 268.358, Pre 258, S Vrysoula; 268.390, Pre 259, Vrysoula; 268.974, Pre 281, Assos; 269.080, Pre 283, N Assos; 269.733, Eto

908, W Floriada; 269.870, Eto 912, NW Patriopoulo; 270.515, Art 194, Petas; 270.550, Art 195, NW Diasello; 272.274, Lef 130, SO Karya; 272.455, Lef 136, SW Karya; 272.691, Lef 145, O Komilio; 272.969, Lef 152, S Hortata; 273.394, Art 222, W Vourgareli; 273.651, Art 231, S Athamani; 275.019, Kar 290, SW Platania; 275.093, Kar 293, O Argithea; 275.183, Kar 296, NO Argithea; 275.188, Kar 297, NO Argithea

Trifolium pignanii

269.713, Eto 908, W Floriada; 269.827, Eto 911, NW Patriopoulo; 270.576, Art 195, NW Diasello; 273.405, Art 222, W Vourgareli; 273.673, Art 231, S Athamani; 273.798, Art 237, W Mesounda; 274.277, Art 254, SW Tetrakomo; 274.993, Kar 289, SW Platania; 275.341, Ioa 1052, WSW Metsovo

Trifolium pratense

273.438, Art 224, O Vourgareli; 273.791, Art 237, W Mesounda; 273.879, Art 239, W Mesounda; 274.633, Kar 277, SW Mouzaki

Trifolium purpureum

268.070, Eto 948, SSO Preveza; 270.171, Eto 922, S Menidi

Trifolium repens

obs., Pre 285, NW Arta; obs., Pre 281, Assos; obs., Pre 254, SSO Vrysoula; obs., Pre 243, SW Preveza; obs., Pre 240, SW Louros; obs., Pre 237, W Louros; obs., Pre 227, NO Preveza; obs., Pre 222, Nikopolis; obs., Pre 162, Ammoudia; 265.673, The 420, Platania; 266.385, Pre 185, NO Loutsa; 267.171, Pre 212, SO Kastrosikia; 267.748, Pre 235, WSW Louros; 268.465, Pre 261, ONO Louros; 268.723, Pre 271, S Thesprotiko; 269.062, Pre 282, N Assos; 269.244, Art 189, N Koronisia; 269.694, Eto 907, W Floriada; 269.774, Eto 909, Floriada; 270.025, Art 263, W Fotino; 270.586, Art 196, NW Diasello; 270.864, Art 208, NW Alykes; 273.249, Art 216, SW Ano Kalendini; 273.546, Art 228, N Anemorrachi; 273.675, Art 231, S Athamani; 273.837, Art 238, W Mesounda; 273.914, Art 242, SW Vourgareli; 274.020, Art 245, SW Vourgareli; 274.226, Art 252, SW Tetrakomo; 274.893, Kar 286, N Platania; 275.124, Kar 294, O Argithea; 275.360, Ioa 1053, W Votonosi; 275.385, Pre 269, S Petra

Trifolium resupinatum

obs., Eto 901, SO Komboti; obs., Pre 275, N Thesprotiko; obs., Pre 267, SO Stefani; obs., Pre 259, Vrysoula; obs., Pre 258, S Vrysoula; obs., Pre 254, SSO Vrysoula; obs., Eto 948, SSO Preveza; obs., Eto 947, SSO Preveza; obs., Pre 243, SW Preveza; obs., Pre 240, SW Louros; obs., Pre 237, W Louros; obs., Pre 227, NO Preveza; obs., Pre 223, Nikopolis; obs., Pre 222, Nikopolis; obs., Pre 191, NW Loutsa; obs., Pre 185, NO Loutsa; obs., Pre 167, N Ammoudia; 272.850, Lef 150, S Hortata

Trifolium resupinatum subsp. resupinatum

265.556, The 419, S Igoumenitsa; 265.730, The 423, Syvota; 265.845, Pre 163, Ammoudia; 266.166, Pre 177, Anthousa; 266.338, Pre 183, ONO Ammoudia; 266.464, Pre 188, NO Kanallaki; 266.622, Pre 191, NW Loutsa; 266.751, Pre 196, SO Vrachos; 267.009, Pre 207, N Myrsini; 267.124, Pre 210, NW Preveza; 267.272, Pre 217, N Nea Sinopi; 267.394, Pre 220, N Preveza; 267.724, Pre 235, WSW Louros; 268.091, Eto 949, WSW Vonitsa; 268.156, Pre 250, NNW Louros; 268.349, Pre 257, S Vrysoula;

268.433, Pre 260, O Louros; 268.722, Pre 271, S Thesprotiko; 268.917, Pre 278, SO Nikolitsa; 269.058, Pre 282, N Assos; 269.245, Art 189, N Koronisia; 269.667, Eto 906, W Floriada; 270.125, Art 267, O Fotino; 270.307, Eto 925, W Anixiatiko; 270.765, Art 205, SO Arta; 270.876, Art 209, Kommeno; 270.964, Eto 931, N Amfilochia; 271.201, Eto 939, NW Drymos; 271.506, Lef 108, Lefkas; 271.690, Eto 942, SW Peratia; 271.816, Lef 115, S Lefkas; 272.146, Lef 126, W Perigiali; 272.529, Lef 140, NO Hortata; 272.549, Lef 142, N Hortata; 272.689, Lef 145, O Komilio; 273.509, Art 227, N Anemorrachi; 273.726, Art 234, SO Athamani; 274.080, Art 247, SW Vourgareli; 274.323, Art 256, SW Tetrakomo; 274.512, Tri 448, Pyli; 274.791, Kar 280, SW Mouzaki

Trifolium scabrum

265.602, The 419, S Igoumenitsa; 265.727, The 423, Syvota; 266.368, Pre 185, NO Loutsa; 266.812, Pre 199, W Riza; 267.224, Pre 215, Archangelo; 267.989, Eto 945, S Preveza; 268.155, Pre 250, NNW Louros; 268.317, Pre 255, SSO Vrysoula; 268.541, Pre 263, S Thesprotiko; 268.961, Pre 280, S Assos; 269.507, Eto 900, Komboti; 271.323, Lef 101, SW Tsoukalades; 271.411, Lef 104, Paralia Kathisma; 271.523, Lef 109, Lefkas; 271.583, Lef 111, Lefkas; 272.049, Lef 123, S Lefkas; 272.377, Lef 134, SO Exanthia; 272.489, Lef 138, W Enklouvi; 272.648, Lef 144, S Hortata; 272.741, Lef 146, NO Komilio; 272.953, Lef 152, S Hortata; 272.983, Lef 152, S Hortata; 273.629, Art 230, N Anemorrachi; 274.085, Art 248, SW Vourgareli; 274.399, Art 259, N Ano Kalandini; 274.475, Tri 447, Pyli; 274.661, Kar 278, SW Mouzaki; 275.270, Tri 450, W Kalambaka; 275.447, Lef 120, W Pigadisani

Trifolium squamosum

270.292, Eto 925, W Anixiatiko

Trifolium stellatum

obs., Pre 280, S Assos; obs., Pre 205, SO Skepasti; obs., Pre 168, N Ammoudia; 265.568, The 419, S Igoumenitsa; 265.940, Pre 167, N Ammoudia; 266.198, Pre 178, NW Anthousa; 266.588, Pre 191, NW Loutsa; 266.746, Pre 196, SO Vrachos; 266.994, Pre 206, SO Skepasti; 267.241, Pre 216, SW Zalongo; 267.666, Pre 232, Kassopi; 268.093, Eto 949, WSW Vonitsa; 268.359, Pre 258, S Vrysoula; 269.006, Pre 281, Assos; 269.566, Eto 902, O Komboti; 269.676, Eto 906, W Floriada; 270.066, Art 265, Fotino; 270.153, Art 268, O Fotino; 270.225, Eto 922, S Menidi; 272.101, Lef 125, S Lygia; 272.406, Lef 134, SO Exanthia; 272.581, Lef 142, N Hortata; 273.209, Art 214, NO Arta; 273.345, Art 219, NO Arta

Trifolium striatum

274.052, Art 247, SW Vourgareli; 274.053, Art 247, SW Vourgareli

Trifolium subterraneum

266.221, Pre 178, NW Anthousa; 267.769, Pre 237, W Louros; 268.351, Pre 257, S Vrysoula; 269.731, Eto 908, W Floriada; 269.989, Art 261, N Komboti; 273.214, Art 214, NO Arta; 273.270, Art 218, SW Ano Kalandini; 273.614, Art 229, N Anemorrachi

Trifolium suffocatum

265.675, The 420, Plataria; 266.323, Pre 183, ONO Ammoudia; 268.699, Pre 271, S Thesprotiko

Trifolium tenuifolium

268.062, Eto 947, SSO Preveza

Trifolium tomentosum

obs., Pre 275, N Thesprotiko; obs., Pre 259, Vrysoula; obs., Eto 948, SSO Preveza; obs., Pre 191, NW Loutsa; 265.582, The 419, S Igoumenitsa; 266.191, Pre 178, NW Anthousa; 266.321, Pre 183, ONO Ammoudia; 266.660, Pre 193, W Loutsa; 267.368, Pre 220, N Preveza; 267.930, Pre 242, N Mytikas; 268.573, Pre 265, S Thesprotiko; 268.702, Pre 271, S Thesprotiko; 269.835, Eto 911, NW Patriopoulo; 270.016, Art 262, W Fotino; 273.017, Lef 154, SO Nikolis; 274.079, Art 247, SW Vourgareli

Trifolium xanthinum

obs., Pre 281, Assos; 265.607, The 419, S Igoumenitsa; 266.909, Pre 204, SO Skepasti; 266.987, Pre 206, SO Skepasti; 268.953, Pre 280, S Assos; 269.017, Pre 281, Assos; 269.415, Eto 898, N Menidi; 270.005, Art 262, W Fotino; 270.104, Art 267, O Fotino; 270.407, Eto 930, O Loutro; 270.590, Art 196, NW Diasello; 271.279, Lef 099, W Lefkas; 271.763, Lef 114, S Lefkas; 272.271, Lef 129, NNW Nidri; 272.442, Lef 135, W Karya; 272.733, Lef 146, NO Komilio; 272.862, Lef 150, S Hortata; 274.584, Kar 275, S Mouzaki; 274.727, Kar 279, SW Mouzaki; 274.890, Kar 286, N Platania; 275.204, Kar 297, NO Argitheia

Trigonella corniculata subsp. corniculata

obs., Pre 237, W Louros; obs., Pre 223, Nikopolis; obs., Pre 191, NW Loutsa; obs., Pre 179, NW Anthousa; 265.570, The 419, S Igoumenitsa; 265.740, The 423, Syvota; 265.837, Pre 162, Ammoudia; 265.941, Pre 167, N Ammoudia; 266.050, Pre 174, O Parga; 266.460, Pre 188, NO Kanallaki; 266.648, Pre 192, SO Loutsa; 266.926, Pre 204, SO Skepasti; 267.019, Pre 207, N Myrsini; 267.139, Pre 211, NW Preveza; 267.281, Pre 217, N Nea Sinopi; 267.386, Pre 220, N Preveza; 267.602, Pre 231, SW Kassopi; 267.991, Eto 945, S Preveza; 268.223, Pre 252, NNW Louros; 268.438, Pre 260, O Louros; 268.731, Pre 271, S Thesprotiko; 269.168, Pre 286, W arta; 269.230, Art 189, N Koronisia; 270.471, Art 194, Petas; 270.655, Art 200, NW Klidi; 271.183, Eto 938, SO Drymos; 271.193, Eto 939, NW Drymos; 271.275, Lef 099, W Lefkas; 271.355, Lef 101, SW Tsoukalades; 271.462, Lef 107, S Ag. Nikitas; 271.496, Lef 108, Lefkas; 271.619, Eto 940, Lefkas; 271.758, Lef 114, S Lefkas; 271.890, Lef 118, Lazarata; 272.198, Lef 127, W Nidri; 272.258, Lef 129, NNW Nidri; 272.379, Lef 134, SO Exanthia; 272.608, Lef 144, S Hortata; 273.080, Lef 156, SO Ag. Petro; 274.492, Tri 448, Pyli; 274.588, Kar 275, S Mouzaki; 275.220, Kar 298, NO Argitheia; 275.349, Ioa 1053, W Votonosi

Tripleurospermum

267.313, Pre 218, O Nea Sinopi; 275.214, Kar 297, NO Argitheia

Tripodion tetraphyllum

265.569, The 419, S Igoumenitsa; 265.893, Pre 166, N Ammoudia; 266.109, Pre 175, Parga; 266.310, Pre 183, ONO Ammoudia; 266.537, Pre 190, NO Kanallaki; 266.590, Pre 191, NW Loutsa; 266.691, Pre 194, SO Loutsa; 267.213, Pre 214, SO Kastrosikia; 268.538, Pre 263, S Thesprotiko; 269.573, Eto 902, O Komboti; 269.987, Art 261, N Komboti; 270.500, Art 194, Petas; 272.149, Lef 126, W Perigiali

Trisetum aureum

265.595, The 419, S Igoumenitsa; 265.615, The 419, S Igoumenitsa; 265.739, The 423, Syvota; 267.306, Pre 218, O Nea Sinopi; 267.387, Pre 220, N Preveza; 267.497, Pre 223, Nikopolis; 267.915, Pre 242, N Mytikas; 268.068, Eto 948, SSO Preveza; 268.171, Pre 250, NNW Louros; 268.286, Pre 254, SSO Vrysoula; 268.421, Pre 260, O Louros; 268.551, Pre 263, S Thesprotiko; 268.696, Pre 271, S Thesprotiko; 269.123, Pre 285, NW Arta; 269.322, Art 193, NW Koronisia; 269.383, Eto 896, Menidi; 271.308, Lef 100, W Lefkas; 271.449, Lef 107, S Ag. Nikitas; 271.775, Lef 114, S Lefkas; 272.366, Lef 134, SO Exanthia; 272.776, Lef 148, S Dragano

Triticum monococcum

268.516, Pre 262, S Thesprotiko

Tuberaria guttata

267.130, Pre 211, NW Preveza; 269.670, Eto 906, W Floriada; 269.952, Art 260, N Komboti

Turgenia latifolia

268.445, Pre 260, O Louros; 269.495, Eto 900, Komboti

Ulmus glabra

266.973, Pre 205, SO Skepasti; 268.419, Pre 260, O Louros; 269.758, Eto 909, Floriada; 274.750, Kar 279, SW Mouzaki

Ulmus minor subsp. minor

267.434, Pre 221, N Preveza; 269.122, Pre 285, NW Arta; 273.513, Art 227, N Anemorrachi

Umbilicus chloranthus

267.697, Pre 233, Kassopi

Umbilicus horizontalis

270.892, Art 210, Peranthi; 271.079, Eto 935, NO Amfilochia; 271.092, Eto 936, SO Sparto; 271.311, Lef 100, W Lefkas; 271.734, Lef 113, Tsoukalades; 272.268, Lef 129, NNW Nidri; 272.409, Lef 134, SO Exanthia; 272.745, Lef 146, NO Komilio

Umbilicus parviflorus

266.008, Pre 171, O Parga

Umbilicus rupestris

270.362, Eto 927, Loutro

Urospermum picroides

obs., Eto 909, Floriada; obs., Eto 904, W Floriada; obs., Pre 281, Assos; obs., Pre 275, N Thesprotiko; obs., Pre 267, SO Stefani; obs., Pre 259, Vrysoula; obs., Pre 258, S Vrysoula; obs., Pre 256, Vrysoula; obs., Pre 254, SSO Vrysoula; obs., Eto 949, WSW

Vonitsa; obs., Eto 947, SSO Preveza; obs., Eto 945, S Preveza; obs., Pre 243, SW Preveza; obs., Pre 241, W Louros; obs., Pre 237, W Louros; obs., Pre 231, SW Kassopi; obs., Pre 224, NO Nikopolis; obs., Pre 223, Nikopolis; obs., Pre 191, NW Loutsas; obs., Pre 185, NO Loutsas; obs., Pre 183, ONO Ammoudia; obs., Pre 179, NW Anthousa; obs., Pre 174, O Parga; obs., Pre 169, O Parga; obs., Pre 167, N Ammoudia; obs., Pre 163, Ammoudia; obs., The 423, Syvota; 265.558, The 419, S Igoumenitsa; 266.096, Pre 175, Parga; 266.619, Pre 191, NW Loutsas; 267.074, Pre 210, NW Preveza; 267.388, Pre 220, N Preveza; 268.030, Eto 946, S Preveza; 268.128, Pre 250, NNW Louros; 268.423, Pre 260, O Louros; 268.761, Pre 272, S Thesprotiko; 268.872, Pre 277, Platania; 269.252, Art 189, N Koronisia; 269.352, Eto 896, Menidi; 269.815, Eto 911, NW Patriopoulo; 269.931, Art 260, N Komboti; 270.184, Eto 922, S Menidi; 270.411, Eto 930, O Loutro; 270.504, Art 194, Petas; 270.830, Art 207, NW Alykes; 270.869, Art 209, Kommemo; 270.908, Art 210, Peranthi; 271.039, Eto 933, NO Amfilochia; 271.266, Lef 099, W Lefkas; 271.440, Lef 106, SSW Ag. Nikitas; 271.672, Eto 941, SW Peratia; 271.768, Lef 114, S Lefkas; 272.083, Lef 124, S Lefkas; 272.410, Lef 134, SO Exanthia; 272.642, Lef 144, S Hortata; 272.914, Lef 151, S Hortata; 273.149, Art 213, NO Arta; 273.953, Art 243, SW Vourgareli; 274.267, Art 254, SW Tetrakomo; 274.365, Art 258, N Ano Kalandini; 274.466, Tri 447, Pyli; 274.544, Tri 449, O Pyli

Urtica dioica

266.012, Pre 171, O Parga; 266.246, Pre 180, Anthousa; 266.353, Pre 184, OSO Ammoudia; 268.641, Pre 269, S Petra; 269.248, Art 189, N Koronisia; 269.705, Eto 907, W Floriada; 274.912, Kar 287, Platanina; 275.036, Kar 290, SW Platanina

Valantia aprica

273.911, Art 242, SW Vourgareli; 274.316, Art 256, SW Tetrakomo

Valantia hispida

271.415, Lef 104, Paralia Kathisma; 273.104, Lef 158, Vasiliki

Valantia muralis

265.704, The 422, Plataria; 265.894, Pre 166, N Ammoudia; 266.188, Pre 178, NW Anthousa; 266.296, Pre 182, W Agia; 266.319, Pre 183, ONO Ammoudia; 266.928, Pre 204, SO Skepasti; 268.890, Pre 277, Platania; 271.517, Lef 109, Lefkas; 271.572, Lef 111, Lefkas; 271.634, Eto 940, Lefkas; 272.058, Lef 123, S Lefkas; 272.539, Lef 141, NO Hortata; 272.755, Lef 147, Komilio; 272.811, Lef 149, S Athani

Valeriana italica

272.009, Lef 121, W Pigadisani; 272.478, Lef 138, W Enklouvi

Valerianella coronata

270.006, Art 262, W Fotino; 272.417, Lef 135, W Karya; 275.029, Kar 290, SW Platanina; 275.140, Kar 294, O Argitheia; 275.181, Kar 296, NO Argitheia

Valerianella discoidea

272.446, Lef 135, W Karya

Valerianella echinata

272.493, Lef 138, W Enklouvi

Valerianella eriocarpa

271.863, Lef 117, SSW Lefkas; 272.038, Lef 122, S Lefkas

Valerianella locusta

273.708, Art 233, SO Athamani; 273.836, Art 238, W Mesounda; 273.860, Art 239, W Mesounda

Valerianella microcarpa

266.308, Pre 183, ONO Ammoudia; 266.599, Pre 191, NW Loutsa; 268.342, Pre 257, S Vrysoula; 269.623, Eto 904, W Floriada; 269.964, Art 261, N Komboti; 270.217, Eto 922, S Menidi; 270.367, Eto 928, O Loutro; 270.585, Art 196, NW Diasello; 273.371, Art 220, NO Arta; 273.489, Art 226, W Kypseli; 274.094, Art 248, SW Vourgareli; 274.305, Art 255, SW Tetrakomo; 275.319, Tri 454, O Trigonas; 275.343, loa 1052, WSW Metsovo

Valerianella muricata

266.514, Pre 189, NO Kanallaki; 268.829, Pre 276, N Thesprotiko; 269.173, Pre 286, W arta; 269.550, Eto 901, SO Komboti; 269.578, Eto 902, O Komboti; 270.335, Eto 926, O Anixiatiko; 270.800, Art 207, NW Alykes; 271.455, Lef 107, S Ag. Nikitas; 271.862, Lef 117, SSW Lefkas; 271.924, Lef 118, Lazarata; 272.121, Lef 125, S Lygia; 272.185, Lef 127, W Nidri; 273.188, Art 214, NO Arta

Valerianella turgida

268.910, Pre 278, SO Nikolitsa; 272.001, Lef 121, W Pigadisani; 272.444, Lef 135, W Karya

Verbascum blattaria

265.786, Pre 162, Ammoudia; 267.007, Pre 207, N Myrsini; 267.501, Pre 224, NO Nikopolis; 267.751, Pre 235, WSW Iouros; 268.135, Pre 250, NNW Louros; 272.992, Lef 153, S Manasi; 273.354, Art 220, NO Arta; 274.122, Art 250, SW Vourgareli; 274.684, Kar 278, SW Mouzaki

Verbascum densiflorum

271.871, Lef 117, SSW Lefkas

Verbascum graecum

268.134, Pre 250, NNW Louros

Verbascum macrurum

272.585, Lef 143, Hortata

Verbascum phlomoides

266.159, Pre 177, Anthousa; 269.477, Eto 899, Komboti; 269.637, Eto 904, W Floriada; 269.961, Art 261, N Komboti; 270.455, Art 194, Petas; 274.047, Art 246, SW Vourgareli; 274.555, Kar 274, N Mouzaki; 274.619, Kar 276, SW Mouzaki; 274.784, Kar 280, SW Mouzaki

Verbena officinalis

272.177, Lef 126, W Perigiali; 274.701, Kar 278, SW Mouzaki

Veronica agrestis

266.905, Pre 204, SO Skepasti

Veronica anagallis-aquatica

obs., Art 189, N Koronisia; 265.689, The 421, Platania; 265.906, Pre 166, N Ammoudia; 266.140, Pre 176, NW Parga; 267.466, Pre 222, Nikopolis; 267.555, Pre 227, NO Preveza; 268.193, Pre 251, NNW Louros; 268.301, Pre 255, SSO Vrysoula; 268.347, Pre 257, S Vrysoula; 269.552, Eto 901, SO Komboti; 270.272, Eto 924, Anixiatiko; 273.450, Art 225, O Kypseli; 274.919, Kar 287, Platanina; 275.355, Ioa 1053, W Votonosi

Veronica anagalloides

270.732, Art 204, SO Arta

Veronica arvensis

obs., Pre 184, OSO Ammoudia; 265.676, The 420, Platania; 265.875, Pre 165, N Ammoudia; 266.021, Pre 171, O Parga; 266.106, Pre 175, Parga; 266.358, Pre 184, OSO Ammoudia; 266.477, Pre 189, NO Kanallaki; 266.791, Pre 198, N Riza; 267.166, Pre 212, SO Kastrosikia; 267.521, Pre 224, NO Nikopolis; 267.837, Pre 240, SW Louros; 267.881, Pre 242, N Mytikas; 268.224, Pre 252, NNW Louros; 268.512, Pre 262, S Thesprotiko; 268.640, Pre 268, Petra; 268.705, Pre 271, S Thesprotiko; 268.861, Pre 277, Platania; 269.250, Art 189, N Koronisia; 269.267, Art 190, N Koronisia; 269.493, Eto 900, Komboti; 269.782, Eto 909, Floriada; 269.878, Eto 912, NW Patriopoulo; 269.992, Art 261, N Komboti; 270.268, Eto 924, Anixiatiko; 270.520, Art 194, Petas; 270.730, Art 204, SO Arta; 270.734, Art 204, SO Arta; 271.711, Eto 944, Plagia; 271.943, Lef 118, Lazarata; 272.170, Lef 126, W Perigiali; 272.426, Lef 135, W Karya; 272.675, Lef 145, O Komilio; 272.774, Lef 148, S Dragano; 272.845, Lef 150, S Hortata; 273.283, Art 218, SW Ano Kalendini; 273.702, Art 233, SO Athamani; 274.345, Art 258, N Ano Kalandini; 274.686, Kar 278, SW Mouzaki; 275.116, Kar 293, O Argitheia

Veronica beccabunga

273.008, Lef 153, S Manasi; 275.023, Kar 290, SW Platania; 275.085, Kar 292, O Argitheia

Veronica bozakmanii

273.854, Art 238, W Mesounda

Veronica chamaedrys

268.998, Pre 281, Assos

Veronica cymbalaria

265.686, The 421, Plataria; 266.011, Pre 171, O Parga; 266.165, Pre 177, Anthousa; 266.213, Pre 178, NW Anthousa; 266.428, Pre 187, NW Kanallaki; 266.934, Pre 204, SO Skepasti; 267.421, Pre 221, N Preveza; 267.652, Pre 232, Kassopi; 268.785, Pre 273, Thesprotiko; 268.901, Pre 278, SO Nikolitsa; 269.297, Art 192, NW Koronisia; 272.775, Lef 148, S Dragano

Veronica glauca

265.976, Pre 169, O Parga; 266.255, Pre 180, Anthousa; 266.862, Pre 202, SO Kanallaki; 266.866, Pre 203, SO Kanallaki; 267.655, Pre 232, Kassopi; 268.362, Pre 258, S Vrysoula; 268.394, Pre 259, Vrysoula; 268.800, Pre 274, N Thesprotiko; 268.936, Pre 279, S Assos; 269.592, Eto 903, O Komboti; 269.681, Eto 906, W Floriada; 269.868, Eto 912, NW Patriopoulo; 270.096, Art 267, O Fotino; 270.149, Art 268, O Fotino; 270.645, Art 198, WNW Diasello; 270.661, Art 200, NW Klidi; 272.110, Lef 125, S Lygia; 272.742, Lef 146, NO Komilio; 273.211, Art 214, NO Arta; 275.414, Pre 279, S Assos

Veronica hederifolia

268.225, Pre 252, NNW Louros; 268.469, Pre 261, ONO Louros; 270.226, Eto 923, S Menidi

Veronica officinalis

273.895, Art 240, W Mesounda

Veronica persica

obs., Pre 256, Vrysoula; obs., Pre 255, SSO Vrysoula; obs., Pre 254, SSO Vrysoula; obs., Pre 187, NW Kanallaki; obs., Pre 167, N Ammoudia; 265.665, The 420, Plataria; 265.869, Pre 165, N Ammoudia; 266.236, Pre 179, NW Anthousa; 266.396, Pre 185, NO Loutsa; 266.668, Pre 193, W Loutsa; 266.910, Pre 204, SO Skepasti; 267.266, Pre 217, N Nea Sinopi; 267.418, Pre 221, N Preveza; 267.436, Pre 221, N Preveza; 267.637, Pre 231, SW Kassopi; 267.765, Pre 237, W Louros; 267.957, Pre 243, SW Preveza; 268.249, Pre 253, NNW Louros; 268.453, Pre 260, O Louros; 268.726, Pre 271, S Thesprotiko; 268.922, Pre 278, SO Nikolitsa; 269.231, Art 189, N Koronisia; 269.378, Eto 896, Menidi; 269.448, Eto 899, Komboti; 269.791, Eto 910, O Floriada; 270.068, Art 265, Fotino; 270.118, Art 267, O Fotino; 270.509, Art 194, Petas; 270.601, Art 196, NW Diasello; 270.708, Art 203, SO Arta; 270.775, Art 205, SO Arta; 270.848, Art 208, NW Alykes; 271.149, Eto 937, Loutraki; 271.667, Eto 941, SW Peratia; 271.713, Eto 944, Plagia; 271.849, Lef 117, SSW Lefkas; 272.017, Lef 122, S Lefkas; 273.108, Lef 158, Vasiliki; 273.284, Art 218, SW Ano Kalandini; 273.826, Art 238, W Mesounda; 273.947, Art 243, SW Vourgareli; 274.133, Art 250, SW Vourgareli; 274.350, Art 258, N Ano Kalandini; 274.688, Kar 278, SW Mouzaki

Veronica polita

265.682, The 421, Plataria; 266.015, Pre 171, O Parga; 271.963, Lef 119, SW Pigadisani; 272.518, Lef 139, NO Hortata

Veronica triloba

268.790, Pre 274, N Thesprotiko; 271.938, Lef 118, Lazarata; 272.503, Lef 139, NO Hortata; 272.779, Lef 148, S Dragano

Veronica vindobonensis

270.094, Art 267, O Fotino; 273.700, Art 233, SO Athamani; 273.796, Art 237, W Mesounda; 275.182, Kar 296, NO Argitheia; 275.415, Art 233, SO Athamani

Viburnum tinus

266.062, Pre 174, O Parga

Vicia angustifolia

265.653, The 420, Platania; 265.748, The 423, Syvota; 265.800, Pre 162, Ammoudia; 265.938, Pre 167, N Ammoudia; 265.992, Pre 170, O Parga; 266.102, Pre 175, Parga; 266.235, Pre 179, NW Anthousa; 266.240, Pre 179, NW Anthousa; 266.414, Pre 186, Kastri; 266.419, Pre 186, Kastri; 266.757, Pre 196, SO Vrachos; 266.798, Pre 198, N Riza; 267.667, Pre 232, Kassopi; 267.675, Pre 232, Kassopi; 267.828, Pre 240, SW Louros; 267.829, Pre 240, SW Louros; 268.018, Eto 946, S Preveza; 268.075, Eto 948, SSO Preveza; 268.332, Pre 256, Vrysoula; 268.374, Pre 258, S Vrysoula; 268.610, Pre 267, SO Stefani; 268.717, Pre 271, S Thesprotiko; 268.878, Pre 277, Platania; 269.022, Pre 281, Assos; 269.070, Pre 282, N Assos; 269.157, Pre 286, W Arta; 269.269, Art 190, N Koronisia; 269.402, Eto 898, N Menidi; 269.437, Eto 899, Komboti; 269.825, Eto 911, NW Patriopoulo; 270.050, Art 264, Fotino; 270.097, Art 267, O Fotino; 270.294, Eto 925, W Anixiatiko; 270.532, Art 195, NW Diasello; 270.581, Art 196, NW Diasello; 270.810, Art 207, NW Alykes; 270.839, Art 208, NW Alykes; 271.481, Lef 108, Lefkas; 271.715, Eto 944, Plagia; 272.037, Lef 122, S Lefkas; 272.166, Lef 126, W Perigiali; 272.339, Lef 133, SW Drymonas; 272.968, Lef 152, S Hortata; 273.132, Art 213, NO Arta; 273.220, Art 215, SW Ano Kalendini; 273.228, Art 215, SW Ano Kalendini; 273.300, Art 219, NO Arta; 273.488, Art 226, W Kypseli; 273.554, Art 228, N Anemorrachi; 273.725, Art 234, SO Athamani; 273.782, Art 237, W Mesounda; 273.958, Art 243, SW Vourgareli; 274.156, Art 251, SW Vourgareli; 274.210, Art 252, SW Tetrakomo; 274.369, Art 258, N Ano Kalandini; 274.445, Tri 447, Pyli; 274.746, Kar 279, SW Mouzaki; 274.874, Kar 286, N Platania; 274.971, Kar 288, SW Platania; 275.127, Kar 294, O Argitheia; 275.235, Kar 298, NO Argitheia; 275.368, Ioa 1054, WSW Votonosi

Vicia benghalensis

272.452, Lef 136, SW Karya

Vicia bithynica

266.737, Pre 196, SO Vrachos; 267.410, Pre 220, N Preveza; 267.544, Pre 226, N Preveza; 267.817, Pre 240, SW Louros; 268.987, Pre 281, Assos; 269.089, Pre 283, N Assos; 269.206, Art 188, SW Arta; 269.260, Art 190, N Koronisia; 269.567, Eto 902, O Komboti; 269.770, Eto 909, Floriada; 269.918, Art 260, N Komboti; 270.030, Art 263, W Fotino; 270.282, Eto 925, W Anixiatiko; 270.589, Art 196, NW Diasello; 270.636, Art 198, WNW Diasello; 272.162, Lef 126, W Perigiali; 273.138, Art 213, NO Arta; 273.253, Art 216, SW Ano Kalendini; 273.465, Art 225, O Kypseli; 273.528, Art 228, N Anemorrachi; 273.777, Art 237, W Mesounda; 273.905, Art 242, SW Vourgareli; 274.336, Art 257, NO Ano Kalandini; 274.387, Art 258, N Ano Kalandini; 275.379, Ioa 1055, NO Analipsi

Vicia cassubica

275.321, Tri 454, O Trigonas

Vicia cracca

273.667, Art 231, S Athamani

Vicia grandiflora

obs., Eto 909, Floriada; obs., Pre 169, O Parga; 265.572, The 419, S Igoumenitsa; 265.717, The 423, Syvota; 265.907, Pre 166, N Ammoudia; 266.206, Pre 178, NW Anthousa; 266.519, Pre 190, NO Kanallaki; 266.564, Pre 191, NW Loutsa; 266.855, Pre 202, SO Kanallaki; 266.977, Pre 205, SO Skepasti; 267.002, Pre 206, SO Skepasti; 267.435, Pre 221, N Preveza; 267.573, Pre 229, NO Preveza; 267.836, Pre 240, SW Louros; 268.028, Eto 946, S Preveza; 268.270, Pre 254, SSO Vrysoula; 268.338, Pre 257, S Vrysoula; 268.567, Pre 264, S Thesprotiko; 268.904, Pre 278, SO Nikolitsa; 268.986, Pre 281, Assos; 269.351, Eto 896, Menidi; 269.535, Eto 901, SO Komboti; 269.650, Eto 905, W Floriada; 269.850, Eto 912, NW Patriopoulo; 269.951, Art 260, N Komboti; 270.106, Art 267, O Fotino; 270.209, Eto 922, S Menidi; 270.414, Eto 930, O Loutro; 270.653, Art 199, NW Klidi; 271.163, Eto 938, SO Drymos; 272.134, Lef 125, S Lygia; 273.251, Art 216, SW Ano Kalendini; 273.440, Art 224, O Vourgareli; 273.556, Art 228, N Anemorrachi; 273.677, Art 231, S Athamani; 273.787, Art 237, W Mesounda; 273.961, Art 243, SW Vourgareli; 274.196, Art 252, SW Tetrakomo; 274.440, Art 259, N Ano Kalandini; 274.741, Kar 279, SW Mouzaki; 274.924, Kar 287, Platanina; 275.329, Tri 455, WNW Koridallou

Vicia hirsuta

266.466, Pre 188, NO Kanallaki; 266.764, Pre 197, N Riza; 266.997, Pre 206, SO Skepasti; 267.658, Pre 232, Kassopi; 269.064, Pre 282, N Assos; 269.090, Pre 283, N Assos; 269.702, Eto 907, W Floriada; 269.957, Art 260, N Komboti; 270.408, Eto 930, O Loutro; 270.648, Art 199, NW Klidi; 273.267, Art 218, SW Ano Kalendini; 273.406, Art 222, W Vourgareli; 273.649, Art 231, S Athamani; 273.778, Art 237, W Mesounda; 273.838, Art 238, W Mesounda; 273.995, Art 244, SW Vourgareli; 274.140, Art 251, SW Vourgareli; 274.192, Art 252, SW Tetrakomo; 274.414, Art 259, N Ano Kalandini

Vicia hybrida

266.151, Pre 176, NW Parga; 273.019, Lef 154, SO Nikolis

Vicia incisa

267.947, Pre 243, SW Preveza; 270.361, Eto 927, Loutro

Vicia laeta

269.739, Eto 908, W Floriada

Vicia lathyroides

270.642, Art 198, WNW Diasello; 273.573, Art 228, N Anemorrachi; 273.674, Art 231, S Athamani; 273.731, Art 234, SO Athamani; 273.816, Art 237, W Mesounda; 273.843, Art 238, W Mesounda; 274.190, Art 252, SW Tetrakomo; 274.975, Kar 288, SW Platanina; 275.236, Kar 298, NO Argitheia; 275.474, Art 234, SO Athamani

Vicia lutea

266.382, Pre 185, NO Loutsa; 267.315, Pre 218, O Nea Sinopi; 267.835, Pre 240, SW Louros; 267.980, Eto 945, S Preveza; 268.041, Eto 947, SSO Preveza; 269.727, Eto 908, W Floriada; 270.075, Art 265, Fotino; 270.227, Eto 923, S Menidi; 270.718, Art 204, SO Arta; 270.804, Art 207, NW Alykes; 270.865, Art 208, NW Alykes; 270.886, Art 209, Kommeno; 271.509, Lef 108, Lefkas; 271.621, Eto 940, Lefkas; 271.877, Lef 118, Lazarata; 272.085, Lef 124, S Lefkas; 273.588, Art 229, N Anemorrachi; 273.946, Art 243, SW Vourgareli; 274.358, Art 258, N Ano Kalandini; 274.719, Kar 279, SW Mouzaki

Vicia melanops

271.075, Eto 935, NO Amfilochia

Vicia pannonica subsp. striata

268.456, Pre 260, O Louros

Vicia parviflora

265.844, Pre 163, Ammoudia; 266.736, Pre 196, SO Vrachos; 267.738, Pre 235, WSW louros; 273.544, Art 228, N Anemorrachi; 274.621, Kar 277, SW Mouzaki; 275.382, loa 1055, NO Analipsi; 275.436, Pre 235, WSW louros

Vicia peregrina

274.040, Art 246, SW Vourgareli

Vicia pubescens

265.581, The 419, S Igoumenitsa; 265.749, The 423, Syvota; 266.046, Pre 174, O Parga; 266.090, Pre 175, Parga; 266.130, Pre 175, Parga; 268.095, Eto 949, WSW Vonitsa; 268.116, Eto 950, WSW Vonitsa; 268.280, Pre 254, SSO Vrysoula; 268.365, Pre 258, S Vrysoula; 269.520, Eto 900, Komboti; 269.583, Eto 903, O Komboti; 269.842, Eto 911, NW Patriopoulo; 269.953, Art 260, N Komboti; 270.115, Art 267, O Fotino; 270.240, Eto 923, S Menidi; 270.374, Eto 928, O Loutro; 270.409, Eto 930, O Loutro; 272.131, Lef 125, S Lygia; 273.481, Art 226, W Kypseli; 273.910, Art 242, SW Vourgareli; 273.934, Art 243, SW Vourgareli; 274.057, Art 247, SW Vourgareli; 274.135, Art 251, SW Vourgareli; 275.435, Eto 928, O Loutro

Vicia sativa

266.129, Pre 175, Parga; 267.050, Pre 208, O Myrsini; 267.264, Pre 217, N Nea Sinopi; 267.469, Pre 223, Nikopolis; 267.586, Pre 229, NO Preveza; 267.813, Pre 239, SW Louros; 268.049, Eto 947, SSO Preveza; 268.297, Pre 255, SSO Vrysoula; 268.569, Pre 264, S Thesprotiko; 268.655, Pre 269, S Petra; 269.408, Eto 898, N Menidi; 269.531, Eto 901, SO Komboti; 269.729, Eto 908, W Floriada; 270.082, Art 266, O Fotino; 270.710, Art 203, SO Arta; 271.697, Eto 943, N Plagia; 271.870, Lef 117, SSW Lefkas; 272.007, Lef 121, W Pigadisani; 272.517, Lef 139, NO Hortata; 273.943, Art 243, SW Vourgareli; 274.385, Art 258, N Ano Kalandini; 275.142, Kar 294, O Argithea

Vicia tenuifolia

273.417, Art 223, W Vourgareli; 275.216, Kar 298, NO Argithea

Vicia tetrasperma

266.182, Pre 178, NW Anthousa; 272.094, Lef 125, S Lygia; 272.966, Lef 152, S Hortata; 274.717, Kar 279, SW Mouzaki; 275.437, Kar 279, SW Mouzaki

Vicia villosa subsp. eriocarpa

266.270, Pre 181, W Agia; 266.278, Pre 181, W Agia; 267.258, Pre 217, N Nea Sinopi; 267.487, Pre 223, Nikopolis; 269.242, Art 189, N Koronisia; 271.076, Eto 935, NO Amfilochia; 274.607, Kar 276, SW Mouzaki; 274.779, Kar 280, SW Mouzaki

Vicia villosa subsp. microphylla

265.539, The 419, S Igoumenitsa; 265.576, The 419, S Igoumenitsa; 265.793, Pre 162, Ammoudia; 266.277, Pre 181, W Agia; 267.085, Pre 210, NW Preveza; 268.148, Pre 250, NNW Louros; 269.470, Eto 899, Komboti; 272.125, Lef 125, S Lygia; 272.387, Lef 134, SO Exanthia

Vicia villosa subsp. varia

265.708, The 422, Platania; 265.719, The 423, Syvota; 265.897, Pre 166, N Ammoudia; 265.935, Pre 167, N Ammoudia; 266.143, Pre 176, NW Parga; 266.359, Pre 184, OSO Ammoudia; 266.379, Pre 185, NO Loutsa; 266.534, Pre 190, NO Kanallaki; 266.550, Pre 190, NO Kanallaki; 266.563, Pre 191, NW Loutsa; 266.659, Pre 193, W Loutsa; 266.709, Pre 194, SO Loutsa; 266.740, Pre 196, SO Vrachos; 266.962, Pre 205, SO Skepasti; 267.217, Pre 214, SO Kastrosikia; 267.380, Pre 220, N Preveza; 267.620, Pre 231, SW Kassopi; 267.810, Pre 239, SW Louros; 267.904, Pre 242, N Mytikas; 267.961, Pre 243, SW Preveza; 268.001, Eto 945, S Preveza; 268.035, Eto 947, SSO Preveza; 268.386, Pre 259, Vrysoula; 268.493, Pre 261, ONO Louros; 268.619, Pre 267, SO Stefani; 268.760, Pre 272, S Thesprotiko; 268.839, Pre 277, Platania; 268.978, Pre 281, Assos; 269.142, Pre 285, NW Arta; 269.634, Eto 904, W Floriada; 269.908, Art 260, N Komboti; 270.122, Art 267, O Fotino; 270.216, Eto 922, S Menidi; 270.355, Eto 927, Loutro; 270.475, Art 194, Petas; 270.779, Art 205, SO Arta; 270.859, Art 208, NW Alykes; 271.194, Eto 939, NW Drymos; 271.350, Lef 101, SW Tsoukalades; 271.450, Lef 107, S Ag. Nikitas; 271.471, Lef 108, Lefkas; 271.687, Eto 942, SW Peratia; 271.776, Lef 114, S Lefkas; 271.882, Lef 118, Lazarata; 272.005, Lef 121, W Pigadisani; 272.287, Lef 130, SO Karya; 272.536, Lef 141, NO Hortata; 272.680, Lef 145, O Komilio; 272.885, Lef 150, S Hortata; 273.204, Art 214, NO Arta; 273.310, Art 219, NO Arta; 273.523, Art 228, N Anemorrachi; 273.644, Art 231, S Athamani; 273.873, Art 239, W Mesounda; 273.982, Art 244, SW Vourgareli; 274.007, Art 245, SW Vourgareli; 274.222, Art 252, SW Tetrakomo; 274.417, Art 259, N Ano Kalandini; 274.531, Tri 449, O Pyli; 274.953, Kar 288, SW Platania

Vicia villosa subsp. villosa

275.286, Tri 452, NW Orthovouni

Vinca major

266.071, Pre 174, O Parga; 266.342, Pre 184, OSO Ammoudia; 268.783, Pre 273, Thesprotiko; 268.967, Pre 280, S Assos; 270.049, Art 264, Fotino; 270.201, Eto 922, S Menidi; 270.681, Art 201, NW Klidi; 270.749, Art 204, SO Arta; 271.723, Eto 944, Plagia; 272.045, Lef 122, S Lefkas; 272.709, Lef 145, O Komilio; 274.130, Art 250, SW Vourgareli

Viola kitaibeliana

269.837, Eto 911, NW Patriopoulo; 270.641, Art 198, WNW Diasello; 273.699, Art 233, SO Athamani; 273.750, Art 235, SO Athamani

Viola tricolor

269.401, Eto 898, N Menidi

Vulpia bromoides

265.554, The 419, S Igoumenitsa; 265.741, The 423, Syvota; 265.779, The 424, Syvota; 265.841, Pre 163, Ammoudia; 265.922, Pre 167, N Ammoudia; 266.205, Pre 178, NW Anthousa; 266.218, Pre 178, NW Anthousa; 266.436, Pre 187, NW Kanallaki; 267.173, Pre 212, SO Kastrosikia; 267.316, Pre 218, O Nea Sinopi; 267.484, Pre 223, Nikopolis; 267.508, Pre 224, NO Nikopolis; 268.740, Pre 272, S Thesprotiko

Vulpia ciliata

265.921, Pre 166, N Ammoudia; 266.422, Pre 187, NW Kanallaki; 267.228, Pre 215, Archangelo; 268.471, Pre 261, ONO Louros; 268.941, Pre 279, S Assos; 269.124, Pre 285, NW Arta; 269.652, Eto 905, W Floriada; 271.818, Lef 115, S Lefkas; 271.945, Lef 118, Lazarata; 272.375, Lef 134, SO Exanthia; 272.654, Lef 144, S Hortata; 272.777, Lef 148, S Dragano; 272.823, Lef 149, S Athani; 273.208, Art 214, NO Arta; 273.359, Art 220, NO Arta; 273.448, Art 225, O Kypseli; 274.174, Art 251, SW Vourgareli

Vulpia fasciculata

267.569, Pre 228, NO Preveza; 268.017, Eto 946, S Preveza; 270.279, Eto 925, W Anixiatiko; 275.439, Eto 946, S Preveza

Vulpia muralis

265.997, Pre 170, O Parga; 266.298, Pre 182, W Agia; 266.332, Pre 183, ONO Ammoudia; 266.932, Pre 204, SO Skepasti; 267.025, Pre 207, N Myrsini; 267.762, Pre 237, W Louros; 267.849, Pre 241, W Louros; 268.324, Pre 256, Vrysoula; 268.543, Pre 263, S Thesprotiko; 269.049, Pre 282, N Assos; 269.539, Eto 901, SO Komboti; 269.944, Art 260, N Komboti; 270.432, Art 194, Petas; 270.483, Art 194, Petas; 272.251, Lef 128, WNW Nidri; 272.523, Lef 140, NO Hortata; 272.566, Lef 142, N Hortata; 272.837, Lef 150, S Hortata; 273.308, Art 219, NO Arta; 273.500, Art 227, N Anemorrachi; 273.596, Art 229, N Anemorrachi; 274.006, Art 245, SW Vourgareli; 274.164, Art 251, SW Vourgareli; 274.219, Art 252, SW Tetrakomo

Vulpia myuros

265.590, The 419, S Igoumenitsa; 265.659, The 420, Platania; 267.262, Pre 217, N Nea Sinopi; 267.511, Pre 224, NO Nikopolis; 267.647, Pre 231, SW Kassopi; 267.752, Pre 236, W Louros; 267.778, Pre 237, W Louros; 268.152, Pre 250, NNW Louros; 268.276, Pre 254, SSO Vrysoula; 268.328, Pre 256, Vrysoula; 268.532, Pre 263, S Thesprotiko; 268.748, Pre 272, S Thesprotiko; 268.764, Pre 272, S Thesprotiko; 268.845, Pre 277, Platania; 269.035, Pre 281, Assos; 269.730, Eto 908, W Floriada; 270.573, Art 195, NW Diasello; 273.610, Art 229, N Anemorrachi; 273.779, Art 237, W Mesounda; 274.943, Kar 287, Pllatania; 275.467, The 419, S Igoumenitsa

Xanthium spinosum

273.029, Lef 155, SO Nikolis

